

### Science Center Activities

Jun 13, 2025

Jeremy Rusin Craig Russell Northwest Fisheries Science Center









#### **Overview**

- NWFSC Science Center Director Update
- Update Assessments
- Surveys Update
- Online data availability (GEMM and Fishing Effort Report layers and maps)



# NWFSC Science Center Director Update Jeremy Rusin



#### **2025 West Coast Groundfish Bottom Trawl Survey**

#### Pass 1 - Underway

- Survey (US CAN to US Mex): May 18 Jul. 15
- Demobilization (Newport, OR): Jul. 22 23
- F/V Last Straw and F/V Excalibur

#### Pass 2 - Aug 24 - Oct 21

- Mobilization Aug. 18 23
- F/V Ms. Julie and F/V Noah's Ark




On the chartered F/V Excalibur departing Newport early June 3, 2025 for the start of leg 2 of the groundfish bottom trawl survey, following a weather delay. Photo: NOAA, John Harms.



#### 2025 So. CA Shelf Rockfish Hook & Line Survey - Planned

- Partnership among PSMFC, NWFSC, and Industry
- Annually since 2003 (pilot study), 20-year time series:
  - 2004 2019; 2021 2024
- Mobilization Sep 19-20 Oxnard CA
- •Underway Sep 21 through Oct 6, 2025
  - Leg 1 Sep 21 27
  - Port Call Sep 28 29, Long Beach CA
  - Leg 2 Sep 30 Oct 6
- •2025 Demobilization Oct 7, Long Beach CA
- •Conducted with **3** vessels (Mirage, Aggressor, Toronado)from the local sportfishing industry






### 2025 Integrated West Coast Pelagics Survey - Underway (NWC, SWC, DFO) - June 11 - Sept 14

A robust fisheries-independent survey that collects data that informs sustainable Pacific hake and coastal pelagic fisheries, collects ecosystem data, and maintains the survey schedule.

- NOAA ship Shimada and Canadian ship Franklin
- U.S.-Mexico to Dixon Entrance, AK
- Acoustics (5 freq), 24-hr trawling (midwater & surface) and environmental sampling/eDNA
- Will use new <u>Multifunction Trawl System (MFT)</u>



Technical Memorandum: <u>Shaughnessy, G. NOAA-TM-NMFS-SWFSC-722</u>. <u>Bridging science</u> <u>and industry: Next-generation multi-function trawl system for NOAA's fisheries research</u>



#### **Integrated West Coast Pelagics Survey Update**

Contact information, email sign up, and more:

<u>Integrated West Coast Pelagics Survey | NOAA Fisheries</u>

or scan the QR code





### **Groundfish Expanded Multi-Year Mortality**

https://connect.fisheries.noaa.gov/gemm\_csv/

Last updated from R: 2025-04-03 15:38:19 • Format: csv • API: v1

Total estimated discard, discard with discard mortality rates (DMRs) appli in A-SHOP, EM, PacFIN, RecFIN, and WCGOP data for the years 2002 to 2023 U.S. west coast fisheries. NOAA Fisheries, NWFSC Observer Progr

Download data: gemmdatcsv.csv

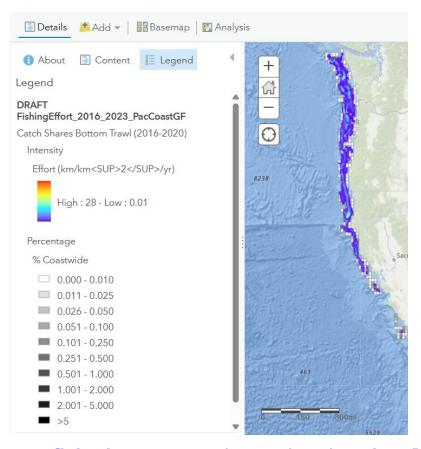
▶ Raw metadata

Learn more about this pin at:

https://doi.org/10.25923/mxc3-9934



#### Home → DRAFT FishingEffort\_2016\_2023\_PacCoastGF





## Questions?

Jeremy.Rusin@noaa.gov Craig.Russell@noaa.gov

