

BOEM Oregon Offshore Wind Energy Planning

May 24, 2022

Necy Sumait, Office of Strategic Resources Regional Supervisor Whitney Hauer, Ph.D., Renewable Energy Specialist

BOEM Pacific Regional Office

BOEM Pacific Regional Office Staff

- Rick Yarde, Office of Environment Regional Supervisor
- Necy Sumait, Office of Strategic Resources Regional Supervisor
- Frank Pendleton, GIS Analyst
- Whitney Hauer, Ph.D., Renewable Energy Specialist

BOEM Wind Energy Authorization Process



Oregon Call issued April 29, 2022

BOEM coordinates and consults with affected Tribal, State, and local governments and other federal agencies
 Multiple opportunities for public input

Call for Information and Nominations (Call)

- Call issued on April 29, 2022 with 60-day comment period
- Invites public comment on and assesses interest in possible commercial wind energy leasing
- Call Areas are of a sufficient size to allow for winnowing
- Considering 3 gigawatts for near-team commercial development for the first leasing activities offshore Oregon
 - Less than one-fourth of the Call Areas
- Call notice available at www.boem.gov/Oregon

Call Area	Approx. Offshore Wind Energy Capacity	Oregon Call Areas		
	Gigawatts	Acres	Square miles	Square kilometers
Coos Bay	10.6	872,854	1,364	3,532
Brookings	3.5	286,444	448	1,159
Total	14.1	1,159,298	1,811	4,692

Oregon Offshore Wind Energy Planning

BOEM Oregon Offshore Wind Planning Area Data Gathering, June 2020-January 2022



Proposed Call Areas

Task Force Meeting, February 2022

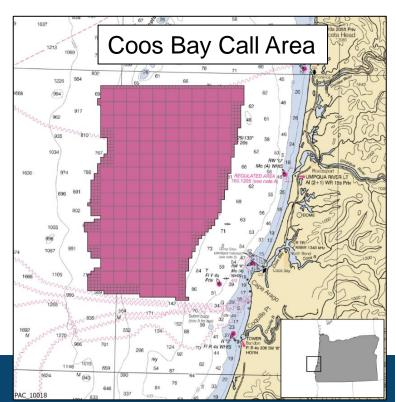


Call AreasFederal Notice, April 2022

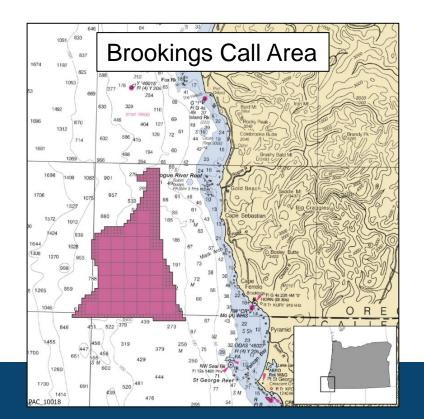


Call Area Details

- 13.8 Miles offshore to approx. 65 miles offshore
- Water depth ranges from 394 to 722 feet (120 to 220 meters) at the eastern boundary up to 4,265 feet (1,300 meters)
- Approx. 67 miles in length from north to south
- Approx. 41 miles in width from east to west



- 13.8 Miles offshore to approx. 46 miles offshore
- Water depth ranges from 410 to 1,115 feet (125 to 340 meters) at the eastern boundary up to 4,265 feet (1,300 meters)
- Approx. 46 miles in length from north to south
- Approx. 22 miles in width from east to west



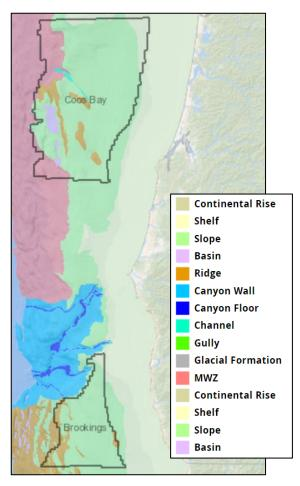


Parameters for the Development of Call Areas

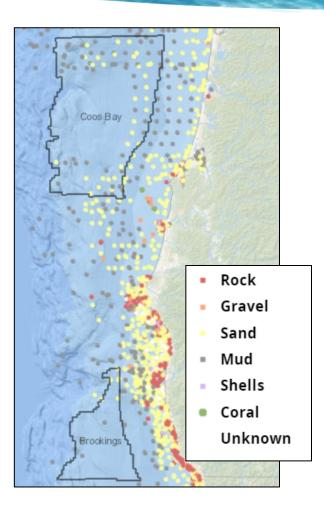
- Demand for renewable energy
- Suitability for offshore wind:
 - Wind resource and cost of energy
 - Depth and slope
 - Transmission availability
- Maritime navigation
- Existing submarine cables
- Commercial fishing

- Wildlife and habitat:
 - Marine mammals
 - Sea turtles
 - Marine birds
 - Marine habitat
- Submerged landforms
- Tribal considerations
- Department of Defense considerations

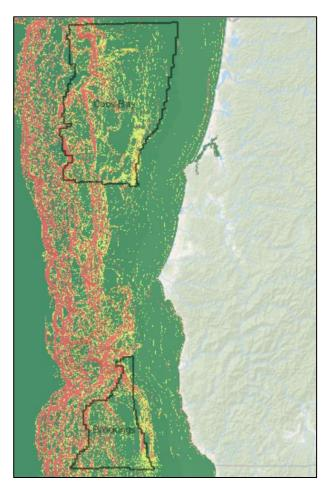
OROWindMap: Seafloor Conditions



Physiographic Habitat https://bit.ly/3lv3fQ5



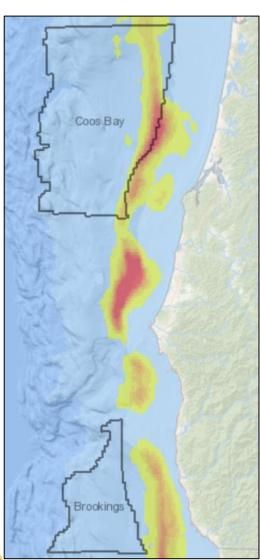
Surficial Sediment Classification https://bit.ly/3lrSdvd



Bathymetric Slope https://bit.ly/3sMGlro



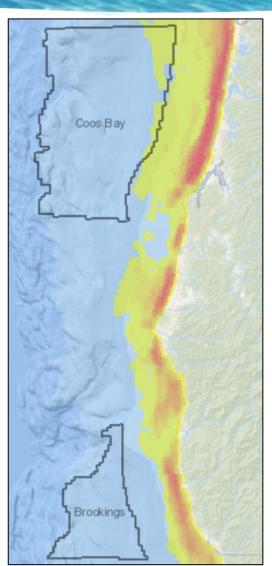
OROWindMap: Fishing (Included in Oregon Call)



Pink Shrimp Trawl

Fishing Effort 1995-2020 ODFW

https://bit.ly/3G6bSu3



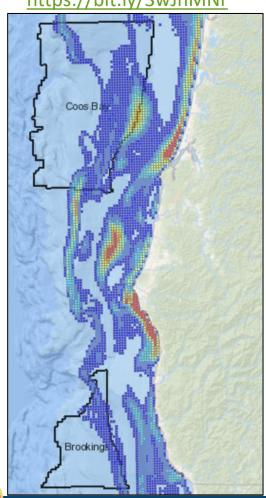
Dungeness Crab

Fishing Effort 2007-2020 ODFW

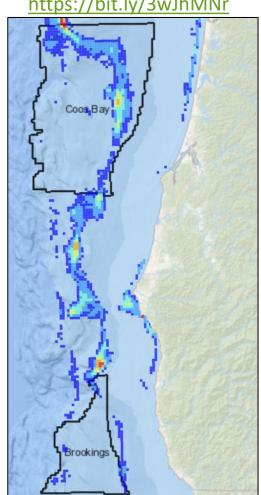
https://bit.ly/3G6bSu3

OROWindMap: Additional Fisheries

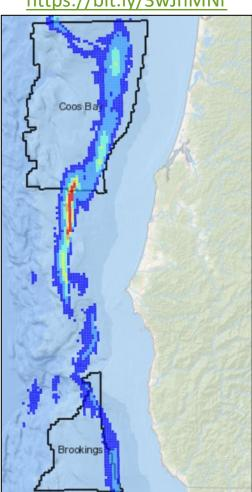
All Fisheries
VMS, 2010-2017
https://bit.ly/3wJhMNr



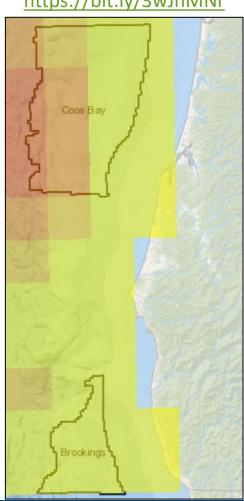
Groundfish VMS, 2010-2017 https://bit.ly/3wJhMNr



Whiting VMS, 2010-2017 https://bit.ly/3wJhMNr



Albacore Commercial ODFW, 1995-2021 https://bit.ly/3wJhMNr



OROWindMap Data Catalog

- Data records in OROWindMap https://offshorewind.westcoastoceans.org/orowindmap-data-catalog/
 - Biological Data Resources
 - Fish: https://offshorewind.westcoastoceans.org/orowindmap-data-catalog/marine-fish/
 - Human Use Data Resources: Fishing
 - BOEM VMS: https://offshorewind.westcoastoceans.org/orowindmap-data-catalog/fishing-boem-vessel-monitoring-system-vms-analysis/
 - Ecotrust: https://offshorewind.westcoastoceans.org/orowindmap-data-catalog/fishing-ecotrust-uses-and-values-project/
 - Marine Cadastre: https://offshorewind.westcoastoceans.org/orowindmap-data-catalog/fishing-marine-cadastre/
 - NMFS: https://offshorewind.westcoastoceans.org/orowindmap-data-catalog/fishing-northwest-fisheries-science-center-nwfsc-fram-database/
 - ODFW: https://offshorewind.westcoastoceans.org/orowindmap-data-catalog/fishing-oregon-department-of-fish-and-wildlife-odfw/



Requested Information from Interested or Affected Parties

- Feedback on the Call Areas is essential to help BOEM identify areas suitable for potential leasing
- Specific and detailed comments on features, activities, or concerns in or around the Call Areas
 - Socioeconomic, cultural, biological, environmental, geological, and geophysical information
 - Known archaeological and/or cultural resources
 - Historic properties
 - Other uses: vessel navigations, recreational and commercial fishing
 - Visual resources
 - Environmental justice
 - Offshore wind energy industry feedback
 - Coastal or onshore activities needed to support offshore wind development
 - Other relevant information

How to Comment

- Public comment period ends at 8:59 pm PT on Tuesday, June 28, 2022
- Supplement your comment narrative with a map (optional)
- Submit public comment:
- Federal eRulemaking Portal:

http://www.regulations.gov

Search docket number BOEM-2022-0009

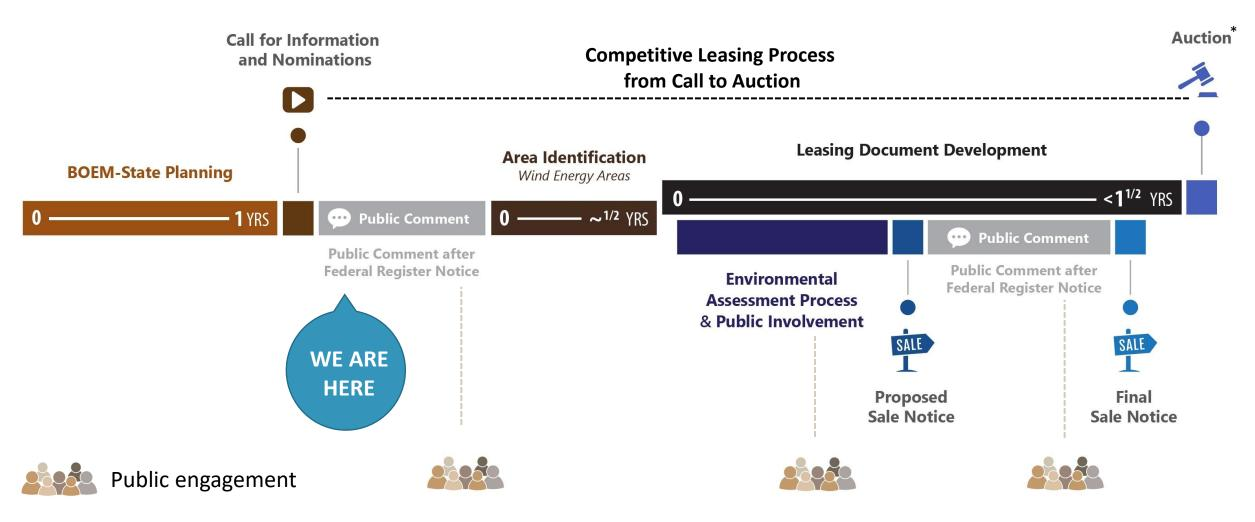
2. Mail:

Dr. Whitney Hauer Bureau of Ocean Energy Management Office of Strategic Resources 760 Paseo Camarillo, Suite 102 Camarillo, CA 93010



https://www.boem.gov/renewable-energy/
state-activities/orowindmappubliccomments

Oregon Planning Prior to a Lease Auction



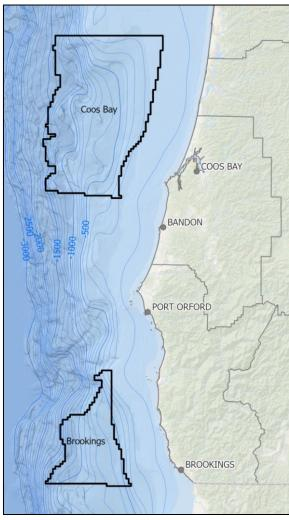
^{*}A lease provides the lessee the right to submit a Site Assessment Plan (SAP) and a Construction and Operations Plan (COP) for technical and environmental review and approval. A lease does not, by itself, authorize any activity within the leased area.

Contact Information

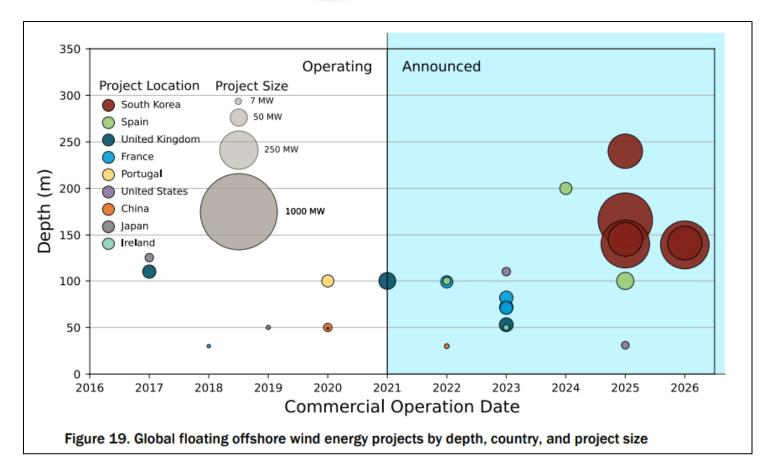
- Rick Yarde | Office of Environment Regional Supervisor richard.yarde@boem.gov | 805-384-6383
- Necy Sumait | Office of Strategic Resources Regional Supervisor necy.sumait@boem.gov | 805-384-6320
- Frank Pendleton | GIS Analyst
 <u>frank.pendleton@boem.gov</u> | 805-384-6313
- Whitney Hauer, Ph.D. | Renewable Energy Specialist whitney.hauer@boem.gov | 805-384-6263



Depth



Bathymetric Contours https://bit.ly/3lv3fQ5



U.S. DOE Offshore Wind Market Report: 2021 Edition https://www.energy.gov/sites/default/files/2021-08/
Offshore%20Wind%20Market%20Report%202021%20Edition Final.pdf