Office of National Marine Sanctuaries National Oceanic and Atmospheric Administration



Agenda Item C.1.a Supplemental NMS PPT 1 March 2020

National Marine Sanctuaries Coordination Report







William Douros Regional Director NOAA's Office of National Marine Sanctuaries West Coast Region

March 4, 2020

Keeping PFMC Informed of Activities/Programs in West Coast National Marine Sanctuaries





NMFS/ONMS/PFMC communication and coordination continuously improving

Fourth annual ONMS written report covers the following topics:

- Nominations
- Management plan review
- Ancillary management activities
- Climate change
- Habitat
- Research/monitoring

What are National Marine Sanctuaries?

Areas of the marine environment with special conservation, recreational, ecological, historical, cultural, archaeological, or esthetic qualities..." National Marine Sanctuaries Act (Sec. 301)

- Raising public awareness and understanding through education and outreach
- Improving management through research (e.g., historical, conservation science, social science)
- Helping coastal economies by promoting and protecting healthy resources
- Facilitating public use compatible with resource protection









Office of National Marine Sanctuaries National Oceanic and Atmospheric Administration





Status of Sanctuary Nominations To Date



In Inventory of Candidate Sites

 Chumash Heritage (CA) Lake Erie Quadrangle (PA) St. George Unangan Heritage 		Hudson Canyon (NY) Mariana Trench (CNMI)				
Designated		Declined by NOAA				
Mallows Bay - Potomac River (MD)		Eubalaena Oculina (FL) 1 st subm Aleutian Islands (AK)	nission			
Designations in Process	•	Chumash Heritage (CA) 1st subm	nission			
Lake Michigan (WI)	•	SoCal Offshore Banks (CA)				
_ake Ontario (NY)		Nominations Withdrawn				
Nominations Under Review	•	Eubalaena Oculina (FL) 2 nd sub	missior			
Shipwreck Coast (MI)	•	Baltimore Canyon (MD)				

One Active Sanctuary Nomination Offshore California





Area Proposed for Chumash Heritage National Marine Sanctuary:

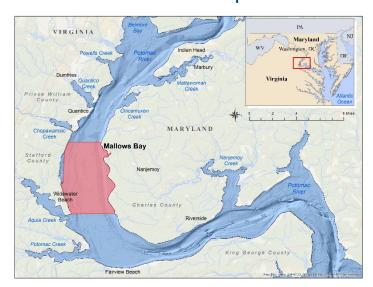
- Added to the inventory October 2015
- No plans presently to advance for designation

- Public process to update nomination in 2020
- Invite feedback from nominators
- Public workshops, likely May 2020
- Focus is on 11 nomination criteria and extent nomination is still relevant to those criteria


First Designation in ~ 20 years: Mallow's Bay – Potomac River (in MD)



Mallows Bay – Potomac River (Maryland) Purpose: conserve remains of ~ 118 known WW I-era shipwrecks



Sanctuary is co-managed by NOAA, Maryland, and Charles County



Condition Report Updates for OCNMS and CBNMS



- Condition reports precede management plans and are periodically updated and reviewed (5 – 10 year time line)
- Condition reports evaluate status and trends of sanctuary resources:
 - Update to past condition report
- Integrate with partner processes
- *Incorporate NOAA IEA indicators
- *Use of confidence scores
- OCNMS: kick-off May 2019 to select indicators; 3-day workshop with partners in Jan. 2020 to identify status in trends in OCNMS
- **CBNMS:** staff briefed CBNMS Advisory Council on process in Feb. 2020

Status:	Good	Good/Fair	Fair	Fair/Poor	Poor	Undet.	
Trends:	Conditions appear to be improving Conditions do not appear to be changing Conditions appear to be declining Undetermined trend Question not applicable						

Management Plan Reviews for MBNMS and CINMS



MBNMS Management Plan Review (MPR):

- **Programmatic Plans:** Education and Outreach; Research and Monitoring, etc.
- New Action Plans: Climate Change; Marine Debris; Coastal Erosion and Mgmt.
- Minimal regulatory changes:

 Allow for beneficial use of dredge material
 Allow for use of motorized personal watercraft at Mavericks and better designed zones
- Draft management plan and NEPA documents available Spring 2020 CINMS MPR:
- Published Notice of Intent: Fall 2019
- Extensive public process: has begun, SAC deliberating on issues





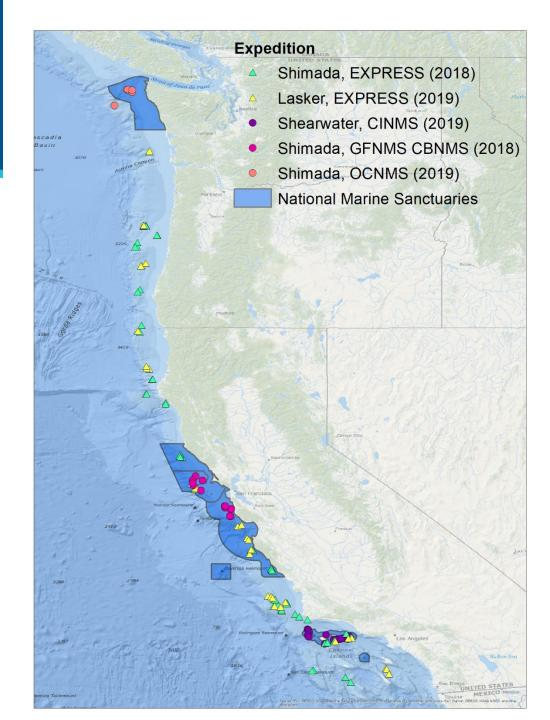
Sanctuaries Actively Conducting Benthic Habitat Research

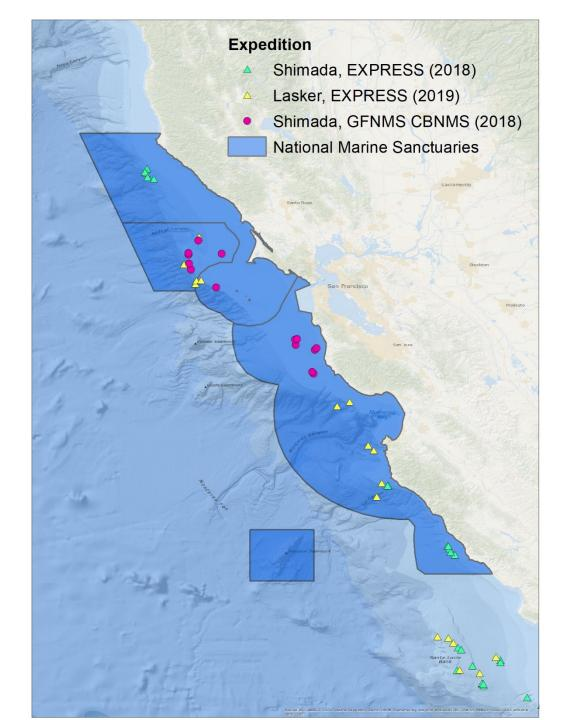
- ONMS and NOAA goals: to better understand and protect benthic habitat in sanctuary ecosystems:
 - seafloor mapping;
 - o visual surveys to further characterize habitat;
 - engage in management processes to protect sensitive habitat while also consider opening closed areas to fishing
- Seafloor mapping: integrating with EXPRESS (NOAA, BOEM, USGS, Ocean Exploration Trust (OET) etc.) to produce high resolution bathymetry of previously or newly mapped areas coast-wide
- WCDSCI: 2018 2020: DSC cruises in 2019 focused on collecting baseline information for mgmt. changes proposed by Amdt 28 (opening and closing of EFH areas), and other WCDSCI goals all CA sanctuaries





WC-Wide Coral Study Sites





Central/Northern CA Study Sites

MBNMS Returns to the Octopus Garden in Davidson Seamount Management Zone



- Octopus garden (*Muusoctopus robustus*): novel discovery in October 2018 in partnership with OET aboard the R/V *Nautilus*
- Return visits: March, August and October 2019
 - On southeastern rocky reef within DSMZ
 - Discovery of second octopus aggregation ~ 6 miles from first location
 - Confirmed brooding in warmer water: thermal mixing of warmer venting water through seeps: up to 10.4° C (ambient 1.6° C)
 - Area with coordinated protection using MSA and NMSA

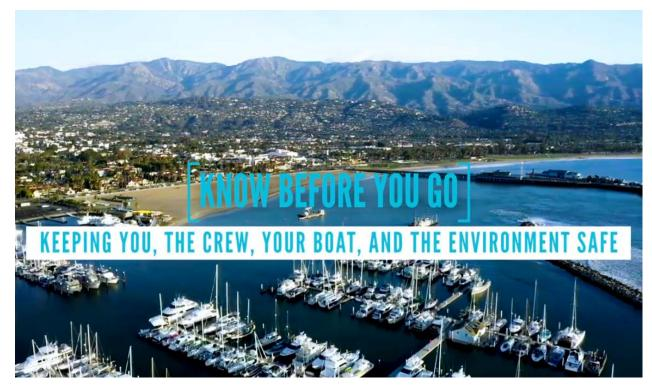




Safe-Boating Film: *KNOW BEFORE YOU GO* Promotes Safety and Healthy Oceans



- When boats sink or run aground the public and environment are at risk
- Safe-boating film produced with funding from BoatUS
- Please help with distribution of the film, available on BoatUS Foundation Youtube channel



Opportunities to Collaborate – ONMS & PFMC "Family" (Fishermen, Managers, Scientists)



Shared values and interests to sustain a healthy, resilient, and productive California Current ecosystem:

- Develop and use of NOAA IEA indicators and tools
- Climate change science, communications, and processes
- Review of offshore industrial development
- Response and recovery of endangered species
- Research, monitoring and conservation of deep sea habitats, particularly corals and seamount areas
- Education and outreach to boaters and fishermen









More information at:

https://channelislands.noaa.gov/ https://montereybay.noaa.gov/ https://farallones.noaa.gov/ https://cordellbank.noaa.gov/ https://olympiccoast.noaa.gov/ www.nominate.noaa.gov



NOAA's Office of National Marine Sanctuaries http://sanctuaries.noaa.gov