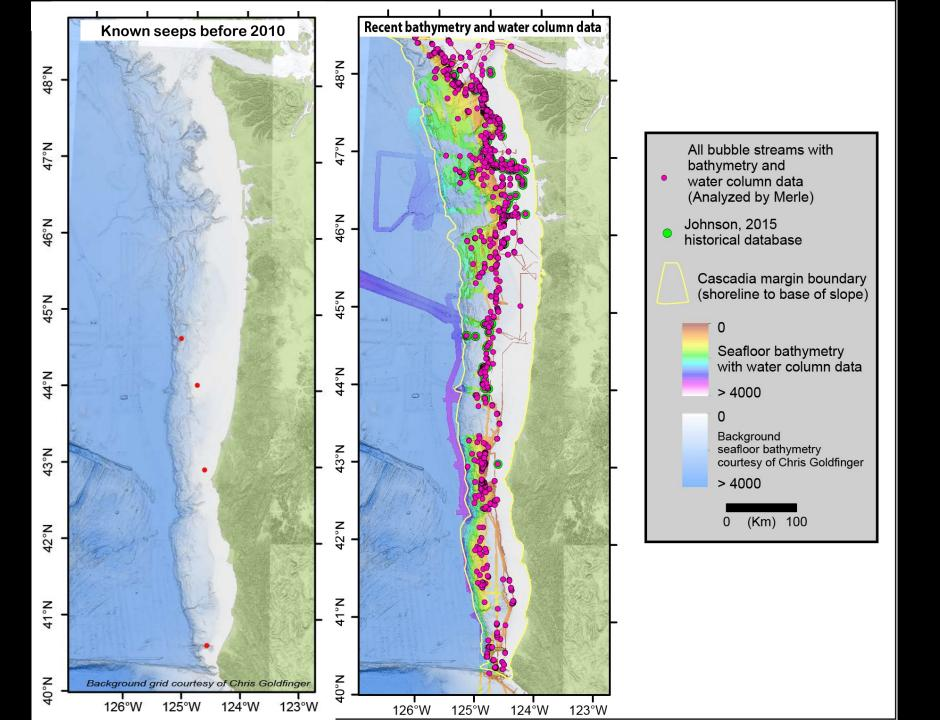
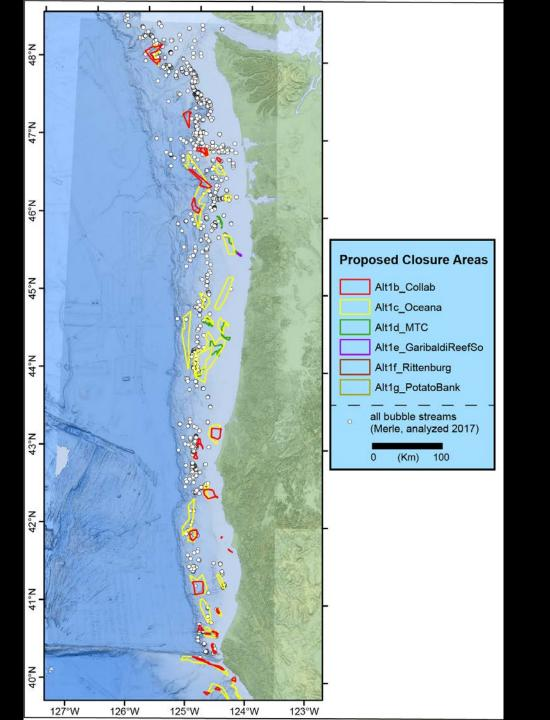
Agenda Item F.3.c Supplemental Public Presentation 4 (Seabrook) April 2018






Proposed Closure Areas Alt1b_Collab Alt1c_Oceana Alt1d_MTC Alt1e GaribaldiReefSo Alt1f_Rittenburg Alt1g PotatoBank all bubble streams (Merle, analyzed 2017) (Km) 100 127°W 125°W 124°W 123°W


Hydrate Ridge – Pythias Seep

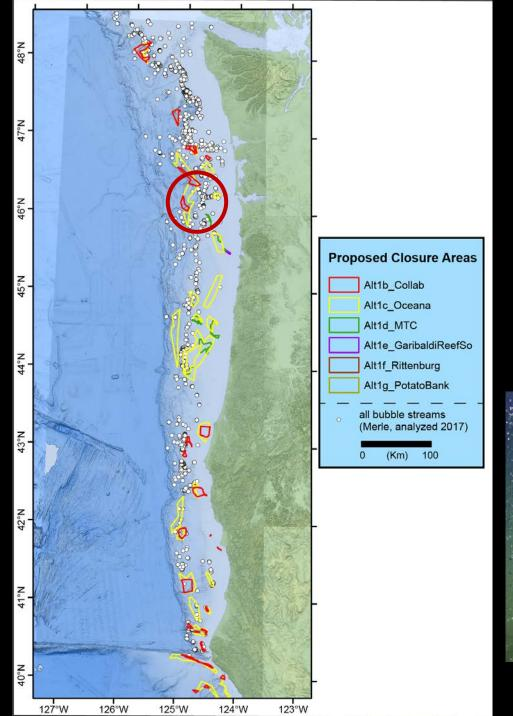







Photos provided by D. Kelley, J.Delaney, K. Bigham, and B Phillip, University of Washington.





Astoria Canyon



Photos provided by Ocean Exploration Trust