

## U.S. Coast Guard Districts 11 & 13

11th District (D11)
(California)

### Rear Admiral Todd Sokalzuk

- District Commander

#### **LCDR Jason Brand**

- LMR Program Manager

### Ms. Peg Murphy

- Fishing Vessel Safety Coordinator



13th District (D13)
(Washington & Oregon)

### Rear Admiral Mark Butt

- District Commander

### **LCDR Gregg Casad**

- LMR Program Manager

#### Mr. Dan Hardin

- Fishing Vessel Safety Coordinator

Pacific Fishery Management Council

March 2017





**U.S. COAST GUARD** 



## 2016 Fisheries Enforcement Report

- CG Involvement in Fisheries Management
- D13/D11 Resources
- > 2016 Fisheries Enforcement Activity Summary
- > Commercial & Recreational Fishing Vessel Safety







# OCEAN GUARDIAN Strategic Plan

### OCEAN GUARDIAN Framework

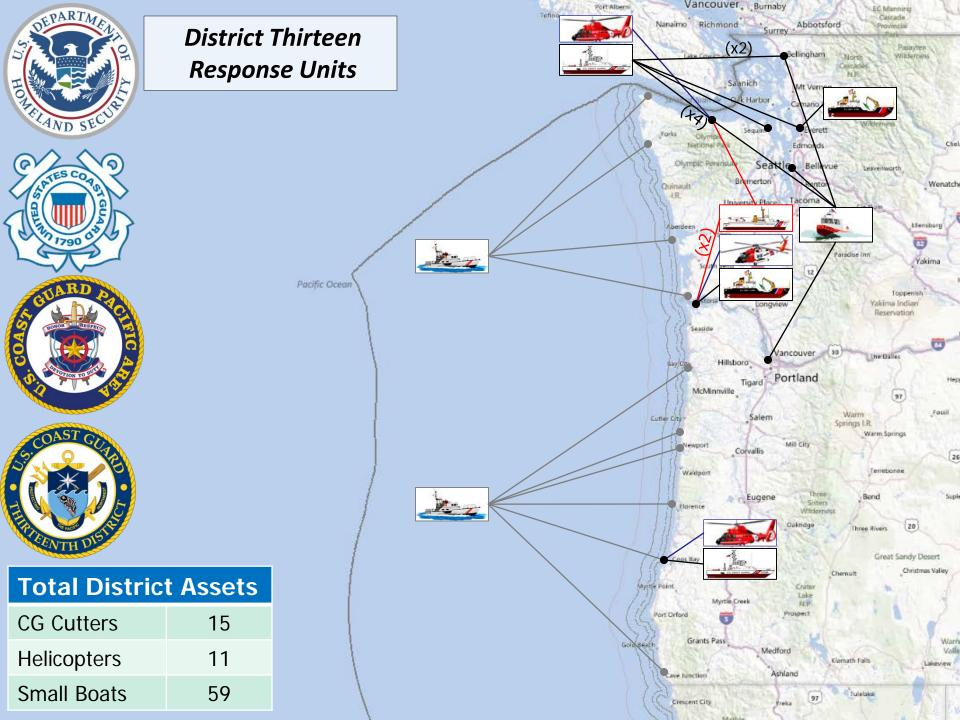
- 1) Sound Regulations
- 2) Effective Presence
- 3) Application of Technology
- 4) Productive Partnerships

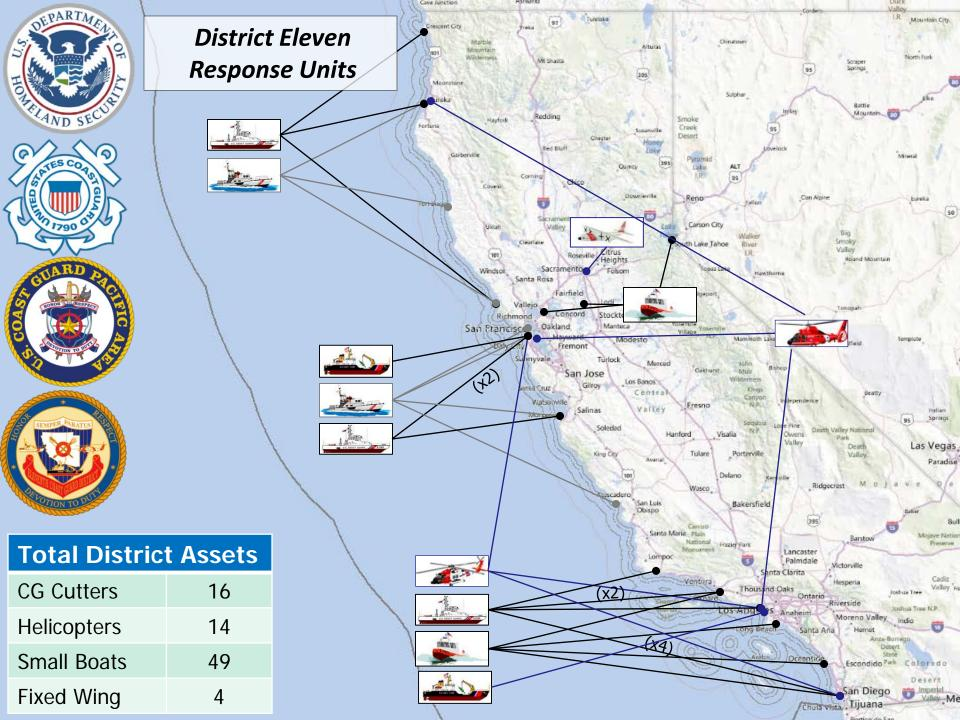
## **Coast Guard Objectives**

- 1) Prevent Encroachment of the U.S. EEZ
- 2) Ensure Compliance with Domestic Fisheries Regulations
- 3) Ensure Compliance with International Agreements

















































U.S. COAST GUARD



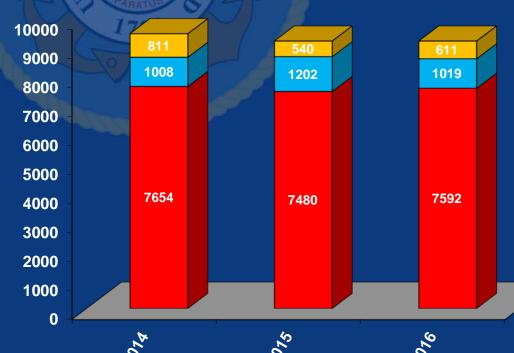
## **West Coast Efforts**



CARATUS &

Boardings: 1,032 Violations: 39

MPS Responses: 21



- Small Boat
- Air
- **■** Cutter





**U.S. COAST GUARD** 



# High Seas Drift Nets / IUU Enforcement







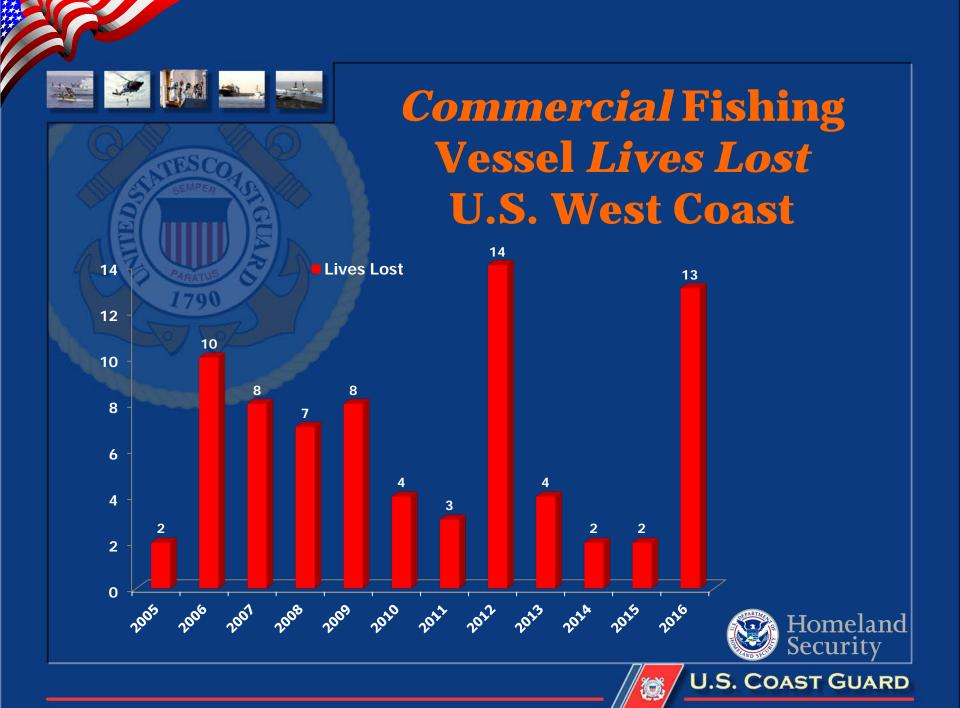


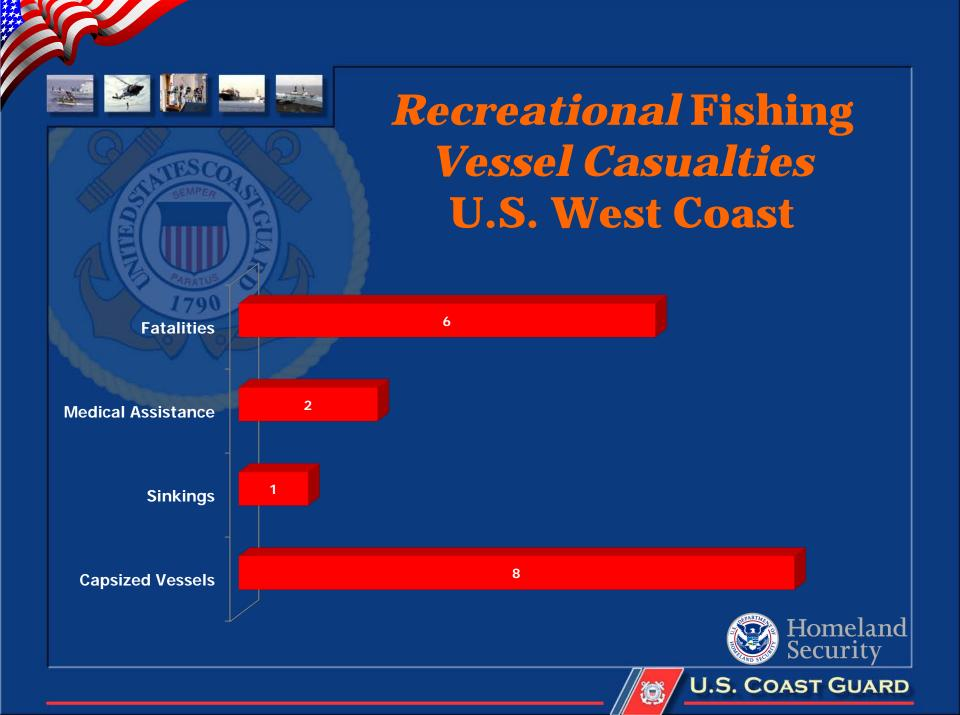














### 21' Recreational Vessel

**April 18th 2016** 

- 10:50 a.m. Sector Puget Sound receives broadcast - "I have an emergency" - in vicinity of Strawberry Rock - Makah Bay
- 10:52 to 10:53 a.m. 47' MLB launched and CG Helo diverted to refuel and respond.

<u>11:46 to 11:53 a.m.</u> – CG Helo and 47' MLB arrive on scene.

• <u>11:53 to 11:57 a.m.</u> – Three survivors recovered for transport to local EMS with mild hypothermia.









## **F/V MS NICANI**

- 12:58 a.m. (10 March) Master reports vessel disabled after rogue wave crashes through windshield and water intrusion damaged electronics; 4.5 NM SW of Lincoln City, OR
  - \* All bars from Columbia River to Coos Bay closed by Captain of the Port Order; impassable by CG \*
- 3:44 to 4:41 a.m. (10 March) Two 47' MLBs launch and proceed to scene; vessel taken into tow in 35' seas and 55 knot winds; CG Helo also overhead
- 2:50 a.m. (11 March) After a tow transfer, vessel safely moored in Yaquina Bay after being in tow for nearly 24 hours, until bar conditions improved; no significant injuries

\* *Disabled*\*
March 10th-11th 2016







