Agenda Item G.I.a Supplemental CDFW PowerPoint (Electronic Only) September 2015

#### Pacific Bluefin Tuna Aerial Survey Southern California Bight, July 2015







California Department of Fish and Wildlife California Wetfish Producers Association



Anna Holder CDFW Environmental Scientist Pacific Fishery Management Council September 2015

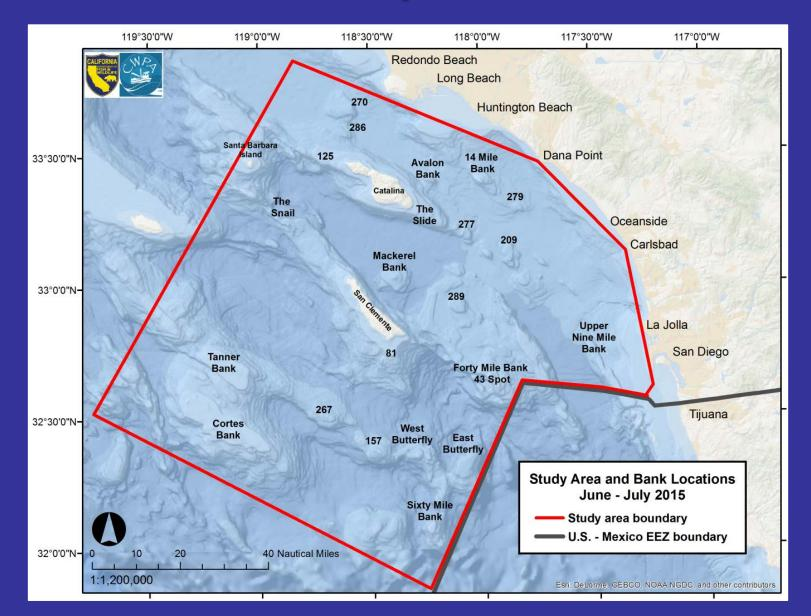


#### Survey Objective

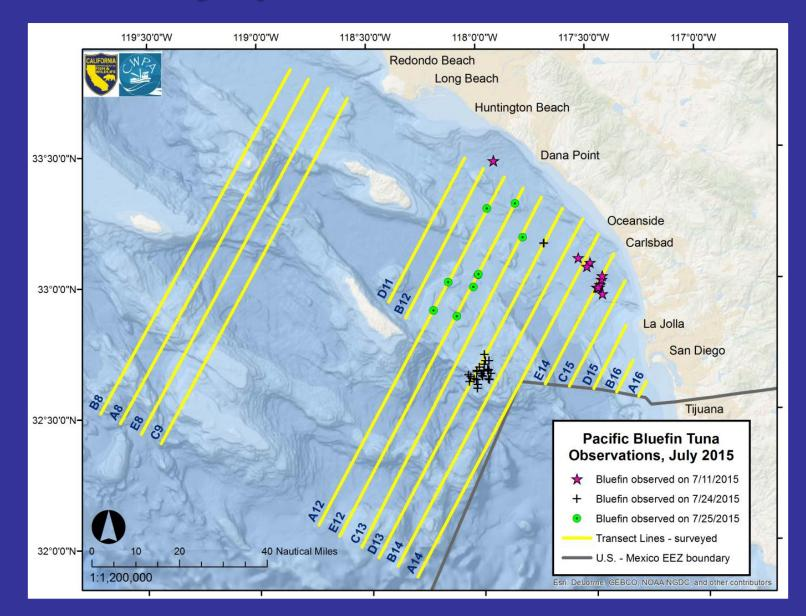
Collect data to document Pacific bluefin tuna abundance in the Southern California Bight that could be used to develop a potential index of abundance



## Survey Area



# July Observations



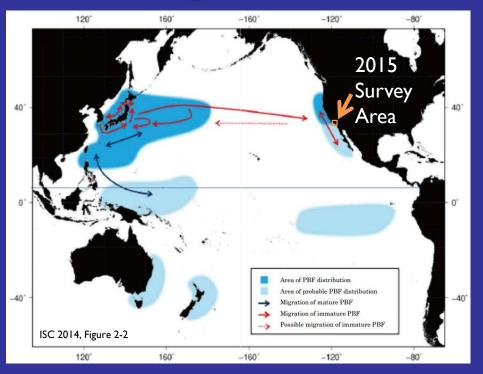
#### Summary

- Survey Conducted in Southern California Bight in July 2015
  - Systematic strip transects
  - 48 observations of 58 schools totaling 5,332 mt
- Biomass Observed

   Survey Total: 5,332 mt
   Daily Maximum: 3,132 mt

# **Application to Management**

- 2014 Pacific bluefin tuna stock assessment
  - Range: Western and Eastern Pacific Oceans
  - Biomass estimate:
     26,324 mt



- 2015 Pacific bluefin tuna CDFW/CWPA survey
  - Range: Southern California Bight
  - Biomass observed: 3,132 mt to 5,370 mt



# Acknowledgements



Gary Schales – Pilot Devin Reed – Observer Diane Pleschner-Steele – CWPA CDFW Staff: Kirk Lynn, Dianna Porzio, Alex Kesaris, Michelle Horeczko,Trung Nguyen









