Agenda Item G.3.a Supplemental CDFW PowerPoint (Electronic Only)
June 2015

Aerial Survey Observations of Northern Anchovy in the Southern California Bight





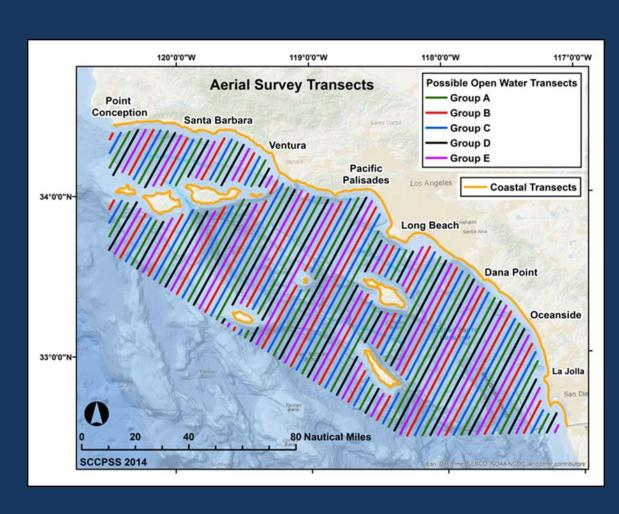
K. Lynn, D. Porzio, A. Kesaris, and A. Holder

California Department of Fish and Wildlife California Wetfish Producers Association



Background

- Began in Summer 2012 as sardine survey
- Added anchovy and mackerel in summer 2013
- Point Conception to U.S. Mexico border:
 - 1. Coastal areas
 - mainland
 - islands
 - 2. Open water areas
 - 16 transects
 - 5 transect groups



Aerial Transects

- Aerial transects flown based on weather and study design
- FMC camera system
 - Records time, location, altitude
- Altitude
 - Coastal areas 1,000 ft
 - Open Water 2,000 ft
 - All 1,500 ft (Sum 2014)
- Possible sightings investigated
 - Confirm school species, composition
 - Tonnage estimated
- Overhead passes to take photos
- Resume transect



Camera System

Boat Surveys

- Directed by plane observer
- Goals
 - Confirm aerial fish ID
 - Collect samples
- Environmental Conditions
 - SST
 - Temp at Depth
 - Clarity
 - Salinity
- SONAR
 - School density, depth
- Biological Samples
 - Size
 - Maturity



Boat Surveys

Summer 2012 (July 30 – Sept 27)

- Catalina Harbor, Eagle Rock, Goat Harbor
- Toyon Bay, Seal Beach break wall

Spring 2013 (April 22 – May 21)

- Long Point, Seal Beach break wall
- Rock Quarry, Shipyard

Summer 2013 (Aug 1 – Oct 18)

Eagle Rock

Spring 2014 (May 28 – June 11)

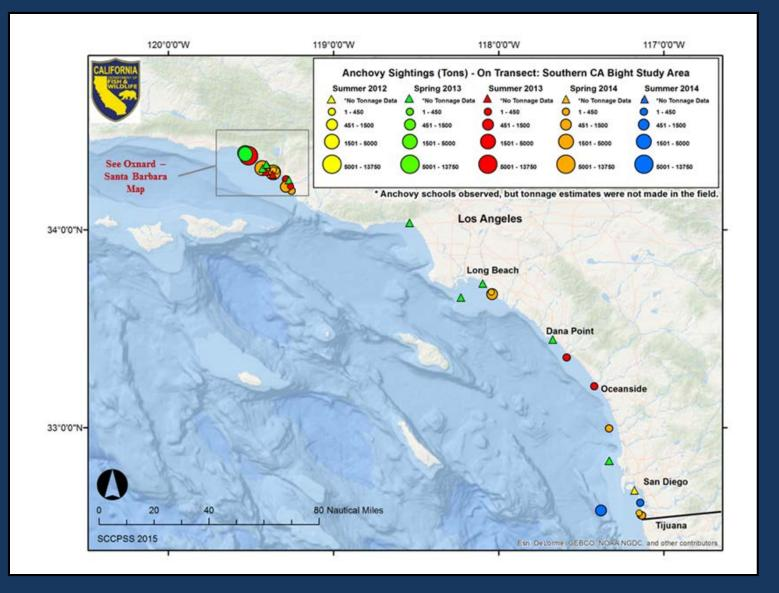
Huntington Beach pier

Summer 2014 (Aug 8 – Oct 2)

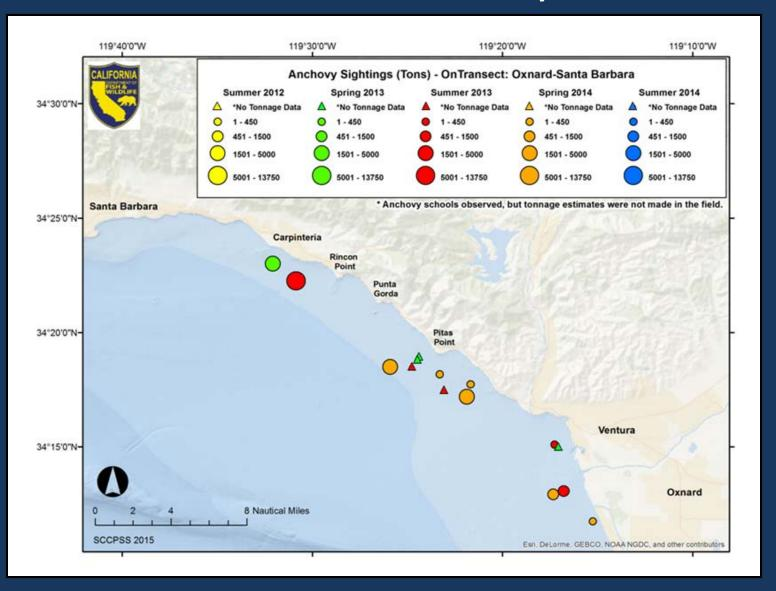
Long Point



Results - Anchovy



Results - Anchovy




Results - Anchovy

Season	Total Estimate (mt)	Num. Sightings (Total)	Num. Sightings w/Estimates	Avg mt/sighting	Species composition of sightings	
					Pure	Mixed
Summer 2012 (Jul-Aug)	0	1	0	N/A	1	-
Spring 2013 (Apr-May)	5,000	9	1	5,000	7	2
Summer 2013 (Aug-Oct)	14,532	7	5	2,906	4	3
Spring 2014 (May-Jun)	6,810	11	11	619	10	1
Summer 2014 (Aug)	980	2	2	490	2	-
TOTAL	27,322	30	20	911	24	6

Anchovy Photographs



Off Ventura - August 2013



Huntington Beach - May 2014

Next Steps

- Spring 2015 field season
 - Delayed due to repairs
 - Diverted to bluefin tuna offshore
- Previous anchovy assessments
 - NMFS-contracted spotter pilot logbook survey
- Methodology Review
 - Proposed review November 2013 PFMC
 - SWFSC review April 2014

Summary

- Survey began Summer 2012
- Collaboration between CDFW, CWPA
- Surveyed sardine, adding anchovy and mackerel in Summer 2013.
- Aerial field observations note species composition and generate tonnage estimates
- Confirmed sightings documented with photos
- Boat surveys sample fish observed from air to confirm ID and obtain biological information
- Northern anchovy in coastal mainland areas, with heavy concentrations off Santa Barbara-Ventura
- Survey data can be used to inform stock assessments and management of anchovy and other CPS

Thank You

Kirk.Lynn@wildlife.ca.gov (858) 546-7167





