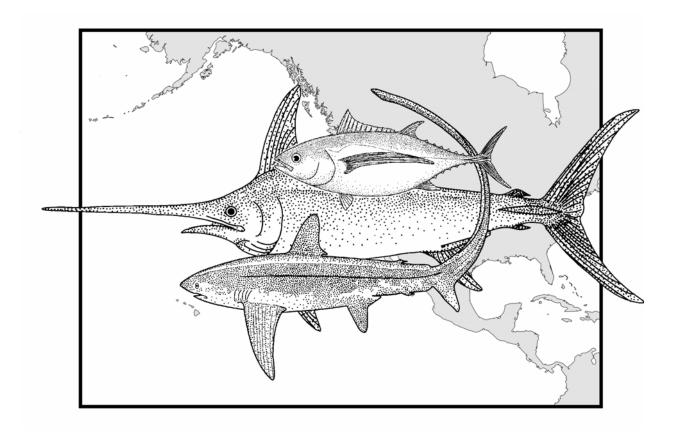
FISHERY MANAGEMENT PLAN FOR U.S. WEST COAST FISHERIES FOR HIGHLY MIGRATORY SPECIES



AS AMENDED BY AMENDMENT 1

Showing Proposed Reorganization of the FMP

PACIFIC FISHERY MANAGEMENT COUNCIL

7700 NE AMBASSADOR PLACE, SUITE 101 PORTLAND, OREGON 97220 <u>www.pcouncil.org</u>

DECEMBER 2006

Cover illustration by Roy Allen, Southwest Fisheries Science Center, National Marine Fisheries Service, La Jolla, California.



This document is published by the Pacific Fishery Management Council; current r National Oceanic and Atmospheric Administration award number NA05NMF441008.

Preface Guide to Proposed Reorganization of the FMP under Amendment 1

The Fishery Management Plan for U.S. West Coast Fisheries for Highly Migratory Species (HMS FMP) was originally published as a combined document with the Final Environmental Impact Statement (FEIS), required by the National Environmental Policy Act in August 2003. That document contains detailed descriptions of the biological and socioeconomic environment affected by implementation of the Plan and an analysis of alternatives for implementing different components of the Plan, along with discussion of critical issues, such as stock status, protected species interactions, bycatch, and the management regime in place prior to FMP implementation.

This amendment document excerpts elements specific to the FMP, as adopted and approved, from the combined FMP/FEIS. In the process the material has been reorganized into new chapters and headings. But aside from substantive changes added to address bigeye tuna overfishing (discussed in Agenda Item C.4.a, Attachment 1, September 2006), the original FMP text has only been edited to be consistent with this reorganization. Descriptive material in the original FMP/FEIS has been moved to a series of appendices. Cross references to chapters, sections, tables and figures have been renumbered to reflect the reorganization proposed in this amendment without referencing such changes in the text. The table below allows cross reference between the original FMP/FEIS and the proposed reorganization under this amendment.

In order to aid in understanding changes to the FMP text included in the amendment, new text is indicated by <u>underscore</u> and deleted text in otherwise included sections is indicated by <u>strikeout</u>. However, for simplicity, the descriptions of non-preferred alternatives (principally found in Chapter 8 of the original FMP/FEIS) have been omitted without reference to the omission. References to a preferred alternative (such as "Alternative 2" or "this alternative") have been replaced by "this FMP" where appropriate, also without reference to the change.

The original FMP/FEIS will remain a publicly available document. The information and analysis contained therein are a valuable resource to support future management actions and amendments to this FMP.

Current FMP Contents	Amendment 1
EXECUTIVE SUMMARY (required EIS section)	omitted
DEFINITIONS	Included
ACRONYMS	included
1.0 INTRODUCTION	1.1
1.1 Format and Content of the EIS/FMP	revised as 1.2
1.2 Application of Federal Authority	1.3
1.3 Complexity of HMS Management	1.4
1.4 History of the Fishery Management Plan	1.5
1.5 Purpose and Need for FMP (required EIS section)	1.1
1.6 Management Context	1.6
1.6.1 Inter-American Tropical Tuna Commission (IATTC)	1.6.1
1.6.2 U.SCanada Albacore Treaty	1.6.2
1.6.3 Central and Western Pacific Convention	1.6.3
1.6.4 United Nations Agreements	1.6.4
1.6.5 High Seas Fishing Compliance Act (HSFCA)	1.6.5
1.6.6 Western Pacific Pelagics FMP	1.6.6
1.6.7 Relationship to Existing Fishery Management	1.6.7
1.6.8 Treaty Indian Fishing Rights	1.6.8

Current FMP Contents	Amendment 1
1.6.9 Other International Entities	1.6.9
1.7 Scoping	omitted
1.8 List of Preparers (required EIS section)	omitted
1.9 Public Review Process and Schedule	omitted
1.10 Agencies and Organizations Consulted (required EIS section)	omitted
1.11 Literature Cited	*
2.0 DESCRIPTION OF THE FISHERIES (ECONOMIC AND SOCIAL	
ENVIRONMENT)(Required EIS section)	Appendix A
3.0 STATUS OF FISH STOCKS (BIOLOGICAL ENVIRONMENT) (required EIS section)	
3.1 Species Addressed by the FMP	
3.1.1 Management Unit Species (Actively Managed)	3.1
3.1.2 Species Included in the FMP for Monitoring Purposes	3.2
3.1.3 Prohibited Species	3.3
3.2 Overfishing Criteria	4.1
3.2.1 Control Rules for Management	4.1
3.2.2 Default Control Rules	4.1.1
3.2.3 Proposed Management Control Rule	4.1.2
3.2.4 Stock Rebuilding	4.1.3
3.2.5 Assessment of Stock Status	4.2
3.3 Status of Management Unit Stocks	4.4
3.3.1 Tunas	Appendix B
3.3.2 Pelagic Sharks	Appendix B
3.3.3 Billfishes/Swordfish	Appendix B
3.3.4 Others	Appendix B
3.3.5 Summary of Management Unit Species(Overfishing/Overfished Status	Appendix B
3.3.6 Summary of the Catch/Sustainability Status of Management Unit Species	Appendix B
3.4 Stock Assessment and Fishery Evaluation Report	4.3
3.5 Literature Cited	*
4.0 ESSENTIAL FISH HABITAT	7.0
4.1 Introduction and Need for Action	7.1
4.1.1 EFH Final Rule Effective 19 Feb 2002	omitted
4.2 Methods and Data Sources	omitted
4.2.1 Methods and Data Sources Used to Determine EFH and HAPCs	omitted
4.2.1.1 Fixed (Static) Versus Dynamic EFH Boundaries	omitted
4.2.1.2 Identifying EFH of Tunas, Marlin, Swordfish and Dorado	omitted
4.2.1.3 Identifying EFH of Sharks	omitted
4.2.1.4 Identifying Habitat Areas of Particular Concern (HAPCs)	omitted
4.2.2 Methods Used to Determine Adverse Effects From Fishing Activities	omitted
4.2.3 Methods to Determine Adverse Effects From Non-Fishing Related Activities	omitted
4.3 Analyses of EFH Alternatives	omitted
4.3.1 Introduction	omitted
4.3.2 Alternative 1: (No Action)	omitted
4.3.3 Alternative 2: (Proposed Action)	omitted
4.3.4 Alternative 3	omitted
4.3.5 Alternative 4	omitted
4.4 Habitat Areas of Particular Concern (HAPCs)	7.3
4.5 Affected Environments (required EIS section)	omitted

Current FMP Contents	Amendment 1
4.5.1 Physical Environment	omitted
4.5.2 Biological Environment	omitted
4.5.2.1 Fishery Resources	omitted
4.5.2.2 Threatened or Endangered Species and Marine Mammals andtheir Habitats	omitted
4.5.2.3 EFH for Other Fisheries	omitted
4.5.3 Description of the Fisheries	omitted
4.5.4 Administrative Content	omitted
4.5.4.1 How the Fishery is Managed Under the FMP	omitted
4.5.5 Existing Management Measures That Minimize Adverse Effects on EFH	omitted
4.5.6 Effects of Fishing Activities on Fish Habitat	7.4
4.5.6.1 Physical Impacts of Fishing Gears on HMS EFH	7.4.1
4.5.6.2 Mitigation Considerations for Fishing Effects	7.4.2
4.5.6.3 Findings	7.4.3
4.5.7 Effects of Non-Fishing Activities on Fish Habitat	7.5, 7.5.1
4.5.7.1 Mitigation Considerations for Non-Fishing Effects	7.5.2
4.5.7.2 Findings	7.5.3
4.6 Description of Designated EFH by Species	7.2
4.6.1 Essential Fish Habitat for Common Thresher Shark	7.2.1
4.6.2 Essential Fish Habitat for Pelagic Thresher Shark	7.2.2
4.6.3 Essential Fish Habitat for Bigeye Thresher Shark	7.2.3
4.6.4 Essential Fish Habitat for Shortfin Mako Shark	7.2.4
4.6.5 Essential Fish Habitat for Blue Shark	7.2.5
4.6.6 Essential Fish Habitat for Albacore Tuna	7.2.6
4.6.7 Essential Fish Habitat for Bigeye Tuna	7.2.7
4.6.8 Essential Fish Habitat for Northern Bluefin Tuna	7.2.8
4.6.9 Essential Fish Habitat for Skipjack Tuna	7.2.9
4.6.10 Essential Fish Habitat for Yellowfin Tuna	7.2.10
4.6.11 Essential Fish Habitat for Striped Marlin	7.2.11
4.6.12 Essential Fish Habitat for Swordfish	7.2.12
4.6.13 Essential Fish Habitat for Dorado or Dolphinfish	7.2.13
4.7 Summary	7.6
4.8 Recommendations for EFH Research	7.7
4.9 Literature Cited	*
5.0 BYCATCH OF FISH IN HMS FISHERIES	Appendix C
6.0 INTERACTIONS OF HMS FISHING GEARS WITH PROTECTED SPECIES	Appendix D
7.0 CURRENT MANAGEMENT	Appendix E
8.0 PROPOSED ACTIONS AND ALTERNATIVES (required EIS section)	
8.1 Management Philosophy and Approach	2.1
8.2 Unilateral Management, Harvest Guidelines and Quotas, and Overfishing	2.3
8.3 Fixed Elements of the Fishery Management Plan	2.4
8.3.1 Species in the Management Unit	3.0
8.3.2 Control Rule	4.1.3
8.3.3 Management Goals and Objectives	2.2
8.3.4 Framework Procedures	5.1
8.3.5 Management Cycle	5.2
8.4 Initial General Provisions of the FMP	6.1
8.4.1 Legal Gear and Gear Restrictions	6.1.1

Current FMP Contents	Amendment 1
8.4.2 Incidental Catch Allowance	6.1.2
8.4.3 Essential Fish Habitat (EFH)	7.1
8.4.4 Bycatch (Including Catch-and-Release Programs)	6.1.3
8.4.5 Fishery Observer Authority	6.1.4
8.4.6 Protected Species	6.1.5
8.4.7 Prohibited Species	6.1.6
8.4.8 Quotas or Harvest Guidelines	6.1.7
8.4.9 Allocation	6.1.8
8.4.10 Treaty Indian Fishing	6.1.9
8.4.11 Procedures for Reviewing State Regulations	6.1.10
8.4.12 Exempted Fishing	6.1.11
8.4.13 Temporary Adjustments due to Weather	6.1.12
8.4.14 Safety of Life at Sea	6.1.13
8.5 Initial Conservation and Management Measures of the FMP	6.2
8.5.1 Drift Gillnet Fishery Management Measures	6.2.1
8.5.2 Pelagic Longline Fishery Management Measures	6.2.2
8.5.3 Purse Seine Fishery Management Measures	6.2.3
8.5.4 Prohibit Sale of Certain Species (No-sale Marlin Provision)	6.2.4
8.5.5 Permits	6.2.5
8.5.6 Reporting Requirements	6.2.6
8.5.7 Comparison of Initial Management Alternatives by Fishery	omitted
8.6 Research and Data Needed for Management	8.0
8.6.1 Information Needs by Species	8.1
8.6.2 Information Needs by Species	8.2
8.6.3 General Information Needs	8.3
	0.5
8.7 Domestic Annual Harvest (DAH), Total Allowable Level of Foreign Fishing (TALFF), and Domestic Annual Processing (DAP)	6.3
8.8 Alternatives Eliminated	omitted
9.0 ENVIRONMENTAL CONSEQUENCES OF THE PREFERRED ACTIONS AND	Officea
ALTERNATIVES (required EIS section)	omitted
10.0 RELATIONSHIP TO OTHER LAWS AND DIRECTIVES	omitted
INDEX (required EIS section)	omitted
APPENDIX A: U.S. West Coast Highly Migratory Species Life History Accounts and	
Essential Fish	Appendix F
APPENDIX B: Comparison of State Regulations (WA, OR, CA) for Highly Migratory	
Species Fisheries	omitted
APPENDIX C: California Fish and Game Code 2000 - Drift Gillnet Shark and Swordfish	
Fishery	omitted
APPENDIX D: Current State and Federal Logbook Forms	omitted
APPENDIX E: Status of Affected Species and Critical Habitat in the Area of HMS Fisheries	Appendix G
APPENDIX F: Costs Involved in Managing Highly Migratory Species	Appendix H
APPENDIX G: Comments on the Draft Environmental Impact Statement and Responses	omitted
APPENDIX H: Regulatory Impact Review and Regulatory Flexibility Act Determination	omitted
APPENDIX I: Draft Proposed Regulations	omitted

Current FMP Contents	Amendment 1
TABLES	
All tables in Chapter 2**	Appendix A
Table 3-1. Alternatives for management unit species	omitted
Table 3-2. Fish Species Caught in West Coast HMS Fisheries	omitted
Table 3-3. Demographic and productivity comparisons of highly migratory MUS and selected prohibited species	4-1
Table 3-4. Summary of population status of management unit species	4-2
Table 3-5. Stockwide and regional (Calif., Ore., Wash.) catches (in K mt) for management unit species, with respect to MSY and sustainability and regional harvest guidelines	4-3
Table 3-6. Formal HMS stock assessment protocols and status overview	Appendix B
Table 4-1. Adverse non-fishing activities, impacts and conservation/enhancement measures for HMS EFH	Table 7-1
All tables in Chapter 5**	Appendix C
All tables in Chapter 6**	Appendix D
Table 8-1(a-i). Comparison of alternative actions	omitted
Table 8-2. Alternatives eliminated	omitted
All tables in Chapter 9**	omitted
FIGURES	
All figures in Chapter 2**	Appendix A
Figure 3-1. General model of maximum sustainable yield and optimum yield control rules, according to Restrepo, et al	4-1
Figure 3-2. MSY control rules for tunas and billfishes	4-2
Figure 3-3. General MSY control rules for sharks, with an OY example	4-3
Figure 3-4. A proxy estimate of local maximum sustainable yield (LMSY) for the common thresher shark	Appendix B
Figure 4-1. Major current and water mass systems that influence essential fish habitat of highly migratory management unit species in the U.S. west coast EEZ	omitted
Figure 4-2. U.S. west coast sea floor bathymetric features within the U.S. west coast EEZ	omitted
Figure 9-1. Pacific Leatherback conservation area drift gillnet closed area	omitted
Figure 9-2. Industry-proposed longline fishing area (EEZ longline Alt.#4)	omitted
Figure 9-3. Distribution of California-based high seas longline effort (above) and Hawaii	omitted

^{*}Citations in revised FMP will be included in Literature Cited.

^{**}For a complete list of these tables and figures see Attachment 1.

Table of Contents

Preface	e Guide to Proposed Reorganization of the FMP under Amendment 1	ii
Preface	e Guide to Proposed Reorganization of the FMP under Amendment 1	iii
Defini	tion of Terms as used in the HMS FMP	xiii
Defini	tion of Terms as used in the HMS FMP	xiii
Acron	yms	xviii
1.0	Introduction	1
1.1	Purpose of This Document	1
1.2	2 How This Document is Organized	3
1.3	Application of Federal Authority	5
1.4	4 Complexity of HMS Management	6
1.5	History of the Fishery Management Plan	8
1.6	Management Context	12
	1.6.1 Inter-American Tropical Tuna Commission (IATTC)	12
	1.6.2 U.SCanada Albacore Treaty	
	1.6.3 Central and Western Pacific Convention Fisheries Commission	
	1.6.4 United Nations Agreements	
	1.6.5 High Seas Fishing Compliance Act (HSFCA)	
	1.6.6 Western Pacific Pelagics FMP	
	1.6.7 Relationship to Existing Fishery Management	
	1.6.8 Treaty Indian Fishing Rights	
	1.6.9 Other International Entities	24
2.0	Management Philosophy	
2.1	Management Philosophy and Approach	27
2.2	2 Management Goals and Objectives	28
2.3	8	
	2.3.1 Unilateral Management	29
	2.3.2 Precautionary harvest guidelines and quotas	
	2.2.3 Overfishing	
2.4	Fixed Elements of the Fishery Management Plan	30
3.0	Species in the Management Unit	33
3.1	Management Unit Species (Actively Managed)	33
3.2	Species Included in the FMP for Monitoring Purposes	35
3.3	Prohibited Species	37
4.0	Preventing Overfishing and Achieving Optimum Yield	39
4.1	Control Rules and Preventing Overfishing	39
	4.1.1 Default Control Rules	40
	4.1.2 Alternative Management Control Rule	41
	4.1.3 Adopted Control Rules	42
	4.1.4 Stock Rebuilding	42

	4.2	Ass	sessment of Stock Status	.43
	4.3	Sto	ock Assessment and Fishery Evaluation Report	.43
	4.4	Sta	tus of Management Unit Stocks at the Time of FMP Adoption	.45
	4.5	Me	easures Adopted by the Council to End of Overfishing and Rebuild Overfished Stocks	.46
	4.5	.1 Big	geye Tuna	.46
5.0		Dariodi	c Specification of Management Measures	55
5.0	5.1		mework Procedures	
	5.1			
	5.3		nagement Cycleocedure for Making Recommendations to Regional Fishery Management Organizations	
6.0		Manag	ement Measures	.61
	6.1	Ge	neral Conservation and Management Measures	
		6.1.1	Legal Gear and Gear Restrictions	
		6.1.2	Incidental Catch Allowance	
		6.1.3	Bycatch (Including Catch-and-Release Programs)	. 64
		6.1.4	Fishery Observer Authority	
		6.1.5	Protected Species	
		6.1.6	Prohibited Species	
		6.1.7	Quotas or Harvest Guidelines	
		6.1.8	Allocation	. 68
		6.1.9	Treaty Indian Fishing	
		6.1.10	Procedures for Reviewing State Regulations	
		6.1.11	Exempted Fishing Permits	
		6.1.12	Temporary Adjustments due to Weather	
		6.1.13	Safety of Life at Sea	
	6.2	1	ecific Conservation and Management Measures	
		6.2.1	Drift Gillnet Fishery Management Measures	
		6.2.2	Pelagic Longline Fishery Management Measures	
		6.2.3	Purse Seine Fishery Management Measures	
		6.2.4	Prohibit Sale of Certain Species (No-sale Marlin Provision)	
		6.2.5	Permits	
		6.2.6	Reporting Requirements	
	6.3		mestic Annual Harvest (DAH), Total Allowable Level of Foreign Fishing (TALFF),	
		Do	mestic Annual Processing (DAP)	.81
7.0		Essenti	al Fish Habitat (EFH)	.83
	7.1	Ba	ckground	.83
	7.2		scription of Designated EFH by Species	
		7.2.1	Common Thresher Shark	
		7.2.2	Pelagic Thresher Shark	.85
		7.2.3	Bigeye Thresher Shark	.86
		7.2.4	Shortfin Mako Shark	
		7.2.5	Blue Shark	.87
		7.2.6	Albacore Tuna	.87
		7.2.7	Bigeye Tuna	
		7.2.8	Northern Bluefin Tuna	.88
		7.2.9	Skipjack Tuna	.89

7.2.10 Yellowfin Tuna	89
7.2.11 Striped Marlin	
7.2.12 Swordfish	
7.2.13 Dorado or Dolphinfish	
7.3 Habitat Areas Of Particular Concern (HAPCs)	91
7.4 Effects of Fishing Activities on Fish Habitat	
7.4.1 Physical Impacts of Fishing Gears on HMS EFH	93
7.4.2 Mitigation Considerations for Fishing Effects	93
7.4.3 Findings	95
7.5 Effects of Non-fishing Activities on Fish Habitat	95
7.5.1 Description of Non-fishing Activities	96
7.5.2 Mitigation Considerations for Non-Fishing Effects	100
7.5.3 Findings	
7.6 Summary	
7.7 Recommendations for EFH Research	106
8.0 Research and Data Needed for Management	107
8.1 Information Needs by Species	108
8.2 Information Needs by Fishery	
8.3 General Information Needs	
Literature Cited	115
Appendix A: Description of the Fisheries	
Appendix B: Status of the Management Unit Stocks at the Time of FMP Adoption	
Appendix C: Bycatch in HMS Fisheries	
Appendix D: Interactions of HMS Fishing Gears with Protected Species	
Appendix E: Management Regime at the Time of FMP Adoption	
Appendix F: U.S. West Coast Highly Migratory Species Life History Accounts and Essentia	ıl Fish Habitat
Appendix G: Status of Affected Species and Critical Habitat in the Area of HMS Fisheries	
Appendix H: Costs Involved in Managing Highly Migratory Species	
Tables	
Table 4–1. Demographic and productivity comparisons of highly migratory MUS and select species.	
Table 4–2. Summary of population status of management unit species at the time of FMP ado under species descriptions for details).	
Table 4–3. Stockwide and regional (CA, OR, WA) catches in thousand (K) mt for management at the time of FMP adoption, with respect to MSY, sustainability, and regional harvest §	
Table 7–1. Adverse non-fishing activities, impacts and conservation/enhancement measures f	

Figures

Figure 4–1.	General model of maximum sustainable yield and optimum yield control rules, accor-	ding to
Restrep	oo et al. (1998)	52
•		
Figure 4–2.	MSY control rules for tunas and billfishes.	52
Figure4_3	General MSY control rule for sharks, with an OY example	53

Definition of Terms as used in the HMS FMP

Biomass

The estimated amount, by weight, of a HMS population. The term biomass means total biomass (age one and above) unless stated otherwise.

Bycatch

Fish that are harvested in a fishery, but are not sold or kept for personal use and includes economic discards and regulatory discards. Such term does not include fish released alive under a recreational catch-and-release fishery management program.

California Bight

The region of concave coastline off southern California between the headland at Point Conception and the U.S. Mexican border, and encompassing various islands, shallow banks, basins and troughs extending from the coast roughly 200 km offshore.

Commercial fishing

Fishing in which the fish harvested, either in whole or in part, are intended to enter commerce through sale, barter, or trade.

Council

The Pacific Fishery Management Council, including its HMSMT, HMSAS, SSC, and any other committee established by the Council.

Epipelagic

The vertical habitat within the upper water column from the surface to depths generally not exceeding approximately 200 m (0-109 fm), i.e. above the mesopelagic zone.

Essential fish habitat

Those waters and substrate necessary to fish for spawning, breeding, feeding, or growth to maturity.

Exclusive economic zone

The zone established by Presidential Proclamation 5030, 3 CFR part 22, dated March 10, 1983, and is that area adjacent to the United States which, except where modified to accommodate international boundaries, encompasses all waters from the seaward boundary of each of the coastal states to a line on which each point is 200 nautical miles (370.40 km) from the baseline from which the territorial sea of the United States is measured. Off the West Coast states, the EEZ is the area between 3 and 200 miles offshore.

Far offshore

All waters beyond the EEZ of the United States and beyond any foreign nation's EEZ, to the extent that such EEZ is recognized by the United States.

Fishery Management Area

The EEZ off the coasts of Washington, Oregon, and California between three and 200 nautical miles offshore, bounded in the north by the Provisional International Boundary between the United States and Canada, and bounded in the south by the International Boundary between the United States and Mexico.

Fishing:

- (1) the catching, taking, or harvesting of fish;
- (2) the attempted catching, taking, or harvesting of fish;
- (3) any other activity which can reasonably be expected to result in the catching, taking, or harvesting of fish; or
- (4) any operations at sea in support of, or in preparation for, any activity described above.

This term does not include any activity by a vessel conducting authorized scientific research.

Gear conflict

Any incident at sea involving one or more fishing vessels: (1) In which on fishing vessel or its gear comes into contact with another vessel or the gear of another vessel; and (2) That results in the loss of, or damage to a fishing vessel, fishing gear or catch.

Harvest guideline

A numerical harvest level or range of levels that is a general objective and is not a quota. Attainment of a harvest guideline does not require a management response, but it does prompt review of the fishery.

Harvesting vessel

A vessel involved in the attempt or actual catching, taking or harvesting of fish, or any activity that can reasonably be expected to result in the catching, taking or harvesting of fish.

Highly Migratory Species

Species managed under the HMS FMP, specifically:

Tunas:

North Pacific Albacore (Thunnus alalunga)

Yellowfin tuna (*Thunnus albacares*)

Bigeye tuna (Thunnus obesus)

Skipjack tuna (Katsuwonus pelamis)

Northern bluefin tuna (Thunnus thynnus)

Sharks:

Common thresher shark (*Alopias vulpinus*)

Pelagic thresher shark (*Alopias pelagicus*)

Bigeye thresher shark (*Alopias superciliosus*)

Shortfin mako shark (*Isurus oxyrinchus*)

Blue shark (Prionace glauca)

Billfish/Swordfish:

Striped marlin (*Tetrapturus audax*)

Swordfish (*Xiphias gladius*)

Other:

Dorado or Dolphinfish (Coryphaena hippurus)

Highly Migratory Species Advisory Subpanel (HMSAS)

The HMSAS is comprised of members of the fishing industry and public appointed by the Council to review proposed actions for managing the highly migratory species fisheries.

Highly Migratory Species Fishery Management Plan (HMS FMP)

The Fishery Management Plan for the Washington, Oregon, and California Highly Migratory Fisheries developed by the Pacific Fishery Management Council and approved by the Secretary of Commerce, and as it may be subsequently amended.

Highly Migratory Species Management Team (HMSMT)

The individuals appointed by the Council to review, analyze, and develop management measures for the HMS fishery.

High seas

All waters beyond the EEZ of the United States and beyond any foreign nation's EEZ, to the extent that such EEZ is recognized by the United States (Note, this differs from the definition in the Magnuson-Stevens Act which defines high seas as waters beyond the territorial sea).

Incidental catch or incidental species

Species caught and retained while fishing for the primary purpose of catching a different species (Note, this differs from bycatch which are discarded at sea).

Incidental take

The take of marine mammals, sea turtles, or sea birds during fishing operations.

Local depletion

Occurs when localized catches are in excess of replacement from local and external sources of production (via net immigration). Local depletion can occur independently of the status of the overall stock. The local depletion of abundance can be greater than stock-wide decreases.

Maximum sustainable yield

The largest long-term average catch or yield that can be taken from a stock or stock complex under prevailing ecological and environmental conditions.

Mesopelagic

The vertical habitat within the mid-depth ocean water column, from depths between 200 and 1000 m (109-547 fm) i.e., below the epipelagic zone.

Neritic

Inhabiting coastal waters primarily over he continental shelf; generally over bottom depths equal to or less than 183 m (100 fm) deep.

Oceanic

Inhabiting the open sea, ranging beyond continental and insular shelves, beyond the neritic zone.

Optimum yield (OY)

The amount of fish that will provide the greatest overall benefit to the Nation, particularly with respect to

HMS FMP Amendment 1 xv December 2006

food production and recreational opportunities, and, taking into account the protection of marine ecosystems; that is prescribed on the basis of the MSY from the fishery, as reduced by any relevant economic, social, or ecological factor; and, in the case of an overfished fishery, provides for rebuilding to a level consistent with producing the MSY in such fishery.

Overfished

Stock or stock complex whose size is sufficiently small that a change in management practices is required in order to achieve an appropriate level and rate of rebuilding.

Overfishing

To fish at a rate or level that jeopardizes the capacity of a stock or stock complex to produce MSY on a continuing basis.

Owner of a vessel or vessel owner

A person identified as the current owner in the Certificate of Documentation (CG-1270) issued by the U.S. Coast Guard for a documented vessel, or in a registration certificate issued by a state or the U.S. Coast Guard for an undocumented vessel.

Pan-Pacific

Throughout the entire Pacific region.

Pelagic

Inhabiting the water column as opposed to being associated with the sea floor; generally occurring anywhere from the surface to 1000 meters (547 fm). (See also epipelagic and mesopelagic)

Person

Any individual, corporation, partnership, association or other entity (whether or not organized or existing under the laws of any state), and any federal, state, or local government, or any entity of any such government that is eligible to own a documented vessel under the terms of 46 U.S.C. 12102(a).

Processing or to process

The preparation or packaging of HMS to render the fish suitable for human consumption, pet food, industrial uses or long-term storage, but does not mean heading and gutting unless there is additional preparation.

Prohibited species

Those species and species groups whose retention is prohibited unless authorized by other applicable law (for example, to allow for examination by an authorized observer or to return tagged fish as specified by the tagging agency).

Ouota

A specified numerical harvest objective for a single species of HMS, the attainment (or expected attainment) of which causes the complete closure of the fishery for that species.

Recreational fishing

Fishing with authorized recreational fishing gear for personal use only, and not for sale.

Regional Administrator

The Administrator, Southwest Region, NMFS, or designee.

HMS FMP Amendment 1 xvi December 2006

Sustainable Fisheries Division (SFD)

The Assistant Regional Administrator for Sustainable Fisheries, Southwest Region, NMFS, or a designee.

<u>Take</u>

The term is used with respect to protected species (marine mammals, sea turtles, and seabirds), is defined by the applicable statute (Marine Mammal Protection Act, Endangered Species Act, or the Migratory Bird Treaty Act), and its implementing regulations.

Acronyms

ABC allowable biological catch

AIDCP Agreement on the International Dolphin Conservation Program

ATCA Atlantic Tunas Convention Act

BO Biological Opinion

CalCOFI California Cooperative Oceanic Fisheries Investigations

CDFG California Department of Fish and Game

CEQ Council on Environmental Quality

CFGC California Fish and Game Commission

CFR Code of Federal Regulations

Council Pacific Fishery Management Council

CPFD catch per fishing day

CPFV commercial passenger fishing vessel

CPS coastal pelagic species
CPUE catch per unit of effort
CWP central-western Pacific

CYRA Commission (IATTC) yellowfin regulatory area

CZMA Coastal Zone Management Act

DAH domestic annual harvest

DAP domestic annual processing

DEIS draft environmental impact statement

DGN drift gillnet

DML dolphin mortality limit

DOS U.S. Department of State

EA environmental assessment

EEZ exclusive economic zone

EFH essential fish habitat
EFL eye-to-fork length

EIS environmental impact statement

EFP exempted fishing permit
ESA Endangered Species Act

ESU evolutionarily significant unit

EPOTFA Eastern Pacific Ocean Tuna Fishing Agreement

ETP eastern tropical Pacific

EPO eastern Pacific Ocean

FAO Food and Agriculture Organization of the United Nations

FAD fish aggregating devices

FEAM Fishery Economic Assessment Model

FFA (South Pacific) Forum Fishery Agency

FL fork length

FMP fishery management plan

FY fiscal year

GIS geographic information system

HAPC habitat area of particular concern

HMS highly migratory species

HMSAS Highly Migratory Species Advisory Subpanel

HMS FMP Highly Migratory Species Fishery Management Plan

HMSMT Highly Migratory Species Management Team

HSFCA High Seas Fishing Compliance Act

IATTC Inter-American Tropical Tuna Commission

ICCAT International Commission for the Conservation of Atlantic Tunas

IDCPA International Dolphin Conservation Program Act

IPOA International Plan of Action

ISC Interim Scientific Committee for Tuna and Tuna-like Species in the North Pacific

ITQ individual transferable quota
IUCN World Conservation Union

JFL jaw-to-fork length

JVP joint venture processing

LOS Law of the Sea

Magnuson-Stevens Act Magnuson-Stevens Fishery Conservation and Management Act

MBTA Migratory Bird Treaty Act

MFMT maximum fishing mortality threshold

MHLC Multi-Lateral High Level Conference for Conservation and Management of Highly

Migratory Species of the Central and Western Pacific

MMC Marine Mammal Commission

MMPA Marine Mammal Protection Act

MRFSS marine recreational fisheries statistics survey

MSFCMA Magnuson-Stevens Fishery Conservation and Management Act

MSST maximum stock size threshold

MSY maximum sustainable yield

MUS management unit species

NAICS North American Industry Classification System

NEPA National Environmental Policy Act

NMFS National Marine Fisheries Service

NNB net national benefits

NOAA National Oceanic and Atmospheric Administration

NPDES national pollutant discharge elimination system

NPFMC North Pacific Fishery Management Council

NPOA National Plan of Action

NPTZ North Pacific transition zone

NS National Standards (of the Magnuson-Stevens Act)

NWI National Wetlands Inventory

ODFW Oregon Department of Fish and Wildlife

OMB Office of Management and Budget

OY optimum yield

PacFIN Pacific Fisheries Information Network

PBR potential biological removal

PFMC Pacific Fishery Management Council

PGR population growth rate

POCTRP Pacific Offshore Cetacean Take Reduction Plan

POCTRT Pacific Offshore Cetacean Take Reduction Team

POFI Pacific Oceanic Fishery Investigations

PRA Paperwork Reduction Act

PRBO Point Reyes Bird Observatory

PSMFC Pacific States Marine Fisheries Commission

RA Regional Administrator (of NMFS)

RecFIN Recreational Fisheries Information Network

RIR Regulatory Impact Review

RFA Regulatory Flexibility Act

RPA reasonable and prudent alternative

SAC Sportfishing Association of California

SAFE stock assessment and fishery evaluation

SCB Southern California Bight

SCTB Standing Committee on Tuna and Billfish

SDC status determination criteria

SFA Sustainable Fisheries Act of 1996 (amendment to the Magnuson-Stevens Act)

SIC Standard Industrial Classification

SPC Secretariat of the Pacific Community

SPTT South Pacific Tuna Treaty

SSC Scientific and Statistical Committee

SST sea surface temperature

SWFSC Southwest Fisheries Science Center (NMFS)

TALFF total allowable level of foreign fishing

TRP (Pacific Offshore Cetacean) Take Reduction Plan

TRT (Pacific Offshore Cetacean) Take Reduction Team

UNIA United Nations Implementing Agreement on the Conservation and Management of

Straddling Fish Stocks and Highly Migratory Fish Stocks

USCG U.S. Coast Guard

USFWS U.S. Fish and Wildlife Service

VMS vessel monitoring system

WCBA Westport Charter Boat Association

WDFW Washington Department of Fish and Wildlife

WPRFMC Western Pacific Regional Fishery Management Council

YPR yield per recruit

ZMRG zero mortality rate goal

1.0 INTRODUCTION

1.1 Purpose of This Document

[1.0 Introduction]

The FMP includes important species of tunas, billfish and sharks which are harvested by West Coast HMS fisheries. A complete list of species in the management unit is provided in Chapter 3. The FMP has been amended once. Amendment 1, approved in [2007], addresses overfishing of bigeye tuna, a management unit species. Amendment 1 also reorganized the FMP, which in its prior form was combined with the Final Environmental Impact Statement evaluating the effects of its implementation. The reorganized FMP is a more concise document containing those elements required by the Magnuson-Stevens Fishery Conservation and Management Act describing the management program.

The FMP is intended to ensure conservation and promote the achievement of optimum yield of HMS throughout their ranges, both within and beyond the U.S. Exclusive Economic Zone (EEZ), to the extent practicable. Effective conservation and management in most cases will require concerted U.S. and international action. The FMP may serve as a vehicle for fulfilling the West Coast portion of U.S. obligations under international conservation agreements, if domestic U.S. implementing legislation authorizes its use.

This <u>FMP</u> document is a "framework" plan, which includes some fixed elements and a process for implementing or changing regulations without amending the plan (flexible measures). Ongoing management of highly migratory species, and the need to address new issues that arise, make it impossible to foresee and address all regulatory issues in the initial plan. Some framework adjustments can be implemented more quickly than plan amendments, allowing for more timely management response. Changes to any of the fixed elements in the plan require a plan amendment. The framework procedures are described in Chapter 5.

This document also specifies—and analyzes the initial management measures, which are that need to be implemented when the plan is implemented, pursuant to the framework procedures in the plan. If adopted, these measures implemented through would become federal regulations affecting one or more fisheries for highly migratory species. They may be modified in the future, or new regulations may be implemented, using the framework adjustment procedures in the plan.

[1.5 Purpose and Need for FMP]

West Coast-based fisheries for HMS currently are managed by the States of Washington, Oregon and California, except that federal regulations have been implemented in specific instances (PFMC 2003, section 7.2). So far, the states have been able to resolve local management problems without the need for regional management measures and may continue to do so with or without an FMP. But the momentum is building for international management of Pacific HMS under the auspices of the IATTC and the new Commission in the Western and Central Pacific. At a minimum, there will be a need to implement, in the U.S. EEZ and on the high seas, management measures that may be adopted by these international bodies. With an FMP, the Pacific Council is prepared to become involved in how these measures are applied to domestic fisheries. The councils are well equipped to work with the fishery constituents in their areas to develop domestic policy. In addition, an FMP provides a mechanism for the Pacific Council to obtain public comment and provide advice to NMFS and the Department of State for effective representation of West Coast interests in international negotiations and decision making affecting those interests.

The fisheries for HMS, with the exception of the swordfish drift gillnet fishery in California, are among the few remaining open access fisheries on the West Coast. However, some in the fishing industry are concerned that problems in other fisheries will result in increased participation in HMS fisheries with negative impacts.

In response to this concern, the Pacific Council adopted a control date of March 9, 2000 for commercial and charter fisheries for HMS, in anticipation that a limited access program may be needed in the near future. This date was announced in the *Federal Register* as an advance notice to the public that a limited entry program may be adopted, and that any new entrants in the fishery after the control date may not qualify for a permit. Control dates are established to minimize the rush of new entrants in a fishery that often occurs when limited entry is being considered. If the Council decides that it is necessary, the implementation of a limited access program will be facilitated by an FMP.

Once in place, an This FMP provides a mechanism to address any interstate management issues or conflicts that may arise, such as those addressed by the interjurisdictional plan for thresher sharks. An FMP is backed by federal regulation and enforcement, whereas interstate plans are not binding on the states. Currently, there are inconsistencies in the regulations promulgated by Washington, Oregon and California. For example, Washington and California prohibit the use of pelagic longlines, but Oregon allows longlining with a special permit. California allows drift gillnetting, but Washington does not, and Oregon allows drift gillnetting for swordfish, but not for thresher shark. These differences create the potential for management problems, which the FMP could resolve. These inconsistencies generally have not created management problems which require immediate federal action. This situation could change.

Currently, one of the most controversial HMS issues is the use of pelagic longlines inside 200 miles off California. This gear currently is not allowed inside 200 miles off California, but longliners may fish outside 200 miles and land in California ports. Some drift gillnetters have proposed a limited longline fishery in the zone to target tunas and swordfish, with effort and area restrictions. The intent is to evaluate longline gear as an alternative gear type to reduce bycatch, or bycatch mortality, and to reduce protected species interactions. Recreational fishing interests are opposed to such a fishery, and the environmental community has major concerns.

With respect to longlining on the high seas, the major concern is consistency with regulations affecting longliners based in Hawaii. Large areas of the north Pacific have been closed to longline fishing targeting swordfish by vessels with a Western Pacific longline permit in order to protect turtles. Vessels without a Western Pacific permit, including those landing in West Coast ports, are not constrained by these regulations. This inconsistency needs to be addressed. The initial federal regulations need to address such issues as where and to what extent longline fishing will be allowed.

An This FMP provides the vehicle to address issues of regional, national and international concern. The conservation community has raised concerns about the status of HMS, essential fish habitat, and bycatch of fish and capture of protected species in HMS fisheries. International and U.S. policies reflect these concerns. The 1995 Agreement on Conservation and Management of Straddling Fish Stocks and Highly Migratory Fish Stocks provides that nations will cooperate in regional management bodies to establish and ensure compliance with conservation measures for HMS. The 1993 Agreement to Promote Compliance with International Conservation and Management Measures by Fishing Vessels on the High Seas, adopted by the Food and Agriculture Organization of the United Nations (FAO), requires nations to maintain a registry of authorized vessels fishing on the high seas and ensure that such vessels are marked for identification and that they report sufficient information on their fishing activities. The High Seas Fishing Compliance Act is the domestic legislation enacted in 1995 to implement the FAO Agreement. The FAO also was the forum for the negotiation of a non-binding "Code of Responsible Conduct of Fisheries" which establishes principles for national and international fishery management. The final text of this code was negotiated in September 1995 and the NMFS has completed an implementation plan for the U.S. In 1999, the FAO adopted an International Plan of Action for the Conservation and Management of Sharks, which encourages nations to assess the status of shark stocks within their EEZs and those fished on the high seas. The U.S. has developed a National Plan of Action for conservation and management, and an FMP can help by focusing research and data collection efforts to support the National Plan. Within the U.S., the Magnuson-Stevens Act requires councils to describe

and identify essential fish habitat, minimize to the extent practicable adverse effects on habitat caused by fishing, and identify other actions to encourage conservation and enhancement of habitat. The Act requires that conservation and management measures, to the extent practicable, minimize bycatch and to the extent that bycatch cannot be avoided, minimize the mortality of such bycatch. Finally, the Marine Mammal Protection Act, Endangered Species Act and Migratory Bird Treaty Act provide protections for special resources. An FMP serves as a mechanism to address these critical issues in an open process and with the advice of all concerned.

An This FMP provides a basis to increase federal investment in research, data collection and stock assessments for Pacific HMS. Knowledge of stock status is quite limited for many species. Increased funding is necessary to make sure that overfishing is prevented and that sustainable yields are provided for the long term. An FMP also can help to make sure that fishery data gaps and inconsistencies for HMS are addressed.

An This FMP provides a mechanism for collaboration with the other Pacific area councils to achieve more consistent management of fisheries which harvest stocks in common. In particular, there is a need to ensure that some or all restrictions on Hawaii-based longliners to protect turtles and birds also apply to West Coast-based longliners. Also, the councils and the NMFS science centers in both regions should work together in the preparation of stock assessment and fishery evaluation (SAFE) reports on a regular basis. The councils should receive consistent scientific advice concerning the status of stocks which vessels from the different council areas harvest in common.

1.2 How This Document is Organized

[1.1 Format and Content of the EIS/FMP]

This document includes the required contents of an EIS and an FMP in a combined format, therefore it differs somewhat from the format recommended by the Council on Environmental Quality (CEQ) for an EIS. The following table is presented to help the reader find the required EIS components.

CEQ Format	HMS EIS/FMP
Cover sheet	Cover sheet
Summary	Executive summary
Table of contents	Table of contents
Purpose of and need for action	Chapter 1 (section 1.5)
Alternatives including proposed action	Chapter 8
Affected environment	Chapters 2, 3, 4, 5, and 6
Environmental consequences	Chapter 9
List of preparers	Chapter 1 (section 1.8)
List of agencies, organizations and persons to whom copies of the statement are sent	Chapter 1 (section 1.10)
Index	—Index

Appendices Appendices

This introductory chapter (Chapter 1) describes the complexity of HMS management, the history of the FMP, and explains why an FMP is needed. Chapter 2 describes the domestic fisheries for HMS and the economic and social characteristics of the fisheries and the fishing communities. Chapter 3 includes the species to be managed by the FMP, the status of these species, and the definition of overfishing. Chapter 4 describes and identifies essential fish habitat (EFH) for HMS, describes threats to EFH, and recommends measures to protect EFH. Chapter 5 addresses bycatch of fish in HMS fisheries, and Chapter 6 deals with interactions of HMS fishing gears with protected species. Chapter 7 describes current management programs, including fishery monitoring programs. Chapter 8 presents the management alternatives including the preferred alternatives. The environmental consequences of the alternatives are presented in Chapter 9. Chapter 10 describes the relationship of the EIS/FMP to other applicable laws and executive orders. Appendices include the following:

Appendix A - Life History Accounts and Essential Fish Habitat Descriptions

Appendix B - Comparison of State Regulations

Appendix C - California Fish and Game Code 2000 - Drift Gillnet Shark and Swordfish Fishery

Appendix D - Current State and Federal Logbook Formats

Appendix E - Threatened and Endangered Species in the Area of HMS Fisheries

Appendix F - Costs Involved in Managing Pacific Coast HMS

Appendix G - Comments on the DEIS and Responses

Appendix H - Regulatory Impact Review and Initial Regulatory Flexibility Analysis

Appendix I - Draft Regulations

This FMP is organized in 10 chapters and several appendices:

- <u>Chapter 1 (this chapter) describes the rationale for HMS management and provides background information on the management context.</u>
- Chapter 2 describes the management philosophy, recognizing the international nature of HMS management, and lists the goals and objectives of the FMP.
- Chapter 3 describes the species in the management unit, including monitored and prohibited species.
- Chapter 4 describes the framework for determining management thresholds, control rules for management, and measures to prevent overfishing and rebuild overfished stocks.
- Chapter 5 describes the process for periodically modifying applicable harvest specifications and management measures. This FMP is a framework plan, meaning that most management measures may be changed through regulatory action without a need to amend the FMP.
- Chapter 6 describes general and fishery specific management measures in place at the time of FMP adoption. Many of these measures can be changed through the management framework described in

<u>Chapter 5. This chapter also describes required specifications for any foreign fishing in the West Coast EEZ targeting HMS. Currently, HMS within the West Coast EEZ are considered fully utilized and no foreign fishing is permitted.</u>

- Chapter 7 describes essential fish habitat (EFH) for HMS, fishing and non-fishing effects on this EFH and mitigation measures that may be applied.
- Chapter 8 lists research and data needs identified at the time of FMP adoption. This list may be periodically updated in the annual stock assessment and fishery evaluation (SAFE) reports.

There are eight appendices to the FMP containing descriptive material relating to fisheries, stock status, bycatch, protected species, EFH, critical habitat, and management costs. Descriptive information may be periodically updated in SAFE reports. Furthermore, because these appendices do not describe the management framework or Council HMS management policies and procedures and only supplement the required and discretionary provisions of the FMP described in §303 of the Magnuson-Stevens Act, they may be periodically updated without being subjected to the Secretarial review and approval process described in §304(a) of the Magnuson-Stevens Act. These appendices are published under separate cover.

1.3 Application of Federal Authority

[1.2 Application of Federal Authority]

The management unit in this FMP consists of highly migratory species and their associated fisheries which occur within the West Coast EEZ and on the high seas with the catch being landed on the West Coast. This is consistent with National Standard three of the MSFCMA, which requires that "To the extent practicable, an individual stock of fish shall be managed as a unit throughout its range, and interrelated stocks of fish shall be managed as a unit or in close coordination." It also is consistent with Section 102 of the Act which states that, "The United States shall cooperate directly or through appropriate international organizations with those nations involved in fisheries for highly migratory species with a view to ensuring conservation and shall promote the achievement of optimum yield of such species throughout their range, both within and beyond the exclusive economic zone."

This FMP applies to all U.S. vessels that fish for management unit species within the EEZ off California, Oregon or Washington. This FMP also applies to U.S. vessels that fish for management unit species on the high seas (seaward of the EEZ) and land their fish in California, Oregon or Washington. However, pelagic longline vessels that are registered for use under a Western Pacific longline limited entry permit and fish on the high seas and land their fish in California, Oregon and Washington will continue to be subject to the requirements for vessel monitoring system units, observer coverage, Western Pacific longline logbook forms, seabird avoidance gear, time and area closures, gear restrictions, and other measures at 50 CFR 660 Subpart C. U.S. vessels that fish with longline gear for management unit species on the high seas and land their catch solely in western Pacific ports (Hawaii, American Samoa, Guam, Northern Mariana Islands) likewise are subject to the western Pacific regulations at 50 CFR 660 Subpart C.

The FMP does not apply to U.S. vessels that fish for management unit species on the high seas and land into a non-U.S. port. However, those vessels are subject to the requirements of the High Seas Fishing Compliance Act (HSFCA, 16 U.S.C. 5501 et seq.), including permit and reporting requirements.

U.S. vessels that fish for tuna and associated species in the eastern tropical Pacific Ocean also may be subject to management measures under the Tuna Conventions Act (16 U.S.C. 951 et seq.) which implemented the agreement that established the Inter-American Tropical Tuna Commission. There also is the potential for regulations to be promulgated in the future pursuant to other international arrangements such as the U.S.-

Canada Albacore Treaty. Section 1.6 provides more information about the relationship of fishery management under this FMP with fishery management under international arrangements.

The application of federal authority as described above promotes the achievement of many of the objectives of the FMP (Section 2.2), including:

- ensure or contribute to international cooperation in the long-term conservation and sustainable use of highly migratory fish stocks that are caught by West Coast-based fishers.
- promote inter-regional collaboration in management of fisheries for species which occur in the Pacific Council's managed area and other Councils' areas.
- promote effective monitoring and enforcement.
- establish procedures to facilitate rapid implementation of future management actions, as necessary.
- ensure that fisheries are in compliance with laws and regulations to conserve and restore species listed pursuant to the ESA, MMPA and MBTA.

This application of authority is appropriate for the following reasons:

- To ensure consistent application of conservation and management measures applying to U.S. fishers on the high seas under other FMPs (e.g., Hawaii longline restrictions);
- To implement measures adopted by international management organizations in which the U.S. participates; if authorized by domestic U.S. implementing legislation;
- To promote consistent and coordinated data collection and management throughout the range of HMS; and
- To promote cooperative and reinforcing management of U.S. HMS fisheries throughout the Pacific such that vessels cannot avoid conservation requirements simply by relocating their operations.

1.4 Complexity of HMS Management

[1.3 Complexity of HMS Management]

December 2006

The management of highly migratory species presents formidable challenges, particularly in the Pacific area. There are numerous species of tuna, billfish, oceanic sharks and others which range throughout vast areas of the Pacific Ocean. Knowledge of stock distribution and status is limited. There is a moderate amount of information for the commercially important tunas, lesser amounts for swordfish and other billfishes, and scant information for sharks and other highly migratory fishes. Regular and comprehensive stock assessments are needed for certain species. These species are harvested by numerous coastal and distant-water fishing nations throughout the Pacific. The FEIS for this FMP (PFMC 2003, Chapter 2 Section 2.6) documents 36 nations harvesting HMS in the Pacific. United States fisheries harvest HMS in the EEZ of the U.S., in the zones of other nations and on the high seas.

Conservation of HMS is contingent on effective international management institutions and measures. There is no single, pan-Pacific institution that manages all HMS throughout their ranges. The Inter-American Tropical Tuna Commission (IATTC) adopts conservation measures for yellowfin and bigeye tunas in the eastern Pacific Ocean. Member nations, including the U.S., are obligated to implement these measures for

their national fisheries. On September 5, 2000, the Convention on Conservation and Management of Highly Migratory Fish Stocks in the Western and Central Pacific Ocean was adopted. The Convention, which is subject to ratification, establishes a Commission that would adopt management measures for HMS throughout their ranges. Both of these commissions affect West Coast-based HMS fisheries. Section 1.6 describes these international institutions in more detail. The international Convention on the Conservation and Management of Highly Migratory Fish Stocks in the Western and Central Pacific Ocean entered into force on April 19, 2004. The Convention establishes a Commission for the Conservation and Management of Highly Migratory Fish Stocks in the Western and Central Pacific Ocean, now more commonly referred to as the Western and Central Pacific Fishery Commission. Initial staffing for the Commission is in progress at its site in Pohnpei, Federated States of Micronesia. A noteworthy aspect of the Convention is the fact that it will exercise management control into the high seas zones outside national EEZs in contrast to some other regional fishery management organizations.

In 1981, the United States and Canada signed the Treaty on Pacific Coast Albacore Tuna Vessels and Port Privileges, which permits fishing vessels of each nation to fish for albacore tuna in waters of the other nation beyond 12 miles. Recently, U.S. albacore fishermen became concerned about the increased effort by Canadian vessels in U.S. waters and the lack of information on the amount of albacore taken by Canadian vessels. The U.S. and Canada have agreed to Treaty changes to resolve these issues. See section 1.6.2 for more information on this issue.

Within the U.S., HMS fishery management in the Pacific area is the responsibility of three regional fishery management councils, the Western Pacific Regional Fishery Management Council (WPRFMC), North Pacific Fishery Management Council (NPFMC) and PFMC, and the adjacent states. Some form of coordination among councils is required because fishers from the different council areas are harvesting the same stocks of HMS, and in some cases are fishing in the same areas, but landing in different locations. This is complicated by the fact that the council regions have different fishery traditions in addition to different management objectives, measures and concerns. The WPRFMC manages HMS fisheries pursuant to the FMP for the Pelagic Fisheries of the Western Pacific Region. The NPFMC does not manage HMS, except that sharks, including some migratory species, are included in the Gulf of Alaska Groundfish FMP and Bering Sea and Aleutian Islands Groundfish FMP. Currently, the NPFMC is not contemplating development of an FMP for HMS fisheries in their management area. However, the Pacific Council intends to keep the NPFMC informed of its proposed actions. Procedures for coordination with the WPRFMC and NPFMC are described in Section 5.1. This process ensures that WPRFMC and NPFMC are informed of and provided opportunity to comment on Pacific Council management actions affecting fisheries in their respective management areas, and it promotes consistent management of HMS fisheries.

Until now, there has been no FMP for West Coast-based fisheries for HMS. The fisheries have been managed by the States of Washington, Oregon and California, although some federal laws also apply. Federal statutes include the High Seas Fishing Compliance Act, Tuna Conventions Act, Marine Mammal Protection Act, Migratory Bird Treaty Act and Endangered Species Act. The lack of a single FMP covering all U.S. vessels in the Pacific createsd a situation where U.S. vessels fishing on the high seas may be subject to different regulations, depending on where they start their trip or where they land. This could created inequities and frustrated achievement of management goals. In addition, foreign vessels and U.S. vessels may be subject to different regulations.

Within the U.S. West Coast-based fisheries, HMS are harvested by five major commercial gear groups and various recreational fisheries. The commercial gears include surface hook and line, pelagic drift gillnet, pelagic longline, purse seine and harpoon, and are used in the EEZ, in state waters and on the high seas. Anglers pursue HMS from commercial passenger fishing vessels as well as private boats. There are sport fisheries targeting albacore, mixed tunas and dorado, billfish, and sharks. Currently At the time of FMP adoption, there were are no quotas or allocations among gear groups, however user conflicts have arisen,

particularly in California, where state regulations prohibit longlining within 200 miles and control time and area for the drift gillnet fishery.

Representatives of the drift gillnet fishery have proposed a limited longline fishery in the EEZ to target tunas and swordfish. Longliners currently may land HMS in California if the fish are harvested outside 200 miles. The proposers' intent is to evaluate longline gear as an alternative to drift gillnet gear to reduce bycatch or bycatch mortality, and determine if a longline fishery is an economically viable substitute for drift gillnet gear. The recreational community, particularly in southern California, is concerned about the status and availability of tunas, billfish and sharks and the impacts of the commercial fisheries on the recreational fisheries for these species. Anglers oppose a longline fishery in the EEZ off California targeting tunas and swordfish. They are concerned about increased fishing mortality and commercial effort in general and increased bycatch of striped marlin, sharks and other species.

In addition, a growing conservation community is concerned about the management of HMS, including sharks, which are particularly vulnerable to overexploitation. This community also is concerned about increasing bycatch and bycatch mortality of HMS and other fish, and protected species. Longline and drift gillnet gears targeting HMS also capture protected species such as marine mammals, seabirds and turtles. There is substantial information on the catch and bycatch of fish and the capture of protected species in the West Coast drift gillnet fishery, which has been observed since 1990 under the auspices of the Marine Mammal Protection Act. This fishery is subject to a Take Reduction Plan, and more restrictive gear measures have been in effect since 1997 to reduce the take of marine mammals.

1.5 History of the Fishery Management Plan

[1.4 History of the Fishery Management Plan]

The Pacific Council was created in 1976 pursuant to the Magnuson-Stevens Act, and began to develop FMPs for all of the major fisheries in its area of authority, including a draft FMP for billfish (including swordfish) and oceanic sharks (PFMC 1981). At that time, tunas were not included in the Magnuson-Stevens Act and thus could not be managed by councils. The draft billfish FMP and several others were not adopted by the Council, because it became clear that federal management of all West Coast fisheries was not necessary nor cost-effective. With limited resources, the Council decided to concentrate its efforts on those which required federal management, such as salmon and groundfish. In the case of billfish and oceanic sharks, the Council concluded that effective stock conservation required international management efforts and that there was little the Council could accomplish. The fishery management problems were primarily in California, and the State was addressing these problems.

In 1990, the Pacific States Marine Fisheries Commission (PSMFC) adopted an interjurisdictional fishery management plan for thresher shark (PSMFC 1990) pursuant to the Interjurisdictional Fisheries Act, 16 U.S.C. 4101 et seq. The fishery for thresher shark began off California in 1977. Thresher sharks are harvested in drift gillnets in California along with swordfish and make sharks. Incidental catches of thresher shark also occur in set gillnet fisheries. Drift gillnet fisheries for thresher shark began off the coasts of Oregon and Washington in 1983 under experimental fishing permits. This permit fishery in Oregon and Washington continued through 1988, when it was terminated due to bycatch of marine mammals and leatherback turtles, declining interest in the fishery and concerns about the abundance of thresher shark. The PSMFC plan established a management panel comprised of one member each from the states of Washington, Oregon and California, which makes management recommendations to the state agencies. The plan proposed an annual coastwide thresher shark harvest guideline of 750,000 pounds (340 mt dw) and discouraged catches of juvenile sharks. No quotas were established but states did agree to this harvest guideline, which since 1991 has never been approached. There have been no additional management actions since the plan was adopted.

In December 1994, the Western Pacific Council requested that the Secretary of Commerce designate it as the single council responsible for management of domestic pelagic fisheries in the Pacific. This request was based on a paper developed by the Western Pacific Council which evaluated several alternatives, including status quo, coordinated data collection, a joint FMP, Secretarial management, and single council designation (WPRFMC 1994). The Western Pacific Council argued that one FMP was necessary to "ensure the ability to monitor and manage the fisheries throughout their range, to the extent practicable, in a consistent and efficient manner." The initial focus of the comprehensive FMP would be to address data gaps and inconsistencies. The Council concluded that the single designation alternative was most efficient and effective. The Council already had an FMP for tunas and other large pelagic fishes, which could be amended to include fisheries in the other two council areas. The Western Pacific Council did not favor a joint FMP because of the requirement that all councils must approve all measures and the need for joint meetings, and it felt that Secretarial management was undesirable because it removed regional control over management. Under the Western Pacific proposal, the North Pacific and Pacific Councils would make management recommendations for fisheries in their areas and submit them to the Western Pacific Council, which would take final action on all measures for approval by the Secretary of Commerce.

The Western Pacific Council consulted the Pacific and North Pacific Councils on the proposal for single council designation. The Pacific Council opposed this approach. At that time, the Pacific Council was not convinced of the need to alter management arrangements for HMS, and was concerned that the decision process might be neither convenient for, nor in the best interest of, fishery interests on the West Coast. Since the principal issue at the time was the need for coordinated and comprehensive data collection, the Pacific Council recommended that data collection gaps be documented and filled.

In July 1996, after receiving input from the affected councils and industry groups, the NMFS concluded that single council designation was not necessary at that time to achieve effective management under the Magnuson-Stevens Act or to support the Department of State in carrying out U.S. obligations. With regard to data needs, NMFS stated that recent international agreements and implementing domestic legislation (High Seas Fishing Compliance Act, 16 U.S.C. 5501 et seq.) provided authority for NMFS to require U.S. vessels fishing for HMS to report their fishing activities. The Western Pacific Council continued to maintain that a comprehensive FMP with single council designation was necessary, and the issue was raised again at the Council Chairs' meeting in June 1997. As a result of this discussion, the Director of NMFS asked the Southwest Regional Administrator to work with the three Pacific area councils to develop a recommendation on how to proceed.

At the September 1997 Pacific Council meeting, the Southwest Region of NMFS presented a paper outlining options for Pacific Council involvement in HMS management. Options included no action, the Western Pacific proposal, Secretarial management, a joint FMP and a separate West Coast FMP. The paper summarized numerous activities at the national and international levels affecting HMS fisheries based on the West Coast. NMFS argued that the regional councils should play an active role in planning U.S. participation in future internationally managed HMS fisheries, and that the Pacific Council has unique capabilities for reaching the diverse fishing industry of the West Coast and involving them in the development of management policy. At that meeting, the Pacific Council established an HMS Policy Committee to address HMS issues and coordinate with the other councils. At the November 1997 meeting, the Council appointed a representative to attend meetings of the IATTC and MHLC and recommended establishment of an intercouncil coordinating committee. In June 1998, the Council appointed members to a West Coast HMS

¹ Under the Magnuson-Stevens Act, for fisheries under the authority of more than one council, the Secretary of Commerce may designate one council to prepare the plan or may require the plan be prepared jointly by the concerned councils. In the latter case, the plan must be approved by a majority of the voting members of each council.

Advisory Subpanel comprised of representatives of constituent groups.

In September 1998, representatives of the three Pacific area councils and NMFS met to discuss collaboration in HMS management. The NMFS Southwest Region presented a "straw man" approach for coordinated management. The objectives of this approach were:

- to achieve effective conservation and management of HMS fisheries throughout the EEZ and adjacent waters to the extent practicable consistent with the Magnuson-Stevens Act and other applicable law, including international agreements;
- to ensure comprehensive collection of comparable and compatible data throughout the range of U.S. HMS fisheries;
- to ensure the ability to take action on a timely basis as the need arises; and
- to ensure that those who would be affected by management have ample notice of prospective action and opportunity to advise the decision makers about their interests and needs.

Under this approach, the existing Western Pacific Council FMP would serve as the foundation for the comprehensive plan. It would be amended to include, among other things, framework management procedures for the Pacific Council. Each council would manage its respective fisheries independently, except when an action might affect the other council. In the latter case, both councils would vote. If there were disagreement, the councils would ask the Regional Administrator of NMFS to mediate the issue.

The Western Pacific Council did not support the collaborative approach proposed by NMFS, because it believed that joint actions would increase the work load, increase costs, delay implementation of regulations, and weaken the authority of the Western Pacific Council.

In June 1999, the Pacific Council voted to begin development of an FMP for HMS fisheries. The Council preferred that some form of comprehensive FMP be developed with all three councils involved and wrote the other two councils inviting their participation. While the Council recognized the difficulties associated with joint FMPs, it was optimistic that framework procedures and operational mechanisms could be developed to allow either independent or joint council actions as necessary and appropriate to achieve FMP objectives. While the North Pacific Council expressed support for a joint FMP, the Western Pacific Council stated that it was not inclined to participate at that time. The Pacific Council decided to begin development of a separate FMP for West Coast-based HMS fisheries, holding open the alternative of a comprehensive FMP in the future should the Western Pacific decide to participate.

In March 2001, NMFS wrote the Council to provide updated information on recent domestic HMS fishery management issues that had a bearing on the development of the FMP. NMFS Regional Administrator Rebecca Lent stated:

When the decision was made to develop the FMP, there was no clear and pressing need for consideration of management measures that would immediately go into effect. It was envisioned that the FMP could include some reporting requirements and perhaps some changes in permit requirements, and it would almost certainly establish framework procedures for implementing regulations in the future if new information or conditions warranted it. The FMP also could conceivably incorporate under Magnuson-Stevens Act authority a variety of regulations currently in effect under other Federal law or State laws and regulations. However, the legal and programmatic environment for the FMP changed substantially as a result of the following factors:

1. Drift Gillnet Fishery Management - This fishery has been managed under a mix of State laws (time/area closures, limited entry, mesh size, logbooks) and Federal regulations (net depth, pingers, observers) under the Marine Mammal Protection Act. As a result of a new Section 7 consultation under the Endangered Species Act (ESA), NMFS is requiring that new restrictions be imposed on the fishery by August 2001. NMFS will promulgate these regulations by that time under the authority of the ESA. However, I would urge the Council to be sure that the draft FMP, when cleared for public review and comment, include an alternative under which the drift gillnet fishery would be managed through the FMP rather than under the anticipated mix of State laws and regulations and Federal regulations under the MMPA and ESA. Consolidating the management program under a single authority should greatly simplify the ability of fishers and managers to adjust to changing conditions in the future.

In addition, the changes being required under the ESA will likely make it very difficult for some fishers to maintain profitable operations. This adds to the feeling on the fleet's part that there should be some form of relief, and a proposal has been made to allow the vessels to fish with longline gear subject to a variety of restrictions, possibly including an experimental fishery process. This is a very contentious proposal, but the drift net fleet owners definitely want the Council to address it in the FMP process. I would strongly encourage that the plan include a full evaluation of the pros and cons of allowing longline fishing in the EEZ so that the final decision can be based on that evaluation.

- 2. Hawaii Longline Fishery Restrictions As a result of court actions, a number of restrictive regulations have been promulgated for the Hawaii-based longline fishery. In addition, NMFS prepared and distributed for public comment and hearings a Draft Environmental Impact Statement (DEIS) that reviewed the history and performance of that fishery and analyzed several alternatives for management of the fishery. I believe the Council has received a copy of that DEIS. While final action has not vet been taken, the preferred alternative would further constrain the fishery, including prohibiting a fishing strategy that targets swordfish and setting time/area closures for the fishery. NMFS also is completing a Section 7 consultation to determine if the fishery jeopardizes the continued existence of any species of sea turtle and if conditions should be set for the fishery to ensure that there will be no jeopardy and to mitigate or reduce the potential for interactions. NMFS recognizes that longline fishing in the EEZ, or on the high seas seaward of the EEZ, off the West Coast might not have the exact same impacts on fish and protected species as longlining out of Hawaii. However, NMFS also believes it would be inappropriate to allow fishing by vessels out of the West Coast in times and areas that would be closed to vessels out of Hawaii or using strategies that would not be available to Hawaii-based vessels until further information is available to indicate that the impacts would be different. At the least, the draft FMP should include an alternative that would establish the same measures for West Coast-based longliners as for Hawaii-based longliners. This also would include provisions to minimize interactions with seabirds and to authorize the Regional Administrator to require that observer accommodations be made and to require the use of automated vessel monitoring system units at vessel expense.
- 3. U.S.-Canada Albacore Treaty During the scoping process for the FMP, there was sufficient force of recommendations from the public that the Council established a control date for possible use in setting up a limited entry program in the future. Most of the interest came from the troll albacore fishery which is concerned that further restrictions in other fisheries (especially groundfish) might result in vessels shifting into the albacore fishery, possibly adversely affecting present participants and exacerbating marketing problems that have sometimes occurred when catches are too high and markets are flooded with landings. Also of concern was that additional effort could result in lower catch rates for historic participants. A more recent concern, however, is that there has been a dramatic increase in the participation of Canadian vessels in U.S. waters under the Treaty, so much so that the Western Fishboat Owners Association has promoted suspension of the Treaty unless the Canadians agree to some limit on their vessels' fishing in U.S. waters. We have now scheduled a negotiating session with Canadian authorities April 10-11, 2001, in Seattle, to discuss changes in Annex A to the Treaty under which there would be a process for annually

determining fleet or fishing limits and to discuss potential limits in 2001.

In discussing the matter with NOAA General Counsel and industry, we have identified a broader issue. That is, there is no statute to implement the Albacore Treaty; thus there is no statute authorizing NMFS (or anyone else) to issue regulations to carry out the Treaty. Before we can propose legislation, however, we need to consider and agree on how the FMP and Treaty interrelate. We need to consider what kinds of measures would best be handled by different agencies and through different procedures. We will be discussing with industry and General Counsel the manner in which different possible future fishery management measures might be carried out under the FMP or under the Albacore Treaty, or even under laws implementing other future international management agreements (e.g., IATTC). For example, if there were a total allowable catch of north Pacific albacore with an allocation to the U.S., the internal allocation between sectors could be done through the Council as with Pacific halibut; or it could be done by the Secretary of Commerce in consultation with the Council and the member States.

The consequence of these conditions or actions is that the Council needed to address immediate HMS fishery management regulation issues rather than to prepare only a framework plan. The Council agreed that it might not be sufficient to simply leave in place existing state or federal regulations (under other authorities) or simply defer to state regulations.

1.6 Management Context

[1.6 Management Context]

1.6.1 Inter-American Tropical Tuna Commission (IATTC)

[1.6.1 Inter-American Tropical Tuna Commission (IATTC)]

The U.S. is a member of the IATTC, which was established in 1950. Pursuant to the Tuna Conventions Act, NMFS promulgates regulations to carry out IATTC recommendations that have been approved by the Department of State. NMFS has implemented procedural regulations by which to announce IATTC quotas and associated management measures (e.g., incidental catch allowances when directed fishery quotas have been reached). Other IATTC recommendations take longer to implement through full rule-making procedures, including provision for a public hearing, under the Tuna Conventions Act. While the IATTC Convention does not specify the geographic boundaries of the eastern Pacific Ocean, under regulations at 50 CFR Part 300, Subpart C, NMFS has defined the "Convention Area" to consist of the waters bounded by the coast of the Americas, the 40° N and 40° S parallels, and the 150° W meridian.

Historically, the IATTC focused almost exclusively on tropical tuna species (and especially yellowfin tuna) taken in purse seine, baitboat and longline fisheries. Stock assessments are conducted regularly on tropical tunas and occasionally on albacore and northern bluefin tuna and striped marlin. The species under IATTC purview include all HMS in the Convention Area, and the scope of interest of the IATTC has expanded in recent years to include conservation measures to address additional species (e.g., bigeye tuna), fleet capacity (with focus on the purse seine sector), bycatch concerns in purse seine and longline sectors, the use of fish aggregating devices, and compliance.

In the past several years, NMFS has finalized regulations to carry out IATTC recommendations of special interest to this FMP. First, a regulation was implemented to collect vessel information for a regional register of all vessels that have harvested HMS in the IATTC Convention Area. The vessel register is intended to assist the IATTC in monitoring the international fisheries and supporting efforts to enhance compliance with IATTC conservation measures. The register will likely also prove very useful to the Council in its monitoring of West Coast-based HMS fisheries.

Second, a regulation was implemented to carry out a pilot bycatch reduction program. Under this program, purse seine vessels are required to retain and land all tuna brought on board the vessel, while releasing safely to the extent practicable all non-tuna species brought on board and taking special measures to minimize harm to any sea turtles caught in the purse seine. This approach was undertaken to deal with bycatch concerns. It is hoped that the full retention requirement will encourage the development of gear or techniques that will reduce the amount of low-value tuna (especially small yellowfin and bigeye tuna) brought on board so that the vessels will not be economically disadvantaged by the full retention program. This pilot program is to run through 2004, at which point IATTC will evaluate the effects and effectiveness of the program.

The regulations currently implementing this convention also require that U.S. purse seine vessel operators maintain logbooks of catch and effort and to make them available to U.S. enforcement and fishery officials for inspection. If IATTC logbooks are maintained and submitted to IATTC, then the federal reporting requirement is met.

In addition, at its 2002 meeting, the IATTC went one step further and adopted a recommendation to use the vessel register as the authoritative source of identified purse seine vessels qualified to fish for tuna in the Convention Area in the future. NMFS will be required to promulgate regulations to implement this measure if the Department of State approves it.

The IATTC Convention is not entirely consistent with the Magnuson-Stevens Act. The Convention establishes a simple goal of achieving maximum sustainable yields from the tuna stocks and not optimum yield from the complex of HMS species in the Convention Area. It is only in the Convention Area that regulations to implement IATTC recommendations generally apply; NMFS has not attempted to apply IATTC recommendations beyond these waters. Further, the Tuna Conventions Act does not provide authority to manage U.S. fisheries for tuna in the Convention Area except as called for by IATTC recommendations approved by the Department of State. However, the IATTC and FMP management programs can support each other. In the future, the FMP could provide a mechanism to implement certain measures agreed to by the IATTC or to ensure that regulations adopted to apply in the Convention Area are complemented if necessary and appropriate by regulations to apply to U.S. vessels fishing the same stocks in waters beyond the Convention Area. The Council HMS management process also can serve to help in formulating or evaluating management recommendations that the U.S. delegation (headed by the Department of State) can take to the IATTC for consideration or possibly to comment formally on IATTC proposals and actions. Any permits and data reporting required by this FMP can aid the U.S. in being responsive to IATTC requests for information. Conversely, data collected or reported under the Tuna Conventions Act can be provided to support implementation of this FMP. It is noted that the Department of State is restructuring its general public advisory committee, and there may be some overlapping interests in both that committee and the Council's HMS advisory subpanel or Council membership.

The International Dolphin Conservation Program Act (IDCPA) was established in 1992 by the Agreement on the Conservation of Dolphins and was revised and extended in 1999 by the Agreement on the International Dolphin Conservation Program. The IATTC provides the secretariat for the Program. The objectives of the Program are: 1) to progressively reduce incidental dolphin mortalities in the purse-seine fisheries in the Agreement Area to levels approaching zero, by setting annual limits; 2) to seek ecologically sound means of harvesting large yellowfin tuna not in association with dolphins; and 3) to ensure the long term sustainability of tuna and other species and to avoid, reduce and minimize bycatch and discards of juvenile tunas and nontarget species. The bycatch provisions referred to above are consistent with the IDCPA.

1.6.2 U.S.-Canada Albacore Treaty

[1.6.2 U.S.-Canada Albacore Treaty]

In 1981, the United States and Canada entered into a treaty regarding fishing for albacore tuna in the eastern Pacific. Under the treaty, U.S. albacore vessels are authorized to fish for albacore in waters under the jurisdiction of Canada and more than 12 miles from the baseline from which the territorial sea is measured and to use certain port facilities in Canada. Albacore may be landed in that port for sale, export, or transshipment back to the U.S. Similarly, Canadian vessels are authorized to fish in waters under U.S. jurisdiction more than 12 miles from the baseline from which the territorial sea is measured and to use certain U.S. ports to obtain supplies and other services. Albacore may be landed in those ports for sale, export, or transshipment back to Canada. The parties annually exchange lists of vessels that may fish in the other nation's zone, though these lists are not binding (that is, a vessel on a list is not obliged to fish in the other nation's waters). Logbooks of catch and effort are to be maintained, and the nations are to exchange data on the fisheries. There is no legislation to implement the Treaty.

The implementation of the treaty has been sporadic. Vessel lists have been exchanged, but there have not been regular exchanges of data, nor has there been an effective monitoring program to determine the level of fishing by each nation's vessels under the treaty at the time of plan adoption. In recent years, there has been much more fishing by Canadian vessels in U.S. waters than fishing by U.S. vessels in Canadian waters. In fact, in 2000, the level of fishing by Canadian vessels and the consequent crowding on the grounds resulted in calls by some in the U.S. troll industry to convene a meeting to discuss the treaty with Canadian officials. Such a meeting was held in November 2000. There was agreement on a number of immediate steps, including a need for cooperative efforts to establish a better data collection and exchange program and action to establish "check-in, check-out" procedures so that the level of fishing in each zone by the vessels of the other nation can be monitored effectively. There also was general agreement that future meetings would be necessary to consider negotiation of amendments to the treaty to address the U.S. troll industry concerns as well as to ensure full exchange of information about management problems and possible solutions. Both nations are developing management programs for albacore fisheries and both parties recognize that effective albacore conservation will require international cooperation, whether through the IATTC, the MHLC WCPFC (see Section 1.6.3), or some other mechanism.

There have since been were three negotiating sessions (April and June 2001 and April 2002), and agreement was reached at the last session on changes in the Treaty. Under that agreement, limits on reciprocal fishing would be implemented and there would be a gradual decrease over three years in the allowable foreign fishing by vessels of one party in the waters of the other party. Specifically, beginning in 2003 2004 (assuming that legislation—is enacted and regulations are implemented), there would be a three-year regime for reciprocally limiting effort by U.S. and Canadian troll albacore fishing vessels' activities in each other's waters. Canadian effort would be limited in terms of numbers of vessels; U.S. effort would be limited in terms of vessel months. This is intended to provide relatively equal fishing opportunity. The limits would gradually be reduced over the 3-year period, though the agreement provides some flexibility to carry over "unused" effort from one year to the next. The target for implementation is the 2003 season, pending (a) legislation by Congress to authorize U.S. regulations to limit the U.S. fishery and (b) NMFS rule making for procedures to monitor entry and exit of vessels against the limits each year so that, if a limit is reached, the fishery would be "closed" in a timely manner.

The limits would be as follows:

Year Canadian boats in the U.S EEZ

U.S. effort in Canadian EEZ

2003	170 vessels	680 vessel-months
2004	140 vessels	560 vessel-months
2005	125 vessels	500 vessel-months

After the third year, the Parties can extend the agreement for one year or more, but if no agreement is reached, then a default of 75% of the third year would be implemented. Further meetings of the Parties and industries will be necessary to develop and implement effective reporting and monitoring mechanisms to ensure that fishing remains within the limits.

1.6.3 Central and Western Pacific Convention Fisheries Commission

The FMP could provide a mechanism for implementation of U.S. responsibilities under an international agreement to conserve central and western Pacific HMS. The U.S. participated in negotiation of and signed the new international agreement developed through the Multi-Lateral High Level Conference for Conservation and Management of Tuna and Tuna-Like Species of the Central and Western Pacific (MHLC). This effort was undertaken to develop an international arrangement to achieve long term conservation and management of HMS in the central and western Pacific. The Convention is subject to ratification, acceptance or approval of the signatories before it goes into effect. Some major participating nations have not yet signed the agreement. While there are many specific points that the final agreement did not definitively resolve, it seems to be recognized that overall catch limits will be necessary to guard against overfishing. It also is likely that the initial focus will be on conservation of tropical tunas (skipjack, yellowfin, bigeye). The international Convention on the Conservation and Management of Highly Migratory Fish Stocks in the Western and Central Pacific Ocean entered into force on April 19, 2004. The Convention establishes a Commission for the Conservation and Management of Highly Migratory Fish Stocks in the Western and Central Pacific Ocean, now more commonly referred to as the Western and Central Pacific Fishery Commission (WCPFC). A noteworthy aspect of the Convention is the fact that it will exercise management control into the high seas zones outside national EEZs in contrast to some other regional fishery management organizations. While West Coast interests may seem only peripherally involved, it should be noted that there is will be a "northern panel" that may make recommendations for management of such species as swordfish, albacore, and bluefin, all of which are of interest to West Coast fisheries. It will be important for the WCPFC MHLC arrangement to coordinate with the Inter-American Tropical Tuna Commission on stocks that occur in waters of both entities' purview. It-is-already expected that scientists from both areas will frequently meet and will develop protocols for exchanging information and collaborating on stock and fishery assessments for shared stocks.

1.6.4 United Nations Agreements

The FMP may provide a mechanism for implementing U.S. responsibilities under the United Nations Agreement on the Conservation and Management of Straddling Fish Stocks and Highly Migratory Fish Stocks (known as the UNIA) under the Law of the Sea Treaty. The UNIA interprets the duty of nations to cooperate in conservation and management of fishery resources. Measures adopted in the EEZ of a coastal state and by any international arrangement for HMS in the region should be compatible. A coastal state should not adopt measures that would undermine the effectiveness of regional measures to achieve conservation of the stocks. In the case of the Pacific Council, for example, while the UNIA does not dictate how management of HMS fisheries in the U.S. EEZ should be carried out, the UNIA requires that EEZ management be compatible with management under any international arrangement (such as the IATTC, for species that are under IATTC conservation measures). The UNIA is now in force as the requisite number of nations has ratified it.

The U.S. also has participated in deliberations and decisions of the Food and Agriculture Organization of the United Nations (FAO) that have implications for HMS management under the FMP. The Committee on Fisheries of FAO has agreed to international plans of action dealing with shark conservation, seabird interactions with longline gear, and fishing capacity. In turn, the United States has developed national plans of action (NPOAs) to carry out the objectives of the international plans of action. The FMP can provide a mechanism for considering and implementing specific actions that support these national plans of action. In fact, the seabird avoidance measures proposed in this FMP are consistent with the seabird NPOA.

1.6.5 High Seas Fishing Compliance Act (HSFCA)

The FMP also may provide an implementing mechanism for the U.N. Agreement to Promote Compliance with International Conservation and Management Measures by Fishing Vessels on the High Seas, which was adopted by the U.N. Food and Agriculture Organization (FAO) in November 1993. It establishes the responsibility of each nation for the actions of vessels fishing under that nation's flag on the high seas. The agreement requires that vessels have specific authorization from their flag nation to participate in high seas fishing. Further, nations must maintain a registry of authorized vessels, ensure that those vessels are marked for identification according to international standards, and ensure that they report sufficient information on their fishing activities. The High Seas Fishing Compliance Act (HSFCA) is the domestic legislation enacted in 1995 to provide authority to the Secretary of Commerce to implement this FAO Agreement.

NMFS has implemented regulations requiring U.S. vessel operators fishing on the high seas to maintain and submit records of catch and effort on their high seas fishing activities. The reporting requirement would be met if a vessel operator is reporting in compliance with regulations under another federal statute (e.g., MSFCMA requirements). Thus, longline vessel operators fishing outside the EEZ, but based on the West Coast, must maintain and file the new federal logbook, and West Coast albacore trollers must maintain and file a troll logbook. NMFS provides the required forms or logbooks. Fishermen are not required to report catch and effort within the EEZ under this requirement, although NMFS has asked that all activity be recorded. The FMP can supersede the HSFCA reporting requirements and thus provide a mechanism to harmonize eastern and western Pacific fishery reporting and monitoring mechanisms.

1.6.6 Western Pacific Pelagics FMP

Initial FMP

The initial Western Pacific FMP was adopted in 1987 and included initial estimates of maximum sustainable yield (MSY) for the stocks and set optimum yield (OY) for these fisheries in the EEZ. The regulations applied to domestic and foreign fishing for billfishes, wahoo, mahimahi, and oceanic sharks. Among the original regulations were a prohibition on drift gillnet fishing within the region's EEZ and provisions for experimental fishing permits. The FMP prohibited foreign longline vessels from fishing within certain areas of the EEZ. Additional areas up to 150 nm from Guam and the main Hawaiian Islands and up to 100 nm from the Northwestern Hawaiian Islands may be closed to foreign longline vessels if their fishing activity is causing adverse impacts on domestic fishery performance, excessive waste of catch, excessive enforcement costs, or adverse effects on stocks. No legal foreign longline fishing has occurred under the FMP.

The initial FMP defined optimum yield as the amount of each species in the management unit that will be caught by domestic and foreign vessels fishing in the EEZ in accordance with the measures in the FMP. At that time, the principal concern was regulation of the foreign longline fishery in the EEZ to ensure that foreign catches of billfish, mahimahi, wahoo, and oceanic sharks would not adversely affect domestic commercial and recreational fisheries for these species.

The initial FMP specified domestic annual harvest and total allowable level of foreign fishing in non-numeric

terms, i.e. the amount of fish that could be caught while fishing in accordance with the management measures in the FMP. The FMP also addressed joint venture processing for billfish and other non-tuna species by stating that practically all fish caught be vessels in the EEZ are landed in a whole or dressed state without processing, and processors handle whatever processing that is performed; thus, there is no allowance for joint venture processing.

The FMP has subsequently been amended numerous times to revise definitions, establish a limited entry program for the Hawaii domestic longline fishery, establish a variety of additional management measures, address protected species interactions, and address overfishing. (These amendments may be accessed at http://www.wpcouncil.org/pelagic.htm.)

Amendment 1

The FMP was first amended on 29 June 1991. Amendment 1 included: (a) a measurable definition of recruitment overfishing for billfishes, mahimahi, wahoo, and ocean sharks; (b) a revised definition of OY; and (c) a revised set of objectives to bring the FMP objectives into accord with the definitions of overfishing and the revised definition of OY.

Amendment 2

The second amendment to the Western Pacific FMP, implemented on 31 May 1991, made permanent several regulations for domestic longline vessels first established by emergency interim rules. These regulations require longline vessels to have federal permits and maintain federal fishing logbooks. The regulations also authorized the placement of observers on longline vessels intending to fish within 50 nm "study areas" around certain areas in the Northwest Hawaiian Islands, to document the level of interaction with protected species. The existing observer requirement was nullified by Amendment 3.

Amendment 3

The third amendment to the Western Pacific FMP, implemented on 18 October 1991, made permanent previous emergency actions to establish a protected species zone in the Northwest Hawaiian Islands, in which pelagic longline fishing is prohibited. The zone was created to protect endangered Hawaiian monk seals. This action effectively abrogated the regulations for the placement of observers in the 50 nautical mile study areas created by Amendment 2. However, Amendment 3 includes framework provisions allowing the NMFS Regional Administrator, in consultation with the Western Pacific Regional Fishery Management Council, to modify conservation and management measures in response to changes in the fishery or new information on protected species. In September 1991, the Council requested the RA implement through this framework procedure a mandatory observer program for the longline fishery throughout its range to collect more information on longline turtle interactions.

Amendment 4

The fourth amendment to the Western Pacific FMP, implemented on 16 October 1991, extended previous emergency interim rules that were implemented to arrest the rapid growth of the Hawaii based longline fishery. Amendment 4 established a moratorium on new participants from entering the Hawaii fishery for a total of three years, including the six months of the emergency actions, with limited exceptions for persons who had made certain financial commitments, and for participants in the lobster fishery. A longline vessel fishing in the Hawaii EEZ or using the EEZ with pelagic species on board, or landing pelagic fishing in Hawaii, must have a limited entry permit. A one time transfer of this limited entry permit was allowed during the three year moratorium. The Council halted the expansion of the fishery to provide a period of stability during which data could be collected and analyzed to assess the impacts of increased longline effort. The

moratorium expired on 22 April 1994.

Amendment 5

The fifth amendment to the Western Pacific FMP, implemented on 4 March 1992, closed certain areas around the main Hawaiian Islands and Guam to pelagic longline fishing. This action was intended to prevent gear conflicts and vessel safety issues arising from interactions between longliners and smaller fishing boats. Amendment 5 also provided a framework mechanism to modify the area closures if new information indicates that a change is necessary to meet the objectives of the FMP. A seasonal reduction in the size of the closure was implemented on 6 October 1992.

Amendment 6

The sixth amendment to the Western Pacific FMP, effective 27 October 1992, was adopted in response to an amendment to the MSFCMA to include all tuna species as fish under U.S. management authority. Amendment 6 included tuna and related species of the genera Allothunnus spp., Auxis spp., Euthynnus spp., Gymnosarda spp., Katsuwonus spp., Scomber spp., and Thunnus spp. These genera contain all tuna species caught in the EEZ or by vessels based in the region. Amendment 6 also incorporated a definition of overfishing for tuna and related species that is consistent with that developed for the other management unit species in Amendment 1. The regulations established by Amendment 6 extended all domestic longline restrictions (area closures, no new fishing in the Hawaii EEZ, etc.) to prospective foreign longline vessels. Areas closed to longline fishing were also closed to foreign purse seine and baitboats. Finally, Amendment 6 extended general foreign fishing permit and observer requirements to all foreign pelagic fishing vessels, regardless of their gear type and target species.

Amendment 7

Amendment 7 (January 1994) addressed the concerns regarding the impacts of longline fishing on fish resources, other pelagic fisheries in Hawaii, and protected species. Swordfish is the only stock that the U.S. longline fishery has the potential, if unregulated, to negatively impact on a stock wide basis. Managing the growth of the longline fleet that is permitted to land their catch in Hawaii was considered a prudent measure to address stock conservation concerns, even though much larger distant-water fishing fleets from other nations participate in the same fishery. In addition, Amendment 7 added several pelagic species caught by the longline fishery, including moonfish or opah (Lampris sp.), pomfret (pelagic spp. of family Bramidae), and oilfish or walu (family Gempylidae). Overfishing definitions for these species are also added.

Amendment 7 modified the Pelagics FMP by establishing a new limited entry plan for the longline fishery based in Hawaii. The new program replaced a moratorium on new entry to the longline fishery. The limited entry program and longline area closures address the concerns of catch competition among longliners and commercial and recreational troll/handline fisheries. (The area closures required longline fishers to operate a minimum of 50–75 miles from shore.) The limited entry program also helps retard takes of protected species such as sea birds and turtles.

The specific provisions of the limited entry program are:

Persons eligible for permits were initially those who were longline limited entry permit holders at the end of the moratorium and (a) whose vessels were used to make at least one landing in Hawaii of longline caught fish during the moratorium; or (b) whose vessels were smaller than 40 feet in length, or those people who qualified for or would have qualified for a longline limited entry permit due to eligibility for a limited entry permit for the lobster fishery in the Northwestern Hawaiian Islands (the latter would be exempt from the landing requirement).

December 2006

If an individual or corporation has more than one permit, new permits would be issued to replace each qualifying permit. The former requirement was eliminated for limited entry permit holders to have a separate general longline fishery permit in non-Hawaii areas managed under the Pelagics FMP.

Permits are transferable with or without a vessel, subject to the restriction on vessel upgrading. A vessel owner can upgrade a vessel up to the length of the longest vessel that was active under the moratorium. One intent of these provisions was to give permit holders the ability to obtain vessels large enough to fish beyond the nearshore closed areas and safely reach international waters where swordfish and bluefin tuna are most frequently caught. Limiting the number of longline vessels and restricting upgrades were expected to prevent any adverse impacts on fish stocks, other fisheries, and protected species.

The amendment includes broad framework procedures for the adjustment of management regulations in the event new information on the fisheries and the status of the stocks demonstrates the need for such action. The framework process provides for adjustments in fleet size (upward or downward), catch, and/or effort. Adjustment mechanisms could include, but are not limited to, fractional licensing, consolidation of permits, different types of permits, or individual quotas. The framework procedures include all elements of the limited entry program, as well as area closures and exemption criteria previously covered under framework procedures established by earlier amendments, along with changes in permit conditions and modifications of the reporting and observer requirements for longline vessels. The framework procedures allow adjustments to be made through a single action in the Federal Register, following one or two Council meetings at which the opportunity for public input was provided. The intent is to allow for more rapid adjustment, when necessary, since an amendment to the FMP would not be required for most actions.

Longliners holding a Hawaii limited entry permit would be required to have only one federal permit to fish throughout the Western Pacific region.

The NMFS Southwest Regional Administrator is allowed to charge fees to cover the costs of administering limited entry permits.

Domestic longliners without Hawaii limited entry permits are allowed to transit the EEZ or enter Hawaii ports to re-provision, but are prohibited from offloading their catch. This port call privilege, formerly granted to foreign longliners, was unavailable to U.S. vessels during the moratorium.

The amendment is complemented by provisions that will be implemented under framework procedures already in the FMP, to authorize the NMFS Southwest Regional Administrator to place observers aboard permitted longline vessels, and to implement a requirement for longliners to carry an electronic vessel monitoring system. In September 1993, the Western Pacific Regional Fishery Management Council requested the RA to establish a mandatory observer program for the longline fishery and to implement a vessel monitoring system through the framework provisions of Amendments 3 and 4, respectively.

Amendment 7 also modified the definition of OY to clarify that OY encompasses fishing by all vessels to the extent regulated by the FMP.

Protected Marine Resources and Longline Fishery Interactions

Twelve federally protected marine animals are known to have interactions with Hawaii-based longline vessels within or beyond the EEZ surrounding the Hawaiian archipelago. (1) Marine Mammals: Hawaiian monk seal (Monachus schauinslandi) - endangered; Humpback whale (Megaptera novaeangliae) - endangered; False killer whale (Pseudorca crassidens) - protected; Dolphin spp. - protected. (2) Sea Turtles: Green turtles (Chelonia mydas) - threatened; leatherback turtle (Dermochleys coriacea) - endangered; Olive ridley turtle (Lepidochlys olivacea) - endangered; Loggerhead turtle (Caretta caretta) - threatened; Hawksbill turtle

(*Eretmochelys imbricata*) - endangered. (3) Sea Birds: Laysan albatross (*Phoebastria immutabilis*) - protected; Black-footed albatross (*P. nigripes*) - protected; Short-tailed albatross (*P. albatrus*) - endangered; Booby (*Sula sp.*) - protected.

Species in the Management Unit

The Western Pacific FMP, as amended through Amendment 7, includes the following fish species:

mahimahi (dolphinfish) *Coryphaena spp.*marlin and spearfish *Makaira spp.*

Tetrapturus spp.

oceanic sharks family Alopiidae

family Carcharhinidae family Lamnidae family Sphyrnidae

sailfish Istiophorus spp. swordfish Xiphias sp. tuna and related spp. Allothunnus sp.

Auxis spp.
Euthynnus spp.
Gymnosarda sp.
Katsuwonus sp.
Scomber spp.
Thunnus spp.

wahoo Acanthocybium sp.
moonfish (opah) Lampris sp.
pomfret family Bramidae
oilfish (walu) family Gempylidae

Longline Fishery Restrictions to Protect Sea Turtles and Seabirds as of 2003

On December 27,1999 (64 FR 72290), NMFS issued, under the authority of the Magnuson-Stevens Act, an emergency interim rule, effective for 180 days, closing certain waters to fishing by the Hawaii based longline fishery. The intent was to reduce adverse impacts to sea turtles resulting from the fishery while NMFS prepared a comprehensive EIS for the FMP. The objective was to have appropriate time and area closures based upon the greatest benefit to sea turtles while considering the costs to the longline fishery. Subsequently, NMFS issued a proposed rule (65 FR 8107, February 17, 2000), requiring possession and use of line clippers and dip nets aboard vessels registered for use under a Hawaii longline limited access permit. Line clippers and dip nets were to be used to disengage sea turtles hooked or entangled by longline fishing gear. The rule required specific methods for handling, resuscitating, and releasing sea turtles. The final rule was published on March 28, 2000 (65 FR 16346). The December 27, 1999, emergency interim rule was extended on June 19, 2000 (65 FR 37917). The temporary area closure was maintained until December 23, 2000, or until new time and area closures, as imposed by the Court, were implemented by NMFS.

On July 5, 2000 (65 FR 41424), NMFS issued a proposed rule to require Hawaii-permitted operators to use two or more of six specific bird mitigation techniques when fishing with pelagic longline gear north of 25° N latitude; annually attend a protected species workshop conducted by NMFS; and release all hooked or entangled sea birds in a manner that maximizes their post-release survival. The rule was intended to reduce fishery impacts on black-footed and Laysan albatrosses that are accidentally hooked or entangled and killed by Hawaii pelagic longliners during the setting and hauling of longline gear. The rule was also expected to

reduce the potential for interactions between pelagic longline fishing vessels and endangered short-tailed albatrosses, which are known to occasionally visit the Northwestern Hawaiian Islands.

On August 16, 2000 (65 FR 49968), NMFS published a notice of an August 4, 2000, order of the United States District Court for the District of Hawaii (65 FR 49968), which amended the Court's earlier Orders Of Injunction. The order would remain in effect until NMFS completed an EIS by April 1, 2001, analyzing the effect of fishing activities regulated under the Western Pacific Pelagics FMP. Under the order, certain areas were closed year-round to fishing by vessels engaged in the Hawaii-based pelagic longline fishery and other areas are seasonally closed. In certain areas, limitations were placed on fishing effort and 100 percent observer coverage was required. In the remaining area, fishing for swordfish was prohibited, observer coverage had to be increased to 10 percent by September 21, 2000, and to 20 percent by November 2, 2000, and vessel operators were required to submit written reports to NMFS within 5 days of returning to port of any swordfish taken during that trip. NMFS had be make observer reports available to the court by the first of each month, continue to require Hawaii longline vessels to carry and use NMFS-approved line clippers and dip nets, and continue its research into the effects of several different gear modifications to reduce or eliminate the incidental catch of sea turtles. On August 25, 2000 (65 FR 51992), NMFS published an emergency interim rule replacing the previous emergency rule and implemented the court's August 4th order. On November 3, 2000 (65 FR 66186), NMFS published changes to the emergency interim rule restricting fishing for swordfish in a specific area, established requirements for setting longline gear, and prohibited light sticks. On February 22, 2001 (66 FR 11120), NMFS published an extension to the emergency rule. On March 19, 2001 (66 FR 15358), NMFS published an emergency interim rule that closed the longline fishery during a specific period and clarified closure requirements. On April 19, 2001 (66 FR 20134), NMFS published a notice that announced the terms of the March 30, 2001, order of the court, which modified the previous order of August 4, 2000. The order restricted the Hawaii-based longline fishery based on the preferred alternative of the Final FEIS, which had been completed according to the court's order.

On June 12, 2001 (50 CFR Part 660, 66 FR 31561), NMFS issued an emergency interim rule, effective for 180 days, applicable to vessels registered for use under a Hawaii longline limited access permit. The rule: prohibits the targeting of swordfish north of the equator by Hawaii longline vessels; prohibits longline fishing by Hawaii longline vessels in waters south of the Hawaiian Islands (from 15° N latitude to the equator, and from 145° W longitude to 180° longitude) during the months of April and May; allows re-registration of vessels to Hawaii longline limited access permits only in October; imposes additional sea turtle handling and resuscitation measures; and requires all Hawaii longline vessel operators to attend an annual protected species workshop. This rule implements the order issued on March 30, 2001, by the court and supersedes the court's order of August 4, 2000, and the rule supersedes the emergency rules published on August 25, 2000; November 3, 2000; February 22, 2001; and March 19, 2001. Other parts of this emergency interim rule implement the terms and conditions contained in the November 28, 2000, Biological Opinion (BO) issued by the U.S. Fish and Wildlife Service on the effects of the Hawaii-based longline fishery on the endangered short-tailed albatross. To protect albatrosses, thawed, blue-dyed bait and practicing strategic discard of offal are required while fishing north of 23° N latitude. Observer coverage of 20% also is required. The rule is effective through December 10, 2001. On December 10, 2001 (66 FR 63631), the emergency rule was extended to June 8, 2002. This emergency rule also established basket-style longline gear as approved gear for the fishery.

On April 5, 2002 (67 FR 16323), NMFS published an emergency interim rule, also effective until June 8, 2002, which prohibits longline fishing north of 26° N latitude, and prohibits the retention or landing of more than 10 swordfish per trip by Hawaii longline vessels that fish north of the equator.

On April 29, 2002 (67 FR 20945), NMFS published a proposed rule establishing sea turtle take mitigation measures in the Hawaii-based longline fishery. The regulations would implement gear specifications for longline gear, prohibit targeting swordfish north of the equator, prohibit landing or possessing more than 10

swordfish per trip by longline vessels fishing north of the equator, establish a closed area during April and May south of Hawaii between the equator and 15° N latitude, and require all longline vessel operators to attend a protected species workshop annually. This rule would implement the reasonable and prudent measures of the March 29, 2001, biological opinion issued by NMFS under the Endangered Species Act. This proposed rule contains the 10 swordfish possession restriction that appears in the April 5, 2002, emergency interim rule mentioned above, but does not propose prohibiting longline fishing north of 26° N latitude.

On May 6, 2002 (67 FR 30346), NMFS published a proposed rule that would establish permit and reporting requirements for any U.S. fishing vessel that uses troll or handline fishing gear to harvest pelagic management unit species in waters around certain U.S. possessions in the western Pacific, referred to as Pacific Remote Island Areas.

On May 14, 2002 (67 FR 34408), NMFS published a final rule governing seabird mitigation measures in the Hawaii-based longline fishery. The regulations require fishermen to use line-setting machines and thawed blue-dyed bait and strategic offal discards during setting and hauling of longline gear. This rule codifies the terms and conditions of a biological opinion issued by the U.S. Fish and Wildlife Service on November 28, 2000, to protect the endangered short-tailed albatross. The rule also implements measures recommended by the Western Pacific Council in a proposed rule published on July 5, 2000 (mentioned above).

1.6.7 Relationship to Existing Fishery Management

As indicated in Section 1.6.6, the FMP will provide a basis for harmonizing management of fisheries by U.S. vessels that fish in both the western and eastern Pacific. However, in addition, the FMP can be a mechanism for consolidating federal marine resources management responsibilities under a single set of rules. For example, the drift gillnet fishery is currently subject to controls under California law and regulations and under Marine Mammal Protection Act (MMPA) and Endangered Species Act (ESA) regulations. To obtain the complete set of regulations, a fisher would have to go to three sources. Under the FMP, additional regulations would be implemented under Magnuson-Stevens Act authority. It would be reasonable to seek an approach under which at the least, all federal regulations could be found in one place and under a single statutory authority. If the MMPA and ESA regulations were essentially integrated into the FMP process, then this could be accomplished. This would be consistent with the provision of the Magnuson-Stevens Act that a FMP must be consistent with other applicable law. It also would be consistent with the ESA mandate to use all available authorities to further the purposes of that law. Further, by incorporating these regulations into the FMP process, the Council and NMFS would effectively provide an open and continuing process for considering the possible need for changes in those regulations as conditions change or new information becomes available. Under this approach, fishery participants might find it easier to understand what is required and why.

1.6.8 Treaty Indian Fishing Rights

Legal Considerations

Treaties between the United States and numerous Pacific Northwest Indian tribes reserve to these tribes the right of taking fish at usual and accustomed grounds and stations ("u & a grounds") in common with all citizens of the United States. See U.S. v. Washington, 384 F. Supp. 312, 349-350 (W.D. Wash. 1974).

The National Marine Fisheries Service recognizes four tribes as having u & a grounds in the marine areas managed by this FMP: the Makah, Hoh, and Quileute tribes, and the Quinault Indian Nation. The Makah Tribe is a party to the Treaty of Neah Bay, Jan. 31, 1855, 12 Stat. 939. See 384 F. Supp. at 349, 363. The Hoh and Quileute tribes and the Quinault Indian Nation are successors in interest to tribes that signed the

HMS FMP Amendment 1 22 December 2006

Treaty with the Quinault, et al. (Treaty of Olympia), July 1, 1855, 12 Stat. 971. See 384 F. Supp. at 349, 359 (Hoh), 371 (Quileute), 374 (Quinault). The tribes' u&a grounds do not vary by species of fish. U.S. v. Washington, 157 F. 3d 630, 645 (9th Cir. 1998).

The treaty fishing right is generally described as the opportunity to take a fair share of the fish, which is interpreted as up to 50 percent of the harvestable surplus of fish that pass through the tribes' u&a grounds. Washington v. Washington State Commercial Passenger Fishing Vessel Association, 443 U.S. 658, 685-687 (1979) (salmon); U.S. v. Washington, 459 F. Supp. 1020, 1065 (1978) (herring); Makah v. Brown, No. C85-160R, and U.S. v. Washington, Civil No. 9213 - Phase I, Subproceeding No. 92-1 (W.D. Wash., Order on Five Motions Relating to Treaty Halibut Fishing, at 6, Dec. 29, 1993) (halibut); U.S. v. Washington, 873 F. Supp. 1422, 1445 and n. 30 (W.D. Wash. 1994), aff'd in part and rev'd in part, 157 F. 3d 630, 651-652 (9th Cir. 1998), cert. denied, 119 S.Ct. 1376 (1999) (shellfish); U.S. v. Washington, Subproceeding 96-2 (Order Granting Makah's Motion for Summary Judgment, etc. at 4, November 5, 1996) (Pacific whiting). The court applied the conservation necessity principle to federal determinations of harvestable surplus in Makah v. Brown, No. C85-160R/ United States v. Washington, Civil No. 9213 - Phase I, Subproceeding No. 92-1, Order on Five Motions Relating to Treaty Halibut Fishing, at 6-7, (W.D. Wash. Dec. 29, 1993); Midwater Trawlers Co-op. v. Department of Commerce, 282 F.3d 710, 718-719 (9th Cir. 2002).

The treaty right was originally adjudicated with respect to salmon and steelhead. However, it is now recognized as applying to all species of fish and shellfish within the tribes' u&a grounds. U.S. v. Washington, 873 F.Supp. 1422, 1430, aff'd 157 F. 3d 630, 644-645 (9th Cir. 1998), cert. denied, 119 S.Ct. 1376; Midwater Trawlers Co-op. v. Department of Commerce, 282 F.3d 710, 717 (9th Cir. 2002) ["The term 'fish' as used in the Stevens Treaties encompassed all species of fish, without exclusion and without requiring specific proof. (citations omitted)"]

The original 1974 District Court decision in U.S. v. Washington specifically references a Makah tuna (albacore) vessel:

There are presently eight [Makah] boats of commercial size fishing on the high seas. Three of these boats are gill netting in the Strait of Juan de Fuca, four are trolling, and one is tuna fishing. The commercial boats are thirty-six feet in length except that the tuna boat is fifty-four feet in length. (citation omitted) These boats were obtained by the tribe using its resources to acquire the boats and are managed by a tribal corporation. (citation omitted) These commercial boats go as far as fifty miles out to sea, east to Puget Sound and south to Westport and the Columbia River. (citation omitted)

U.S. v. Washington, 384 F.Supp. 312, 364-365 (W.D. Wash. 1974).

The National Marine Fisheries Service recognizes the areas set forth in the regulations cited below as marine u&a grounds of the four Washington coastal tribes. The Makah u&a grounds were adjudicated in U.S. v. Washington, 626 F.Supp. 1405, 1466 (W.D. Wash. 1985), aff'd 730 F.2d 1314 (9th Cir. 1984); see also Makah Indian Tribe v. Verity, 910 F.2d 555, 556 (9th Cir. 1990); Midwater Trawlers Co-op. v. Department of Commerce, 282 F.3d 710, 718 (9th Cir. 2002). The u&a grounds of the Quileute, Hoh, and Quinault tribes have been recognized administratively by NMFS. See, e.g., 67 Fed. Reg. 30616, 30624 (May 7, 2002) (u&a grounds for salmon); 50 C.F.R. 660.324(c) (u&a grounds for groundfish); 50 C.F.R. 300.64(i) (u&a grounds for halibut). The u&a grounds recognized by NMFS may be revised as ordered by a federal court.

The legal principles described above support the conclusion that treaty Indian fishing rights apply to highly migratory species that pass through the coastal tribes' ocean u&a grounds. The quantity of this right has not yet been determined or adjudicated.

Prospective Tribal Fisheries for HMS at the Time of FMP Adoption

Three Makah boats are presently reported to fish for albacore. They fish mostly beyond the EEZ, but sometimes within the EEZ. Landings are either in Ilwaco, Washington, or in Canada pursuant to the "Treaty Between the Government of the United States of America and the Government of Canada on Pacific Coast Albacore Tuna Vessels and Port Privileges (1981)." One Makah fisherman is currently planning to fish for thresher shark. In addition, two Quinault boats and one Quileute boat plan to fish for HMS. Currently there is no regulatory impediment to the tribes' pursuit of HMS fisheries. However, it is possible that specific treaty Indian allocations may be necessary in the future. To anticipate this eventuality, and to establish an orderly process for implementing treaty fisheries, this FMP authorizes adoption of procedures to accommodate treaty fishing rights in the implementing regulations (see Chapter 8).

1.6.9 Other International Entities

Standing Committee on Tuna and Billfish (SCTB)

The SCTB evolved from a committee of international scientists charged with review of the work of the Offshore Fisheries Program of the Secretariat of the Pacific Community (SPC; formerly the South Pacific Commission) to a more general committee with the following terms of reference:

- Coordinate fisheries data collection, compilation and dissemination according to agreed principles and procedures;
- Review research on the biology, ecology, environment and fisheries for tuna and associated species in the western and central Pacific Ocean:
- Identify research needs and provide a means of coordination, including the fostering of collaborative research, to most efficiently and effectively meet those needs;
- Review information pertaining to the status of stocks of tunas and associated species in the western and central Pacific Ocean, and to produce statements on stock status where appropriate; and
- Provide opinion on various scientific issues related to data, research and stock assessment of western and central Pacific Ocean tuna fisheries.

Participation on the SCTB is open to scientists and others with an interest in the tuna fisheries of the western and central Pacific Ocean. The participation of scientists from coastal states and territories of the region, scientists from countries whose vessels fish in the region, and scientists from international tuna fishery management organizations is encouraged.

The 1999 annual meeting of the SCTB included 81 participants from American Samoa, Australia, Canada, Cook Islands, Federated States of Micronesia, Fiji, French Polynesia, Japan, Kiribati, Korea, Nauru, New Caledonia, New Zealand, Niue, Northern Mariana Islands, Palau, Papua New Guinea, Philippines, Samoa, Taiwan, Tonga, Tuvalu, USA, Vanuatu, Wallis & Fortuna, Forum Fisheries Agency, Inter-American Tropical Tuna Commission, and the SPC.

To perform its functions the SCTB formed a Statistics Working Group, and various species research groups which include skipjack, yellowfin, bigeye and albacore, and a research group for billfish and bycatch species.

Reports and information are available from the Secretariat of the Pacific Community, Noumea, New Caledonia.

Interim Scientific Committee (ISC)

HMS FMP Amendment 1 24 December 2006

The ISC evolved through a series of consultations between the U.S. and Japan with a twofold purpose:

- To enhance scientific research and cooperation for conservation and rational utilization of the species of tuna and tuna-like fishes which inhabit the north Pacific Ocean during a part or all of their life cycle; and
- To establish the scientific groundwork, if at some point in the future, it is decided to create a multilateral regime for the conservation and rational utilization of these species in this region.

The ISC membership can include coastal states/economies of the region and states/economies with vessels fishing for these species in the region. Observer participants include relevant intergovernmental fishery organizations, relevant intergovernmental marine science organizations and other entities with vessels fishing for these species in the region. Current membership includes Canada, Chinese-Taipei, Japan, Korea, Mexico, People's Republic of China, U.S., IATTC and SPC.

The functions of the ISC are to:

- 1. Regularly assess and analyze fishery and other relevant information concerning the species covered;
- 2. Prepare a report on its findings or conclusions on the status of such species such as trends in population abundance of such species, developments in fisheries, and conservation needs;
- 3. Strive to adopt reports and findings by consensus of all Members, however, it is not necessary that consensus is achieved on all matters, and reports and findings may reflect options and differing views when a consensus has not been achieved;
- 4. Formulate proposals for conduct of and, to the extent possible, coordinate international and national programs of research addressing such species; and
- 5. Consider any other matters, as appropriate, at the request of one of the members.

Species currently considered by the ISC include swordfish, bigeye tuna, northern bluefin tuna, yellowfin tuna, blue and striped marlins, and north Pacific albacore. Additional species such as sharks, wahoo, and sailfish may be considered at a later date.

2.0 MANAGEMENT PHILOSOPHY

2.1 Management Philosophy and Approach

[8.1 Management Philosophy and Approach]

Highly migratory species are wide-ranging, likely to be fished by multi-national fleets beyond U.S. waters, have productivity potentials ranging from very low to very high, and can seldom be directly surveyed for abundance. Their management usually requires international cooperation, for which there must be active U.S. participation at international forums. The management should be precautionary and multidimensional in approach.

Precautionary management should be the guiding theme in managing HMS species. It is called for by National Standard 1 of the Magnuson-Stevens Act, FAO's Code of Conduct for Responsible Fisheries, the United Nations' "UNIA" or "Highly Migratory Species and Straddling Stocks" Agreement, and regional agreements, such as MHLC. Precautionary management is proactive, i.e., it seeks to minimize the likelihood of attaining the overfished condition by accounting for uncertainties and by establishing preventive procedures. Other aspects of this concept are discussed in Sections 4.1–4.6. Precautionary management of HMS species should include:

- 1. <u>Consideration of the biological limitations of species</u>. Due to different and unique life histories, HMS species have differing vulnerabilities to exploitation that require differing management. For example, most tunas are wide-ranging and productive while many sharks, with delayed sexual maturity and low fecundity, are not. Precautionary quotas may be more appropriate for vulnerable species, as maintenance of healthy levels of their reproductive potential is more the concern than is maximization of yields.
- 2. <u>Control of the growth rate of fisheries</u>. Rapidly expanding fisheries are likely to overshoot management goals, both biological and economic. Uncontrolled growth can produce excess fishing capacity that is difficult to withdraw. The lower the productivity of a species, the greater the need for this control.

Multidimensional management, within the context of the above two precautionary concepts, refers to methods that are complementary and which are often applied in combination in actual management. There are at least four methods:

- 1. <u>Management by Catch and Effort Limits</u>. The limits for this traditional approach should be determined with express consideration of species' life histories and productivity potentials and applied within the context of control rules (Section 4.2). These limitations should also extend to controlling the rate of fishery expansions (#2 above).
- 2. <u>Management by protecting reproductive potential</u>. Season and/or area closures should be considered for times and places occupied by significant portions of populations that are reproducing females, especially for low-productivity species.
- 3. <u>Management by Limiting Access</u>. To prevent rapid increase in fishing effort, excess fishing capacity, and boom-bust exploitation, and to promote stable and long-term fishing investment and thereby incentives for resource conservation, limited entry systems should be considered.
- 4. <u>Management by Limiting Bycatch</u>. Under the Magnuson-Stevens Act, bycatch must be minimized and avoided to the extent practicable. Increased utilization to reduce bycatch discards can be promoted, but with the productivity potentials of the species involved considered. Incentives should be provided to promote gears with low bycatch.

Whatever the method or approach, specific management actions in this plan are to be in accordance with a control rule (Sections 4.2–4.4), which focuses on biomass relative to that for MSY (the B/B_{MSY} ratio) and on biomass relative to MSST (the B/B_{MSST} ratio - for the overfished condition). Thus in managing to maintain MSY, specific corrective action is not mandatory unless biomass giving B_{MSST} , or the overfished ratio, is reached. If MSY is exceeded, managers must bear in mind that MSY and other reference points refer to the equilibrium or long- term average stock condition, and that any year's catch can be above or below the target level depending on variations in stock availability or stock size as affected by recruitment. It is for this reason that the overfished state is specified as biomass reduced to B_{MSST} (not B_{MSY}), and not simply catch being greater than MSY. Moreover, when MSY is a proxy estimate, managers need to recognize its interim nature. There will be uncertainty in all cases, so quotas or harvest guidelines must be developed with care.

2.2 Management Goals and Objectives

[8.3.3 Management Goals and Objectives]

The preceding approaches for managing the management unit species of this plan are to be implemented by specific proposed management actions and alternatives that are described in-<u>Chapter 6</u>. The general goals and objectives of this FMP are listed below to provide context for these various actions and alternatives. They are not listed in order of priority:

- 1. Promote and actively contribute to international efforts for the long-term conservation and sustainable use of highly migratory species fisheries that are utilized by West Coast-based fishers, while recognizing these fishery resources contribute to the food supply, economy, and health of the nation.
- 2. Provide a long-term, stable supply of high-quality, locally caught fish to the public.
- 3. Minimize economic waste and adverse impacts on fishing communities to the extent practicable when adopting conservation and management measures.
- 4. Provide viable and diverse commercial fisheries and recreational fishing opportunity for highly migratory species based in ports in the area of the Pacific Council's jurisdiction, and give due consideration for traditional participants in the fisheries.
- 5. Implement harvest strategies which achieve optimum yield for long-term sustainable harvest levels.
- 6. Provide foundation to support the State Department in cooperative international management of highly migratory species fisheries.
- 7. Promote inter-regional collaboration in management of fisheries for species which occur in the Pacific Council's managed area and other Councils' areas.
- 8. Minimize inconsistencies among federal and state regulations for highly migratory species fisheries.
- 9. Minimize bycatch and avoid discard and implement measures to adequately account for total bycatch and discard mortalities.
- 10. Prevent overfishing and rebuild overfished stocks, working with international organizations as necessary.
- 11. Acquire biological information and develop a long-term research program.
- 12. Promote effective monitoring and enforcement.

- 13. Minimize gear conflicts.
- 14. Maintain, restore, or enhance the current quantity and productive capacity of habitats to increase fishery productivity for the benefit of the resource and commercial and recreational fisheries for highly migratory species.
- 15. Establish procedures to facilitate rapid implementation of future management actions, as necessary.
- 16. Promote outreach and education efforts to inform the general public about how West Coast HMS fisheries are managed and the importance of these fisheries to fishers, local fishing communities, and consumers.
- 17. Manage the fisheries to prevent adverse effects on any protected species covered by MMPA and MBTA and promote the recovery of any species listed under the ESA to the extent practicable.
- 18. Allocate harvest fairly and equitably among commercial, recreational and charter fisheries for HMS, if allocation becomes necessary.

2.3 Unilateral Management, Harvest Guidelines and Quotas, and Overfishing

[8.2 Unilateral Management, Harvest Guidelines and Quotas, and Overfishing]

2.3.1 Unilateral Management

For most management unit species in this FMP, U.S. harvest by West Coast-based vessels represents only a small fraction of total fishing mortality out of the overall range of the species, and any unilateral action, such as a reduction in the U.S. West Coast harvest or effort, would not likely have a significant biological effect on the stock. However, as discussed in the section on overfishing (see "overfishing" below), U.S. law requires unilateral action when a stock is determined to be overfished. Furthermore, unilateral management of U.S. vessels may also be appropriate under some circumstances apart from overfishing. This is particularly true for vulnerable stocks, defined, in part, as stocks that will require more than ten years to recover from depletion (see Section 4.1). Circumstances where unilateral management may be appropriate, not necessarily because a stock is overfished, include, but are not limited to, the following situations:

- 1. Where a stock is regionally distributed, and a significant portion of the regional distribution is subject to harvest by U.S. West Coast fisheries;
- 2. Where the ESA, the MMPA, or the MBTA mandate that a species be protected in both United States' and international waters; or
- 3. Where unilateral action is needed to address domestic issues such as local depletion, protection for essential fish habitat in United States' waters, bycatch reduction, catch allocations, or conflicts among user groups.

2.3.2 Precautionary harvest guidelines and guotas

A quota is a specified numerical harvest objective, the attainment (or expected attainment) of which causes closure of the fishery for that species or species group. A harvest guideline is a specified numerical harvest objective that is not a quota. Attainment of a harvest guideline does not require closure of a fishery.

HMS FMP Amendment 1 29 December 2006

None of the management unit species that are taken by U.S. West Coast harvesters are overfished, and $n\underline{N}$ o U.S. harvest quotas were are recommended at this the time of FMP adoption. A U.S. harvest guideline (to replace the current PSMFC guideline) is initially recommended for the common thresher shark, since thresher shark is regionally distributed, its population occupies a significant portion of the EEZ every year, and it is harvested by West Coast-based U.S. fishing vessels. A harvest guideline is also recommended for the shortfin make shark because of the stock's vulnerability, and the possible importance of the U.S. West Coast EEZ as nursery habitat. The recommended harvest guidelines for these sharks are given in Chapter 4 and Table 4–3.

2.2.3 Overfishing

Section 304(e) of the Magnuson-Stevens Act, 16 U.S.C. § 1854(e), governs the rebuilding of overfished stocks. At any time, if the Secretary of Commerce (Secretary) determines that a fishery is overfished, the Secretary must immediately notify the Council and request that actions be taken to end overfishing and rebuild the affected stock(s). For those fisheries managed under an FMP or an international agreement, the status is determined using the criteria for overfishing specified in the FMP or the agreement. Once an HMS stock is determined to be overfished, the Council must prepare, within one year, an FMP amendment or proposed regulations to end overfishing and rebuild the affected stock (see Section 4.5).

Because of the widespread distribution of HMS stocks outside the U.S. EEZ, it is recognized that unilateral action by the U.S. will likely provide little or no biological benefit to the stock(s), and that concerted international efforts will be required in order to achieve rebuilding. Therefore, if NMFS notifies the Council that a stock managed under an international agreement is overfished or is approaching a condition of being overfished, the Council may, in connection with preparing a rebuilding plan pursuant to the Magnuson-Stevens Act at 16 U.S.C. §1854(e) and 50 C.F.R. 600.310(e), provide analysis and documentation to NMFS and the Department of State supporting its recommendation for action under the international agreement to end or prevent overfishing. It is expected that the Department of State and U.S. delegation, in coordination with NMFS, will consider the Council's recommendation in developing U.S. positions for presentation to the international body, and will keep the Council informed of actions by the international body to end or prevent overfishing. These actions will be taken into account by the Council in completing its rebuilding plan, and in developing its recommendation to NMFS as to what additional U.S. regulations, if any, may be necessary to end or prevent overfishing. The Council's rebuilding plan will reflect traditional participation in the fishery, relative to other nations, by fishers of the United States, consistent with Section 304(e)(4)(C) of the Magnuson-Stevens Act, 16 U.S.C. §1854(e)(4)(C).

2.4 Fixed Elements of the Fishery Management Plan

[8.3 Fixed Elements of the Fishery Management Plan]

Fixed elements are the long-standing elements of a fishery management program that direct how it is applied and for what purpose. FMP amendments are required when fixed elements of the FMP are changed, as well as for major or controversial actions outside the scope of the original FMP.

Examples of fixed element actions that would require an FMP amendment include:

- changes to management objectives;
- changes to the species in the management unit (actively managed species);
- changes to the control rules (definition of overfishing);
- amendments to any procedures required by the FMP;

•	implementation of limited entry programs. This FMP does not propose a federal limited entry
	program for any HMS fishery at this time. The Council adopted a control date of March 9, 2000 for
	commercial and party/charter fisheries for HMS, in anticipation that a limited access program may be
	needed in the near future. Meanwhile, existing state limited entry programs for HMS fisheries will
	remain in effect when the FMP is implemented; and

•	allowing a longline fisher	y in the EEZ (other than through approved	l activities under an EFP)

3.0 SPECIES IN THE MANAGEMENT UNIT

[8.3.1 Species in the Management Unit]

Numerous species are caught in HMS fisheries. Those to be actively managed are the Management Unit Species (MUS), for which the alternatives are as listed below (see Chapter 3, Section 3.1.1 for more detail on these alternatives). Other species, caught incidentally to targeted species, will be monitored.

[3.1 Species Addressed by the FMP]

HMS fishing gears catch an assortment of tunas, billfish, sharks and other fishes, and some protected species as well. Important species, which meet certain criteria described below, are designated as management unit species, that is, they are subject to active management by the FMP. The management unit species are addressed in Section 3.1.1 and the alternative options considered are listed in Table 3-1.

In addition to management unit species, over fifty other fish species are caught. It is recommended that data be collected for these and any others caught by HMS gears to assess the amount and type of bycatch as required by the Magnuson-Stevens Act. Table 3-2 identifies which species are 1) proposed for inclusion in the management unit, 2) recommended for monitoring, 3) covered by other Pacific FMPs, 4) considered for 'Prohibited' designation, 5) caught outside the EEZ on the high seas by West Coast based HMS vessels, 6) classified as 'Incidental' (retained or recorded as being landed), and 7) known to be discarded dead or released alive at sea. The list was compiled after reviewing analyses of PacFIN landings (D. Dealy, pers. comm. 1/01, NMFS, SWFSC, La Jolla, CA), catch and bycatch data from the NMFS Driftnet Observer Program, and various literature sources such as Au (1991); Hanan et al. (1993); Holts et al. (1998); and Vojkovich and Barsky (1998).

Species included for monitoring purposes are discussed in Section 3.2. One or more of these species could be added to the management unit by action of the Council. This requires a plan amendment. Bycatch is addressed in Chapter 5 and in Chapters 8 and 9, sections 8.4.4 and 9.2.4.4, respectively.

A few species are designated by this FMP as prohibited because of their special status. These species, if intercepted, must be released immediately, unless there are other provisions for their disposition, or unless permits are held for their capture. Prohibited species are addressed in Section 3.3, Chapter 8 section 8.4.7, and Chapter 9 section 9.2.4.7.

Protected species caught incidentally to HMS fisheries include various species of birds, turtles and mammals. Protected species are addressed in Appendix D by fishery, and in Section 6.1.5.

3.1 Management Unit Species (Actively Managed)

[3.1.1 Management Unit Species (Actively Managed)]

The Plan Development Team and the Council examined a number of different criteria and alternatives for species to be included in the management unit. Public testimony covered a wide range of alternatives, from a relatively short list of target species in West Coast HMS fisheries, to a long list of species harvested by HMS fisheries. The Council assumed that species placed in the management unit would be candidates for active management, i.e., the fisheries for these species may need to be regulated by the federal government. The Council also understood that maximum sustainable or optimum yield (bio-analytically-based or proxy) is the basis of management and would have to be specified for each species in the management unit, and that a

definition of overfishing is required. The Council considered various combinations of the following criteria for including species in the management unit, with the stipulation that any species that met the first three criteria would be strongly considered for inclusion:

- 1. the species occurs in the Pacific Council management area
- 2. the species occurs in west coast HMS fisheries
- 3. the species is defined as highly migratory in the Magnuson-Stevens Act or the Law of the Sea Convention
- 4. the species is important (moderate to high value) in the landings or to the fishery
- 5. the species is managed by the Western Pacific Region Council
- 6. sufficient data exists to calculate a bio-analytically based MSY, including a reasonable MSY proxy that is based, e.g., on catches and yields that are stable over time
- 7. the species occurs in fisheries which the Pacific Council wants to actively manage
- 8. the species possesses special biological characteristics (e.g., low productivity)

The Magnuson-Stevens Act defines highly migratory species as tuna species, marlin (*Tetrapturus* spp. and *Makaira* spp.), oceanic sharks, sailfishes (*Istiophorus* spp.) and swordfish (*Xiphias gladius*). The term "tuna species" includes albacore tuna (*Thunnus alalunga*), bigeye tuna (*T. obesus*), bluefin tuna (*T. thynnus* and *T. orientalis*), skipjack tuna (*Katsuwonus pelamis*), and yellowfin tuna (*T. albacares*). The inclusion of these definitions establishes the authority of the Secretary of Commerce to manage directly the above species in the Atlantic Ocean and Gulf of Mexico, without the need for a regional fishery management council FMP.

The United Nations Convention on the Law of the Sea, Annex I, defines "highly migratory species" to include: albacore tuna, bluefin tuna, bigeye tuna, skipjack tuna, yellowfin tuna, blackfin tuna (*Thunnus atlanticus*), little tuna (*Euthynnus alletteratus*; *E. affinis*), southern bluefin tuna (*T. maccoyii*), frigate mackerel (*Auxis thazard*; *A. rochei*), pomfrets (family Bramidae), marlins (*Tetrapturus angustirostris*; *T. belone*; *T. pfluegeri*; *T. albidus*; *T. audax*; *T. georgei*; *Makaira mazara*; *M. indica*; *M. nigricans*), sailfishes (*Istiophorus platypterus*; *I. albicans*), swordfish, sauries (*Scomberesox saurus*; *S. saurus scombroides*; *Cololabis saira*; *C. adocetus*), dorado (*Coryphaena hippurus*; *C. equiselis*), oceanic sharks (*Hexanchus griseus*; *Cetorhinus maximus*; *Rhincodon typus*; family Alopiidae; family Carcharhinidae; family Sphyrnidae; family Lamnidae), cetaceans (family Physeteridae; family Balaenopteridae; family Balaenidae; family Eschrichtiidae; family Monodontidae; family Ziphiidae; family Delphinidae).

Species in the management unit of the Pelagic Fisheries FMP adopted by the Western Pacific Region Fishery Management Council are listed in Section 1.7.6.

[N.B.: Management Unit Species (MUS) Alternatives subsection omitted.]

The preferred action is Alternative 2, which includes dorado (dolphinfish). The preferred management unit includes:

Tunas:

North Pacific albacore (*Thunnus alalunga*) yellowfin tuna (*Thunnus albacares*)

```
bigeye tuna (Thunnus obesus)
skipjack tuna (Katsuwonus pelamis)
northern bluefin tuna (Thunnus orientalis)
Sharks:
common thresher shark (Alopias vulpinus)
pelagic thresher shark (Alopias pelagicus)
bigeye thresher shark (Alopias superciliosus)
shortfin mako or bonito shark (Isurus oxyrinchus)
blue shark (Prionace glauca)
Billfish/Swordfish:
striped marlin (Tetrapturus audax)
swordfish (Xiphias gladius)
Other:
```

dorado or dolphinfish (*Coryphaena hippurus*)

The preferred alternative is intermediate in terms of the number of species subject to active management. It includes more species than Alternatives 1, 3, 4 and 6, but fewer than Alternative 5. The preferred alternative The management unit includes all five species of tuna which are important to commercial and recreational fisheries in the north Pacific (albacore, bluefin) and eastern tropical Pacific (yellowfin, bigeye, skipjack). Striped marlin is included because of its importance to the recreational fishery in California. Swordfish is a major target in commercial drift gillnet, harpoon and longline fisheries, and is pursued by anglers. Blue shark is an abundant bycatch species in drift gillnet and longline fisheries. It has been the target of some directed shark fisheries in the past, and currently is caught by anglers. Common thresher shark and shortfin mako shark are important species in the drift gillnet fishery and also are targeted by recreational fishers. Bigeye and pelagic thresher sharks are landed by the drift gillnet fishery but in small amounts compared to common thresher and mako sharks. They are included in the management unit preferred alternative largely because of concern that they have poor resilience to fishing. Dorado is an important component of the suite of species targeted by recreational fishers, especially in southern California.

The species are to be managed aiming for consistency in both regional and international management. Since the MUS tunas and billfishes are fished ocean-wide and are already assessed or reviewed regularly at international forums, the Council's main task would be to ensure that their local management is neither inconsistent with, nor is abrogated by, international management. The more regionally distributed sharks not currently under international management require more direct, regional or local assessments of stock status and possibly regional management (common thresher and shortfin make sharks). Where production potentials cannot be estimated accurately (e.g., because only small fractions of the stocks are taken), the species, as MUS, will still be regularly reviewed under Council guidance (e.g., pelagic and bigeye thresher sharks; dorado).

3.2 Species Included in the FMP for Monitoring Purposes

[3.1.2 Species Included in the FMP for Monitoring Purposes]

The criteria for species included in the FMP for monitoring purposes are:

- species having a record of being caught in an HMS fishery
- not covered by another FMP or state management regime, or

• of special concern (e.g., elasmobranchs, which have relatively low productivity).

These species (see Table 3-2), which often comprise a fishery's bycatch, should be monitored on a consistent and routine basis to the extent practicable. Sampling periodicity and coverage fraction will depend upon the take rates of the species that are of most concern. This monitoring is needed to evaluate the impact of HMS fisheries on incidental and bycatch species (as well as MUS), and to track the effectiveness of bycatch reduction methods (see Section 6.1.3). Monitored species other than the MUS and prohibited species (see below and Section 6.1.6) are:

Sharks and Rays

Blue shark (Prionace glauca)

Whale shark (Rincodon typus)

Prickly shark (*Echinorrihinus cookie*)

Salmon shark (Lamma ditropis)

<u>Leopard shark (Triakis semifasciata)</u>

Hammerhead sharks (Sphyrnidae)

Soupfin shark (Galeorhinus galeus)

Silky shark (Carcharhinus falciformis)

Oceanic whitetip shark (*C. longimanus*)

Blacktip shark (C. limbatus)

Dusky shark (C. obscurus)

Sixgill shark (*Hexanchus griseus*)

Spiny dogfish (Squalus acanthias)

Pelagic stingray (Dasyatis violacea)

Manta/Mobula rays (Mobulidae)

Bat ray (*Myliobatis californica*)

Tunas and Mackerels

Black skipjack (Euthynnus lineatus)

Pacific bonito (Sarda chiliensis)

Wahoo (Acathocybium solandri)

Bullet mackerel (tuna) (Auxis rochei)

Frigate mackerel (tuna) (A. thazard)

Pacific mackerel (Scomber japonicus)

Billfishes and Swordfish

Blue marlin (*Makaira nigricans*)

Black marlin (M. indica)

Pacific sailfish (Istophorus platypterus)

Shortbill spearfish (*T. angustirostris*)

Jacks, Barracudas, and Pomfrets

Pacific moonfish (Selene peruviana)

Yellowtail (Seriola lalandi)

Jack mackerel (Trachurus symmetricus)

Rainbow runner (*Elegatis bipinnulata*)

Pacific pomfret (Brama japonica)

California barracuda (Sphyraena argentea)

Other Fishes

Pacific whiting (Merluccius productus)

Sebastes spp.

Lingcod (Ophiodon elongates)

Pacific saury (Cololabis saira)

Common mola (Mola mola)

Louvar (*Luvarus imperialis*)

Oarfish (*Regalecus glesne*)

Lancetfishes (Alepisauridae)

Triggerfishes (Balistidae)

Sablefish (*Anoplopoma fimbria*)

Escolar (Lepidocybium flavobrunneum)

Oilfish (*Ruvettus pretiosus*)

Opah (Lampris guttatus)

White seabass (Atractoscion noblis)

Northern anchovy (Engraulis mordax)

Pacific sardine (Sardinops sagax)

California sheephead (Semicossyphys pulcher)

As outlined in Section 4.3 of this draft FMP, each year, e.g., in March, the HMS Management Team will deliver one combined SAFE report for all species in this FMP to the Council. The SAFE report will follow the guidelines specified in National Standard 2 (of 10) and will be used by the Council and NMFS to develop and evaluate regulatory adjustments under the framework procedure or the FMP amendment process.—This information It will document significant trends or changes in monitored species over time, and assess the relative success of existing state and federal fishery management programs. The SAFE report will also make recommendations to the Council concerning bycatch and incidental catch.

3.3 Prohibited Species

[3.1.3 Prohibited Species]

A few species are considered for inclusion under the category Prohibited Species in this Plan (Table 3-2). In general, prohibited species must be released immediately if caught, unless other provisions for their disposition are established, including for scientific study. Striped marlin, now allowed for sport-only and not commercial fishing by California, is prohibited by specific allocation and is discussed separately in Section 6.2.4. Pacific halibut and salmon are managed separately from this Plan, but are important in some HMS fisheries and so are provided for here with respect to how they can be caught. Species recommended for pProhibited species status in HMS fisheries are:

Great white shark (*Carcharodon carcharias*)
Basking shark (*Cetorhinus maximus*)
mega mouth shark (*Megachasma pelagio*)
Pacific halibut (*Hippoglossus stenolepis*)
Pink salmon (*Onchorhynchus gorbuscha*)
Chinook salmon (*O. tshawytscha*)
Chum salmon (*O. keta*)
Sockeye salmon (*O. nerka*)

Coho salmon (O. kisutch)

[N.B.: Detailed descriptions of these species included in Section 3.1.3 of the FMP/FEIS are omitted.]

4.0 PREVENTING OVERFISHING AND ACHIEVING OPTIMUM YIELD

[8.3.2 Control Rule]

The concepts of control rules and status determination criteria for management are described in detail in Chapter 3, section 3.2.1, and the default and alternative management control rules proposed to be adopted for this FMP, are is discussed below in section 3.2.3. Control rules for managing MUS are required under the Magnuson-Stevens Act.

4.1 Control Rules and Preventing Overfishing

[3.2 Overfishing Criteria]

These criteria are guideposts for managing exploited stocks and require being able to determine and monitor the effects of fishing. But such effects are not always clear, e.g., catch per unit of effort trends may not only reflect the abundance of HMS, but also how fishing success is affected by schooling or wide-ranging behaviors, fishing efficiency, and environmental effects on the availability of species. Estimated population status of management unit species is discussed in Section 4.8 and summarized in Tables 4–4 and 4–5. The SAFE Report (see Section 4.3), produced annually, provides periodic updates to the information found in this FMP.

Many of the more productive species support large and widespread international fisheries that are best managed cooperatively with other nations. In particular, rebuilding programs, required unilaterally by the Magnuson-Stevens Act for overfished stocks, would be ineffective without international cooperation, especially if domestic catches are only small fractions of the stock-wide harvest (see Table 4–5 for West Coast catch fractions). For such species, regional remedial actions must be concurrent with recommendations at international forums for cooperative action (see Section 4.5 on stock rebuilding).

Still other HMS species possess life histories characterized by low productivity, thus supporting smaller fisheries that tend to be more regional than international. They have more localized distributions and life stage needs, often within the EEZ. Not only are they more easily overfished, but recovery takes longer, i.e., the species are less resilient to overfishing. Their management should be more conservative, and may require strong regional leadership.

Managing conservatively means being precautionary, especially when there are large uncertainties in how a stock is being affected by fishing. Besides lowering the threshold for taking remedial action, it could mean preventing rapid growth of fisheries to prevent overshooting of management goals, or taking steps to protect the reproductive potential of stocks.

[3.2.1 Control Rules for Management]

The goal of the Magnuson-Stevens Act, as amended by the Sustainable Fisheries Act of 1996, is to ensure the long term sustainability of fisheries and fish stocks by halting or preventing overfishing and by rebuilding overfished stocks. The Act requires developing fishery management plans for exploited species of U.S. seas including shelf, anadromous, and highly migratory species whose ranges extend beyond the EEZ. By its National Standard 1, optimum yield is the ultimate goal for each fishery.

National Standard Guidelines, as required by the Magnuson-Stevens Act and published in the *Federal Register* (*Code of Federal Regulations, 50 CFR §600, 305 et. seq.*) were developed to assist implementing the Act and introduced the terms "Control Rule" and "Status Determination Criteria" (SDC) relative to the requirements of National Standard 1 (NS 1). The control rule specifies how a fishery is to be managed

depending upon stock status relative to the SDCs, which are biological benchmarks or thresholds. There are two SDCs: the Maximum Fishing Mortality Threshold (MFMT) and the Minimum Stock Size Threshold (MSST). By control rule definition, overfishing occurs when fishing mortality F is greater than the MFMT mortality. Similarly, a stock is overfished when its size falls below the MSST stock biomass. The Magnuson-Stevens Act (§304,e) requires NMFS to notify Congress when the stock is approaching the overfished condition (i.e., if there is overfishing and the stock is expected to be overfished within two years) and when it is overfished. Fishery managers must then take appropriate remedial action: in the case of approach to being overfished, harvest rates must be reduced below MFMT; in the case of being overfished, a rebuilding plan must be prepared within one year to rebuild the stock. The rebuilding plan must bring the stock back to the level producing maximum (or optimal) sustainable yield within a specified time period. The Guidelines call for precautionary management, i.e., use of conservative control rules with remedial action to begin even if the overfishing/overfished status cannot be established with certainty.

4.1.1 Default Control Rules

[3.2.2 Default Control Rules]

The general model for a control rule is the default **Maximum Sustainable Yield Control Rule** suggested in the Technical Guidance by Restrepo et al. (1998), and it is the model for this FMP. This control rule is a procedure for maintaining MSY, and is like that being considered by the Western Pacific Region Fishery Management Council. It is illustrated schematically in Figure 4–1, where the x and y axes are in relative measure, the biomass and fishing mortality ratios B/B_{MSY} and F/F_{MSY} , respectively. Here, the **MFMT mortality threshold** is the ratio $F_{MFMT}/F_{MSY} = 1.0$; it is the mortality threshold for all stock levels above the MSST threshold (described below). With this MFMT ceiling emplaced, a stock would not be reduced to levels any lower than B_{MSY} that produces MSY (on average). It is to be noted, however, that the Technical Guidance for precautionary compliance with NS 1 (Restrepo, *et al.* 1998) allows that MFMT can be occasionally and temporarily exceeded at some level of probability that depends upon the variability of fishing mortality. The **MSST biomass threshold**, the minimum biomass at which recovery measures are to begin, is the ratio B_{MSST}/B_{MSY} . It specifies a lower biomass level that allows remedial action not to be triggered each time B drops below B_{MSY} , simply from natural variation. In terms of B_{MSY} , the recommended level of B_{MSST} is:

 $B_{MSST} = (1-M)B_{MSY}$ when M (natural mortality) ≤ 0.5 , and

 $B_{MSST} = 0.5 B_{MSY}$ when M > 0.5

(i.e., whichever is greater). B_{MSST} must not be less than $B_{MIN} = 0.5 B_{MSY}$ and should allow recovery back to B_{MSY} within 10 years when F is reduced to zero (to the extent possible).

An example of an **Optimum Yield (OY) Control Rule** is also shown in Figure 4–1, it being the Restrepo et al. (1998) recommended, precautionary default of 0.75MFMT of the MSY control rule (the lower dashed horizontal and slope line). This rule is for maintaining OY, which is defined as MSY reduced by relevant socioeconomic factors, ecological considerations, and fishery-biological constraints so as to provide the greatest long-term benefits to the Nation. Simulation studies have indicated that management according to the OY default rule will often allow biomasses ($\mathbf{B_{OY}}$) to be maintained at about 1.25 $\mathbf{B_{MSY}}$ (as shown), with yields of about 95% of MSY. Like for MSST of the MSY Control Rule, there is a **Minimum Biomass Flag (\mathbf{B_{FLAG}})** for the OY Control Rule equal to (1-M) $\mathbf{B_{OY}}$ or 0.5 $\mathbf{B_{OY}}$ (whichever is greater)(Boggs et al. 2000). $\mathbf{B_{FLAG}}$, which would then be equivalent to 1.25($\mathbf{B_{MSST}}/\mathbf{B_{MSY}}$), serves as a warning call to halt biomass reduction that would jeopardize obtaining OY on average.

The OY control rule has a more conservative range of restraints that may be appropriate for more vulnerable

species. The more vulnerable a species is to being overfished, the more conservative should management be. And since the maximum value of OY is MSY, then the more should the catch ratio OY/MSY be reduced from unity (while B_{OY}/B_{MSY} is increased from unity).

These control rules involve the concept of target and limit reference points. It can be seen that B_{MSY} and B_{OY} are target reference points for the long term management goals of MSY or OY. But B_{MSST} and B_{FLAG} are limit thresholds for the respective control rules that should not be exceeded, or exceeded only at some level of probability. A stock that is reduced below those biomass limits would normally require remedial action, because the target goals would then be jeopardized. Similarly, F_{OY} is a target reference point. However, F_{MSY} could be a target reference point or a limit threshold; it could be the target point for the MSY control rule or it could be the limit threshold for the OY control rule. If $B < B_{FLAG}$ is expected with the latter rule, remedial action may be recommended even though the stock could still be far above B_{MSST} .

4.1.2 Alternative Management Control Rule

[3.2.3 Proposed Management Control Rule]

Default Alternative Rule: Since the management unit species vary from vulnerable to very productive, the following control rule, stated as a default alternative, is recommended: *Adopt the* default MSY control rule applies to for MUS, but additionally, use an alternative OY target control rule is used for "vulnerable" species. (See the specific alternative in Chapter 8 section 8.3.2.)

Vulnerability of species can stem from many reasons, and any species that has been depleted to 50% below B_{MSY} (for the logistic production model, to 25% of unfished level B_0) that is incapable of recovering back to that B_{MSY} level within 10 years (with fishing removed) is to be considered vulnerable in this FMP. The productivities (potential per capita rates of population increase r) of such species would have to be 5% or less per year, assuming recovery time is determined by a linear compensatory increase in r with population decline (logistic model). Only the sharks among the MUS, including common thresher, are likely to have such low rates and long recovery times (see Table 4–1), and they are therefore considered vulnerable by this criterion. Vulnerable OYs are also appropriate for other fish species for other reasons of stock health concern (see bluefin tuna, Section 4.8.1, and striped marlin, Section 4.8.3).

In this FMP, where OY is not determined analytically, an OY proxy is defined according to vulnerability, as follows:

```
OY(proxy) = MSY \text{ or } MSY(proxy) for species not considered vulnerable OY(proxy) = 0.75*(MSY \text{ or } MSY(proxy)) for species considered vulnerable
```

The rationale for the vulnerable species OY follows from the recommended $F_{OY} = 0.75F_{MSY}$ (see Figure 4–1). Then since $MSY = F_{MSY}B_{MSY}$, $OY = 0.75F_{MSY}B_{MSY} = 0.75MSY$ when estimated from the same B_{MSY} biomass.

Since the default alternative rule is defined with MFMT and MSST as ratios relative to MSY (as in Figure 4–1), its resulting generality allows management according to specific criteria even without estimates of the absolute biomass or exploitation status of a stock. This allows all the MUS, diverse with respect to productivity, scientific understanding, and stock status, to be managed by the same rule and in accordance with the requirements of the Magnuson-Stevens Act. This control rule is the most straight-forward of the possible rules discussed by Restrepo et al. (1998) and is the one they recommend. The reduction in fishing mortality it calls for to rebuild depleted populations is intermediate with respect to the degree of depletion that can be remedied at acceptable rates of recovery. It is the same rule being considered for the Western Pacific Region Fishery Management Council's FMP for pelagic fisheries (but with the additional stipulation for

vulnerable species).

4.1.3 Adopted Control Rules

[8.3.2 Control Rule]

This FMP adopts the default MSY (or MSY proxy) control rule (Section 4.4.1), but additionally uses an OY (instead of MSY) target for vulnerable species, as defined and discussed in (Section 4.1.2). Rationale: The default MSY control rule was chosen because it is the standard recommended in technical guidance for implementing National Standard 1 of the Magnuson-Stevens Act, and it is consistent with the WPRFMC's rule for pelagic fisheries. The vulnerable species OY control rule is applied to sharks because of their low productivity, and to bluefin tuna and striped marlin because of uncertainties concerning total catches and stock structures.

To be precautionary, the OY for vulnerable species is set for now at 0.75MSY (from the relationship shown in Figure 4–1). Any harvest guideline for vulnerable species is set equal to that OY.

The status of the MUS in this FMP is discussed in terms of this default control rule in Section 3.3.

4.1.4 Stock Rebuilding

[3.2.4 Stock Rebuilding]

When stock size B falls below its MSST level, F must be reduced below its fishing mortality threshold to allow stock rebuilding at least back to B_{MSY} . The amount of mortality reduction would depend upon the severity of stock depletion below MSST, the stock's capacity to rebound, and the desired recovery time of the stock. In rebuilding according to the default MSY control rule Figure 4–1), F is reduced linearly by the amount that B is determined to be below MSST. After the stock has been rebuilt back to MSST, maintaining F at the MFMT level will allow the stock to continue its increase until at equilibrium at B_{MSY} . With the OY Control Rule, the decrease from F_{OY} is shown beginning at B_{MSY} , rather than at B_{FLAG} , to enable faster rebuilding back to B_{OY} .

Under NMFS's National Standard Guidelines, a number of factors enter into the specification of the time period for rebuilding. The lower limit of the specified time period for rebuilding is determined by the status and biology of the stock or stock complex and its interactions with other components of the marine ecosystem, and is defined as the amount of time that would be required for rebuilding if fishing mortality were eliminated entirely. If the lower limit is less than 10 years, then the specified time period for rebuilding may be adjusted upward to the extent warranted by the needs of fishing communities and recommendations by international organizations in which the United States participates, except that no such upward adjustment can result in the specified time period exceeding 10 years, unless management measures under an international agreement in which the United States participates dictate otherwise. If the lower limit is 10 years or greater, then the specified time period for rebuilding may be adjusted upward to the extent warranted by the needs of fishing communities and recommendations by international organizations in which the United States participates, except that no such upward adjustment can exceed the rebuilding period calculated in the absence of fishing mortality plus one mean generation time or equivalent period based on the species' lifehistory characteristics. Overfishing restrictions and recovery benefits must also be fair and equitable among fishery sectors. Rebuilding of internationally managed fisheries must reflect traditional U.S. participation in those fisheries relative to that of other nations.

Fishery management councils actually have considerable latitude in how they rebuild depleted stocks. The rebuilding rules illustrated in Figure 4–1 and also Figures 4–2 and 4–3 (the F ramps) are examples of just

some of the possible approaches to F-reduction. Actual rebuilding could proceed through a combination of ways, e.g. a series of stepped increases in F or series of increasing catch quotas as the biomass rebuilds back toward B_{MSY} (such quotas can be shown only indirectly in terms of the F and B dimensions of Figure 4–1).

Rebuilding of overfished stocks is a unilateral requirement by the Magnuson-Stevens Act, but, as already noted, internationally fished stocks require cooperative catch reductions among the fishing nations for this rebuilding to be effective. U.S. responsibility in the rebuilding, however, will be greater the more localized the stock and the greater the domestic take of the stock's production (see unilateral/international management, Section 2.2).

In general, rebuilding is to remedy stock depletion, but there can also be rebuilding to remedy **local depletion**. The latter rebuilding could be domestic and unilateral. Local depletion occurs when localized catches are in excess of replacement from local and external (via net immigration) sources of production. As such, it can occur independently of the status of the overall stock. The local depletion of abundance can be stronger than the concurrent stock-wide decrease (Squire and Au 1990). In all cases, the degree and extent of this depletion must be assessed relative to the health of the overall stock and the resiliency of the species.

4.2 Assessment of Stock Status

[3.2.5 Assessment of Stock Status]

National Standard 2 requires using the best scientific information in managing management unit species. This requires periodic updating of stock status for comparing against their control rules. Status updating will be through Stock Assessment and Fishery Evaluation (SAFE) reports (Section 4.3). In the case of species under international management, the control rule approach must be promoted so that status in terms of SDCs (e.g., F/F_{MSY} , B/B_{MSY}) can be described (see also Section 2.1).

The control rule approach implies an ability to determine the level of biomass B relative to its initial level B_0 and (at least conceptually) relative to B_{MSY} , and to determine the level of mortality F relative to some target level like F_{MSY} . Relative biomass level could be estimated by the decline in catch rate (CPUE) or, with sufficient information on stock and recruitment, by percent spawning potential ratio (SPR), or proxies based on SPR, e.g., $B_{50\%}$ or $F_{50\%}$. Non-empirical MSY levels of B or F can be estimated as fractions of B_0 or multiples of M, respectively, e.g., B_{MSY} =0.5B₀ or F_{MSY} =1.0M.

In many cases estimates of MSY or OY themselves are the only information available for management, and the F/F_{MSY} and B/B_{MSY} ratios must be derived from those estimates. This does not abrogate the control rule, because MSY and OY *are* the management goals. Where MSYs have not been determined, average stockwide catch levels over appropriate time periods can be proxies.

Both MSY and OY refer to a species' sustainable catch, stock-wide. For some species there is no stock-wide catch information, and some (e.g., pelagic thresher shark, mako shark, dorado) occur within the management area as the edges of wider distributions, so even their maximum, regional catch levels are unlikely to reflect stock production. While MSYs remain unknown for those species, the local catches can be used to estimate a local or regional level of MSY.

4.3 Stock Assessment and Fishery Evaluation Report

[3.4 Stock Assessment and Fishery Evaluation Report]

National Standard 2 of the Magnuson-Stevens Act requires that the best scientific information available be used in developing FMPs and implementing regulations. For HMS, except dorado and sharks, NMFS and the

HMS FMP Amendment 1 43 December 2006

Pacific Council rely on analyses and assessments adopted by various international bodies (of which U.S. is an active participant), such as the Inter-American Tropical Tuna Commission (IATTC), Interim Scientific Committee for Tuna and Tuna-like Species in the North Pacific (ISC), Standing Committee on Tuna and Billfish (SCTB) and others. For other species such as dorado and sharks, the HMS Management Team and NMFS develops stock and fishery assessments, provides peer reviews and presents the results to the Council. The guidelines for implementation of NS 2 require preparation of an annual Stock Assessment and Fishery Evaluation (SAFE) report. The SAFE report will largely rely on international body assessments, NMFS directed assessments, and any new fishery information. The NS 2 guidelines for a SAFE report, adapted for this FMP, are below.

The SAFE report is a document or set of documents that provides the Council with a summary of information concerning the most recent biological condition of stocks and the marine ecosystems in the management unit and the social and economic condition of the recreational and commercial fishing interests, fishing communities, and the fish processing industries. It summarizes, on a periodic basis, the best available scientific information concerning the past, present, and possible future condition of the stocks, marine ecosystems, and fisheries being managed under federal regulation.

The Secretary of Commerce has the responsibility to assure that a SAFE report or similar document is prepared, reviewed annually, and changed as necessary. The Secretary or Council may utilize any combination of talent from Council, state, Federal, university, or other sources to acquire and analyze data and produce the SAFE report.

The SAFE report provides information to the Council and Southwest Region of NMFS for determining annual harvest levels from each stock, documenting significant trends or changes in the resource, marine ecosystems, and fishery over time, and assessing the relative success of existing state and Federal fishery management programs. Information on bycatch and safety for each fishery should also be summarized. In addition, the SAFE report may be used to update or expand previous environmental and regulatory impact documents, and ecosystem and habitat descriptions.

Each SAFE report must be scientifically based, and cite data sources and interpretations.

Each SAFE report should contain information on which to base harvest specifications.

Each SAFE report should contain a description of the maximum fishing mortality threshold and the minimum stock size threshold for each stock or stock complex, along with information by which the Council may determine:

- Whether overfishing is occurring with respect to any stock or stock complex; if any stock or stock complex is overfished; if the rate or level of fishing mortality applied to any stock or stock complex is approaching the maximum fishing mortality threshold, and if the size of any stock or stock complex is approaching the minimum stock size threshold.
- Any management measures necessary to provide for rebuilding an overfished stock or stock complex (if any) to a level consistent with producing the maximum sustainable yield in such fishery.

Each SAFE report may contain additional economic, social, community, essential fish habitat, and ecological information pertinent to the success of management or the achievement of objectives of each FMP.

Each year, in June and September, the HMS Management Team will deliver one combined SAFE report for all species in this FMP to the Council. The SAFE report will follow the guidelines specified in NS 2 and will be used by the Council and NMFS to develop and evaluate regulatory adjustments under the framework

procedure or the FMP amendment process. This information will provide the basis for determining annual harvest levels from each stock, documenting significant trends or changes in the resource, the bycatch, and the fishery over time, and assessing the relative success of existing state and federal fishery management programs. In addition, the SAFE report will be used to update or expand previous environmental and regulatory impact documents, and ecosystem and habitat descriptions, including EFH. The SAFE report will also make recommendations to the Council on matters concerning bycatch and incidental catch.

4.4 Status of Management Unit Stocks at the Time of FMP Adoption

[3.3 Status of Management Unit Stocks]

The health status of management unit stocks is determined mainly by use of standard stock assessment techniques found in the scientific literature, but also from examination of their fisheries. The conclusions, summarized in Tables 4–2 and 4–3, should be reasonably accurate, but should also to be taken with caution. Assessments of stock status always involve assumptions, use of uncertain parameters, and particular interpretations of fishery statistics. There are no universally-accepted standards by which to determine confidence for particular assessments, and "ground truthing" will probably never be possible for HMS species. Confidence arises mainly from long management experience with ample perspective from long time-series of the fishery trends.

Management will involve comparing a stock's recent catch levels against its target reference levels, in most cases, MSY. These catch guideposts are listed in Table 4–2. For some stocks or populations, a **harvest guideline** is also listed. A harvest guideline if surpassed, calls for review of the stock/population and its fishery. The purpose is to alert the Council to the possibility that catches under its jurisdiction are at or near a particular target level.

Basic life history characteristics and other important stock indicators for HMS MUS are provided in (Table 4– 1) for a comparative overview of the spectrum of productivities, exploitation limitations, and recovery capabilities of those species. The productivity estimate r, the potential, fractional rate of population growth, is central, and is calculated as the rate at which a population, initially at equilibrium with some total mortality, could rebound if the fishing mortality were removed (Smith et al. 1998). These productivities are comparable among species and approximately the productivity at MSY, because for each the total mortality used in the calculation is the same multiple of natural mortality (M) that produces MSY (approximately). The procedure thus standardizes productivity estimates of all the species to that at B_{MSY} . Accuracy depends mainly upon the precision of the age-at-maturity estimate, which is the parameter that drives r (Smith et al. 1998). Uncertainty in r is greater for high productivity species (but they are more accurately aged as they are short-lived), and less for low productivity species (their productivities are less sensitive to age at maturity). The derived statistics of maximum rate of population growth and doubling time are standardized similarly, by assuming a same production function - for simplicity, the logistic model. In Table 4–1 age at maturity, fecundity, M, and maximum age are given for each species, from which are estimated productivity r (at B_{MSY}), maximum annual fractional Population Growth Rate (PGR_{MAX}) (which exploitation should not exceed to prevent population collapse), and the time needed (T_D) for a population to double (recover) after being depleted to $0.5B_{MSY}$ (see Table 4–1 footnotes for details). The productivity parameter r affects growth rate exponentially, so moderate changes in its value have large effects, as reflected in the PGR_{MAX} and T_D statistics. The statistics indicate that the billfishes and tunas (each as populations in their entirety), with r > 0.10, can withstand > 20%exploitation rates (PGR_{MAX} rates) and can recover from depletion within 6 years, while the sharks (similarly considered), with r < 0.07, can withstand no more than 12% exploitation (on average), and their recovery time is 1-2 decades, or more.

The status of management unit species at the time of the adoption of the FMP (2003) is described in Appendix B. Annual SAFE documents provide regular updates on the status of stocks.

4.5 Measures Adopted by the Council to End of Overfishing and Rebuild Overfished Stocks

No MUS are currently overfished. The Council strategy to end overfishing on bigeye tuna is described below.

4.5.1 Bigeye Tuna

Both the Pacific and Western Pacific Fishery Management Councils were notified by letter from NMFS dated December 15, 2004, that the Secretary of Commerce had determined that overfishing of bigeye tuna was occurring Pacific-wide. In response, the Council has articulated a strategy to address overfishing of bigeye tuna in the EPO. Together with action taken by the WPFMC, it is intended to end overfishing of bigeye tuna Pacific-wide. The specific actions to actually end overfishing would have to be developed by multilateral cooperation through appropriate regional fishery management organizations (RFMOs), and, as necessary, domestic regulation. The elements of the Council's strategy are described below.

As part of its strategy the Council recognizes that restrictions applied to a single fishery would be insufficient to curtail fishing mortality to a level not exceeding average MSY (AMSY). Therefore, restrictions on both longline and purse-seine fisheries are necessary to end overfishing.

4.5.1.1 Management Objectives and Measures to Immediately End Overfishing

The Council will transmit recommendations for immediate specified reductions in fishing mortality to NMFS, the Department of State, and the U.S. delegations to Pacific tuna RFMOs. With regard to bigeye tuna in the EPO, the Council will work with the General Advisory Committee, established under the Tuna Conventions Act, and the U.S. Section to the Inter-American Tropical Tuna Commission (IATTC) to establish management goals to guide any necessary reductions in fishery-specific catch/effort in the EPO. To the extent practicable, these goals will be consistent with IATTC staff recommendations.

Based on stock assessments in 2005 {WCPFC, 2005 155 /id} and 2006 {IATTC, 2006 156 /id}, fishing mortality on Pacific bigeye in the EPO by longline vessels must be reduced by 30 percent and purse fishing vessel mortality by 38 percent as compared to 2003-04 fishing levels. In the WCPO, fishing mortality on Pacific bigeye by longlines and purse seines must be reduced by 20 percent from 2001-03 levels for each gear type. Any specific fishery management measure adopted by the IATTC or the WCPFC should reflect traditional participation in fisheries. In coordination with the WPFMC these measures are cumulative across the two regions (EPO and WCPO) since although Pacific bigeye tuna is thought to be a single population, it is managed in two segments, fished by different fisheries and managed by two separate RFMOs. Specific catch/effort management goals may be revised over time to be consistent with changes in stock status. The following general principals should be adhered to when proposing management measures intended to meet these goals:

- 1. <u>Use science-based measures that consider historical participation, and provide for sustained participation by local communities.</u>
- 2. Strive for consistent measures (e.g., between the WCPO and EPO) where possible.
- 3. Focus on fisheries with the greatest impacts.
- 4. Focus on regions of highest catches and on spawning areas.
- 5. Reduce surplus capacity.
- 6. Restrict the use of purse seines set on fish aggregating devices (FADs).

- 7. Consider exempting fleets that catch less than 1 percent of the total Pacific-wide catch from some or all measures.²
- 8. <u>Improve species-specific fishery monitoring.</u>
- 9. To the extent practicable, the U.S. should seek RFMO decisions that are consistent with National Standard 1 of the MSA and its guidelines as codified.

Half of the elements in this list, (2-6) are concerned with minimizing fishing mortality of bigeye, while the remainder are concerned with participation in fisheries and monitoring and management of pelagic fishing. With respect to principles and priorities for research and data collection, the Council recommends that the U.S. should also promote the following:

- 1. Determine consistent science-based reference points that are appropriate for management use. In the absence of international reference points, the Council will promote the establishment and application of MSY-based reference points and associated control rules with respect to preventing and ending overfishing.
- 2. <u>Improve stock assessments that provide region-specific information and understanding of recruitment.</u>
- 3. Promote pan-Pacific assessments that provide region-specific information.
- 4. Improve understanding of responses to FADs.
- 5. <u>Investigate gear and fishing characteristics of vessels with above-average CPUE.</u>
- 6. Collect and define vessel and gear attributes useful for effort standardization for all fleets.
- 7. Define total costs of management on governments and participants.

The Council may modify elements of its strategy, consistent with recommendations from IATTC staff or other scientific advisory bodies (such as the Councils' SSC), in order to further support ending overfishing on bigeye tuna in the EPO and Pacific-wide.

4.5.1.2 Rationale for Recommendations

In proposing measures to the IATTC it is essential to avoid confusion and potential conflict between that organization and the WCPFC with respect to management measures regarding FMU species subject to overfishing. Moreover, the areas of competence of these two RFMOs overlap in the South Pacific, so it is essential that management measures are harmonized as far as possible. The Pacific Council will principally focus on providing advice to the IATTC to address overfishing in the EPO, but as appropriate, may provide advice to the WCPFC for stocks, such as bigeye tuna, that for assessment purposes are considered a single, Pacific-wide stock.

The general recommendations outlined above, such as focusing on the fisheries with the greatest impacts and on the regions of highest catches and on spawning areas, reducing surplus capacity, and restricting the use of purse seine FADs, support the identification of those measures that will have a measurable impact on bigeye tuna conservation. Similarly, an exemption for those fleets that catch less than 1 percent of the total Pacific-wide catch (or some other, similar formula) from some or all measures recognizes the need to avoid overly burdening those fleets and countries which are peripheral in generating fishing mortality for bigeye tuna and other FMU stocks.

With respect to exempting fleets with comparably minimal historical catch (e.g., less than 1 percent of the total), the Council supports using a formula such as that described in IATTC Resolution C-06-02. This resolution applies to longline vessels, but in the event of the adoption of national quotas applicable to a wider range of fisheries, a similar formula to accommodate traditional participation should be considered.

Reducing fishing capacity is a recognized goal and NMFS has stated that its target is to eliminate or significantly reduce overcapacity in 25 percent of federally-managed fisheries by the end of 2009 and in a substantial majority of fisheries in the following decade {NMFS, 2004 157 /id}. There is known to be an excess of purse seine capacity for skipjack tuna, as recognized by a 2001 resolution by the World Tuna Purse Seine Organization to achieve a 35% reduction in fishing effort by member countries. Although the purse seine vessels are targeting skipjack rather than bigeye tuna, they are a major contributor to fishing mortality through catches of bigeye and yellowfin juveniles around FADs. Consequently, reduction of purse seine fishing capacity overall would likely have a marked conservation benefit for bigeye and yellowfin tuna. In this regard, the IATTC promulgated resolutions in 2000 and 2003 to limit fishing capacity of purse seine vessels operating in the Eastern Pacific. The IATTC established a target of 158,000 m³ (well volume) for the total purse seine fleet in the Eastern Pacific, which took into account stock status and the rights of coastal States and other States with a longstanding and significant interest in the tuna fisheries of the Eastern Pacific to develop and maintain their own tuna fishing industries.

Restricting the use of FADs by purse seine vessels in the Pacific, to aggregate skipjack tuna, will reduce the overall catch of bigeye and yellowfin tunas, and specifically the catches of juvenile bigeye and yellowfin tunas, which also aggregate beneath FADs. It is expected that this reduction in juvenile bigeye catch will likely improve recruitment of bigeye tuna to the longline fishery, where fish are caught at larger sizes and at higher value. Improvements to spawning stock biomass would also result. Similarly, any measure designed to develop time/area closures in spawning grounds or areas of high juvenile bigeye and yellowfin tuna densities would reduce fishing mortality on spawning fish and reduce the catch of juvenile fish before they had a chance to recruit to the longline fishery.

The MSA's National Standard 1 establishes a process for the use of biomass-based reference points and fishing mortality limits to determine whether fisheries are overfished or subject to overfishing. In the absence of existing reference points from the RFMOs, the Council should propose reference points for relevant FMU species for consideration by the IATTC and the WCPFC. This will be useful to the Council as, at this time, outputs from these stock assessments generate the estimates of indicators used in the Council's overfishing control rule. Moreover, the United States, as a member of RFMOs, should establish and adhere to the general principles outlined above to guide the U.S. in developing and promoting conservation and management programs and associated monitoring and compliance.

Table 4-1. Demographic and productivity comparisons of highly migratory MUS and selected prohibited species.

Species (yrs)	Age at Maturity (yr ⁻¹)	Fecundity (yr ⁻¹)	M ^{1/} (yrs)	Max. Age (yr ⁻¹)	Productivity (<i>r</i>) at B _{MSY} ^{2/} (yr ⁻¹)	PGR _{MAX} yrs)	T _D 4/
TUNAS							
Skipjack	1	Millions (eggs)	1.50	5	0.16-0.34	0.68	2.1
Yellowfin	2.5	II .	0.90	8	0.11-0.18	0.34	3.4
Bigeye	3	"	0.40	10	0.10-0.16	0.30	3.7
Albacore	4.5	"	0.30	12	0.07-0.11	0.20	5.2
Bluefin	5	"	0.25	20	0.07-0.10	0.19	5.6
BILLFISHES							
Str. Marlin	4	"	0.47	9	0.08-0.13	0.23	4.6
Swordfish	5	"	0.21	20	0.07-0.10	0.18	5.8
SHARKS							
Com.Thresh.	5	4 (pups)	0.234	19	0.04-0.07	0.12	9.2
S.F. Mako	7	6	0.160	14	0.04-0.06	0.10	10.2
Blue	6	23	0.223	20	0.04-0.06	0.10	10.4
Pel.Thresh.	9	2	0.155	29	0.02-0.04	0.07	15.0
White	9	7	0.126	36	0.02-0.04	0.07	15.8
B.E.Thresh.	13	2	0.223	20	0.02-0.03	0.05	22.7
Basking	18	3	0.136	50	0.01-0.02	0.04	27.4
OTHER							
Dorado	0.6	240K+ (eggs)	1.060	4	>0.34	0.97	1.4

Footnotes:

^{1.}M is instantaneous natural mortality. All life history parameters are from Smith et al. (1998), Smith et al. (*In press* 2003), Au et al. (*In press*).

^{2.} Productivity *r* is the potential per-capita rate of population growth per year, here at B_{MSY}. Estimated *for Tunas and Billfishes* assuming that at B_{MSY}, F_{MSY} = 1.0M and initial fecundity increases by factor 1.00-1.25 [after Au et al. (*In press*)]; *for Sharks* assuming that at B_{MSY}, F_{MSY} = 0.5M-1.0M with fecundity not increased [after Smith et al. (*In press*)]. All figures are rounded.

^{3.} PGR is the fractional Population Growth Rate per year. PGR_{MAX} is the maximum rate calculated as (e^{2r} - 1). Exploitation of the population (fraction of total population caught) greater than PGR_{MAX} should bring population collapse, hence PGR_{MAX} estimates maximum sustainable exploitation. The logistic model is assumed. Based on range of *r*.

^{4.} T_D is the doubling time for populations depleted to 50% of B_{MSY} (hence the recovery time), calculated as (ln 2)/1.5*r* (the *r* is assumed to have increased linearly with the depletion, as per the logistic model). Based on range of *r*.

Table 4–2. Summary of population status of management unit species <u>at the time of FMP adoption</u> (see text under species descriptions for details).

Species (Stock)	F/F _{MSY}	Over- fishing? (>1.0?)	B _{MSST} /B _{MSY} (1-M)	B/B _{MSY}	Over- fished? (<1-M?)	MinBiomass Flag Ratio (1.25(B _{MSST} /B _{MSY}))	NeedAction? (B/B _{MSY} <flagratio?)< th=""></flagratio?)<>
TUNAS							
Albacore (NP)	0.50	N	0.70	1.10	N	0.88	$N^{1/}$
Bluefin (NP)	Unkn	n	0.75	Unkn	n	0.94	n ^{2/}
Bigeye (EPO)	1.11	у	0.60	1.11	N	0.75	$N^{3/}$
Skipjack (EPO)	Unkn	n	0.50	$2.50^{4/}$	N	0.63	N
Yellowfin (EPO)	~1.30 ^{5/}	Υ	0.50	~0.86 ^{5,6/}	N	0.63	N
BILLFISHES							
Str. Marlin (EPO)	0.70	N	0.50	1.07	N	0.63	$N^{7/}$
Swordfish (EPO)	<1.00	N	0.70	>1.00	N	0.88	N ^{8/}
SHARKS							
C.Thresher(EPO)	<1.00 ^{9/}	N	0.77	~1.10 ^{9/}	N	0.96	N ^{10/}
P.Thresher(EPO)	Unkn	?	0.85	Unkn	?	1.05	? ^{11/}
BE Thresh.(EPO)	Unkn	?	0.78	Unkn	?	0.97	? ^{12/}
Mako (EPO)	<1.00	N	0.71	>1.00	N	0.88	N ^{13/}
Blue (EPO)	<0.50	N	0.78	>1.00	N	0.97	N ^{14/}
OTHER							
Dorado (EPO)	Unkn	Unlikely	0.50	Unkn	Unlikely	0.63	N ^{15/}

Note: Overfishing, Overfished, and Need Action columns ask if previous column value meets criterion; e.g., under Overfishing, is the previous fraction >1.0? Less certain Y/N is y/n.

Footnotes:

- 1. Note that stock is now in high productivity period (NPALW 2000).
- 2. No evidence of stock ill health, but abundance indexes are inconclusive (Bayliff 2001).
- 3. Assuming a stock-recruitment relationship (Maunder and Harley 2002). See text for caveats.
- 4. Boggs et al. 2000.
- 5. From production model (Tomlinson 2001, IATTC 2000).
- 6. Assuming a stock-recruitment relationship, B/B_{MSY} for 2001 could be 1.09 (Maunder 2002).
- 7. EPO stock has recovered (Hinton and Bayliff 2002a).
- 8. Per cpue patterns in EPO (Hinton and Bayliff 2002b).
- 9. Work in progress, D.W. Au and C. Show, SWFSC/NMFS, La Jolla, CA
- 10. Stock in recovery with positive population growth since 1992-94.
- 11. Status unknown, but catches incidental and on edge of species' broad range.
- 12. Status unknown, but catches incidental and possibly on edge of species' habitat.
- 13. Fishery takes mostly juveniles on edge of range; adults largely unavailable.
- 14. See text re Kleiber et al. stock assessment.
- 15. Highly productive and widely distributed throughout tropical/subtropical Pacific.

Table 4–3. Stockwide and regional (CA, OR, WA) catches in thousand (K) mt for management unit species <u>at the time of FMP adoption</u>, with respect to MSY, sustainability, and regional harvest guidelines.

			Catches (K mt round wgt, 1995- 99 period)			Status			
				Regional		Regiona	al Catch	Catch Harvest	
Species (Stock)	MSY (or proxy)	OY (or proxy)	Stock- wide	Comm'l	Rec'l	Fract'n	Sust'l?	Guideline	
1. TUNAS									
Albacore (NP)	120 ^{<u>1</u>/}	(120)	67- 128 ^{2/}	10-18	<0.05- 1.31	0.16	Υ		
Bluefin (NP)	$(20)^{3/}$	(15)	13-24 ^{<u>4/</u>}	<1-5	< 0.05	0.10	Υ		
Bigeye (EPO)	79 ^{<u>5</u>/}	(79)	64-94 ^{<u>4</u>/}	≤0.1		<0.01	Υ		
Yellowfin (EPO)	270 ^{<u>6</u>/}	(270)	244-306 ^{4/}	1-6	0.12-0.84	0.01	Υ		
Skipjack (EPO)	(190) ^{3/}	(190)	137-295 ^{4/}	4-7	<0.1	0.03	Υ		
2. BILLFISH ES Str. Marlin (EPO) Swordfish (EPO)	4.5 ^½ (12.5) [§] ⁄	(3.4) (12.5)	2-4 ^{7/} 8-15 ^{4/}	<0.02 1-2	0.03 <0.01	0.01 0.12	Y Y		
3. SHARKS	0/							10/	
Cm Thresher(Reg'l)	$(0.45)^{9/}$	(0.34)	Unkn	0.27-0.33	0.01-0.06	?	Υ	0.34 ^{10/}	
PI Thresher(Reg'l)	$(0.020)^{\frac{11}{2}}$	(0.015)	Unkn	0.004 12/		?	У		
BE Thresher(Reg'l)	$(0.04)^{\frac{13}{4}}$	(0.03)	Unkn	0.01-0.03	0.04.0.00	?	У	0.4=10/	
Mako/Bonito(Reg'l)	$(0.20)^{\frac{14}{1}}$	(0.15)	Unkn	0.06-0.13	0.01-0.08	?	Y	0.15 ^{10/}	
Blue (NP)	~120 ^{15/}	(90)	>50 ^{16/}	$0.08 - 0.17^{\frac{17}{2}}$	<0.03	<0.01	Y		
4. OTHER Dorado (EPO)	(0.45) ^{3/}	(0.45)	0.22- 0.56 ^{18/}	<0.01-0.04	<0.01- 0.08	0.04	Υ		

MSY: from catch-effort relationships, unless a proxy. Proxy MSY: average stock-wide catches over appropriate years or (minimal) local (West Coast) MSYs (LMSY) including local average levels of catch. OY: equal to MSY or to 0.75MSY (bluefin tuna, str. marlin, sharks). Stock-wide Catch: 1995-99 catches. Regional Commercial Catches: 1995-99 West Coast catches from PacFIN data base (Table 2-1); also drift gillnet catches (str. marlin, blue shark) extrapolated from SWFSC Observer Records, 1995-99. Except for albacore, these catches are mainly from within the EEZ. Regional Recreational Catch: CPFV (Table 2-57) and RECFIN (Table 2-58) data, and assuming 12.9kg/bluefin, 7.1kg/yellowfin, 2.4kg/skipjack, 7.3kg/albacore, 6.5kg/dorado,113kg/swordfish, 16.7kg/mako, and 28.1kg/thresher; also, assuming 59kg/str. marlin, 300 sport-caught fish/yr. Status: Less certain Y/N is y/n re sustainability. Harvest Guideline: for shark species of regional/local concern; equal to the OY proxy.

Footnotes

- 1. Average MSY over low and high productivity periods (Bartoo and Shiohama 1985, NPALW 2000). See text.
- 2. NPALW 2000
- 3. Mean of 1995-99 stock-wide catches.
- 4. IATTC 2001
- 5. MSY between 66 and 92 K mt from production models (IATTC 2000).
- 6. From production model (Tomlinson 2001, IATTC 2000).
- 7. MSY and catches from Hinton and Bayliff (2002a).
- 8. Average of 1995-99 catches; an analytically derived MSY is pending.
- 9. LMSY proxy by Population Growth Rate (PGR) method; is a minimal estimate of MSY (see text).
- 10. The OY proxy = 0.75MSY.
- 11. LMSY proxy as average catch during strong El Niño years (here 1983, 1984, and 1997) when species presence became significant.
- 12. Average catch 1995-99 excluding 1997 (strong El Niño year).
- 13. Average catch 1982-99.
- 14. LMSY proxy as average 1981-1999 regional catch; is a minimal estimate of MSY (see text).
- 15. After Kleiber et al. (see text).
- 16. Estimated N. Pacific catches after Nakano and Seki (MS) (see text).
- 17. Catches from SWFSC DGN observer data base, plus other fisheries landings (Tables 2-1,2-40, 2-42). No data on LL bycatches.

18. FAO Area 77 catches.

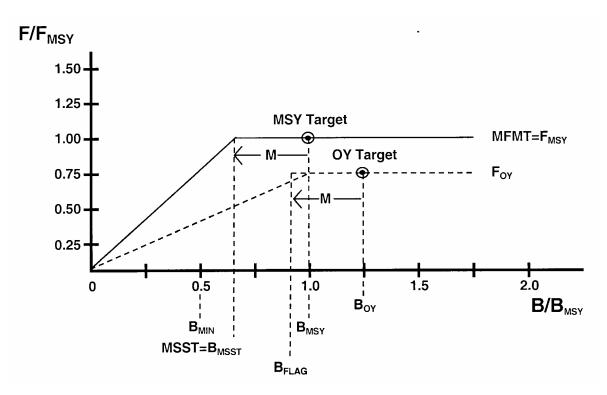


Figure 4–1. General model of maximum sustainable yield and optimum yield control rules, according to Restrepo et al. (1998).

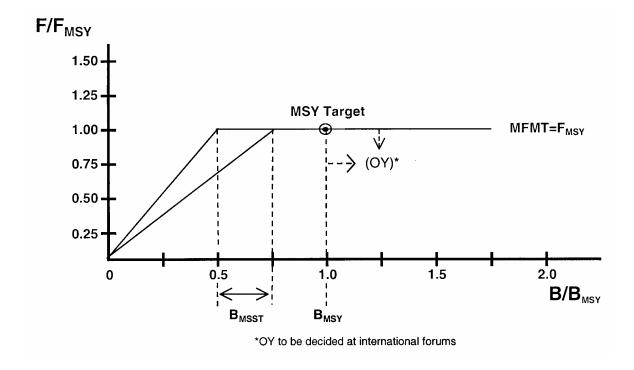


Figure 4–2. MSY control rules for tunas and billfishes.

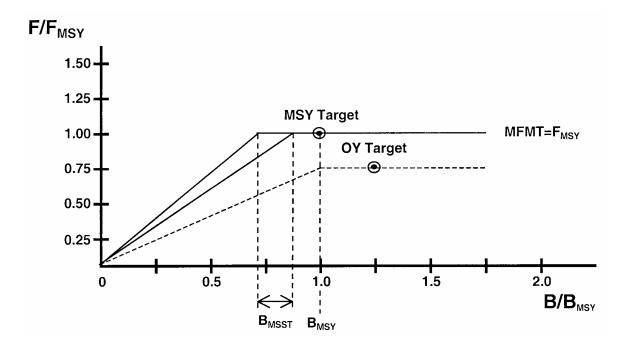


Figure 4-3. General MSY control rule for sharks, with an OY example.

5.0 PERIODIC SPECIFICATION OF MANAGEMENT MEASURES

5.1 Framework Procedures

[8.3.4 Framework Procedures]

Many fishery management plans under the Magnuson-Stevens Act use framework procedures by which flexible management, within the scope and criteria established by the FMP and implementing regulations, can be implemented without amending the FMP. Framework actions can usually be implemented more quickly than FMP amendments, allowing for more timely management response.

Such flexible management measures may be imposed, adjusted, or removed at any time during the year, or according to an established management cycle. Management measures may be imposed for resource conservation, or social or economic reasons consistent with FMP procedures, goals and objectives.

Analyses of biological, ecological, social, and economic impacts will be considered when a particular change is proposed. As a result, the time required to take action will vary depending on the type of action, its impacts on the fisheries, resources, and environment, and the review of these impacts by interested parties. Satisfaction of legal requirements under other applicable laws (e.g., Administrative Procedure Act, National Environmental Policy Act, Regulatory Flexibility Act, Executive Order 12866, etc.) for actions taken under framework procedures generally requires analysis and public comment before the measures may be implemented by the Secretary of Commerce.

Types of Framework Actions.

Under most framework procedures, management measures may be established, adjusted or removed using the following categories of actions:

- "Automatic" actions such as quota closures, which are nondiscretionary and must have already been analyzed in advance. Automatic actions may be made effective immediately in a single *Federal Register* notice, if there are adequate grounds for appropriate waivers of prior opportunity for public notice and comment, and the cooling-off period, as provided in the Administrative Procedure Act.
- "Notice" actions requiring at least one Council meeting and one *Federal Register* notice. These are management actions other than "automatic" actions that are either nondiscretionary or within the scope of a previous analysis. An example of a "notice" action might be a change in the incidental catch allowance per trip for non-HMS gears. Notice actions may be made effective immediately in a single *Federal Register* notice, if there are adequate grounds for appropriate waivers of prior opportunity for public notice and comment, and the cooling-off period, as provided in the Administrative Procedure Act.
- "Abbreviated Rulemaking" actions normally requiring at least two Council meetings and one *Federal Register* notice. Abbreviated rulemaking would be used only when time is insufficient to use the full rulemaking process. Abbreviated rulemaking actions may be made effective immediately in a single *Federal Register* notice, if there are adequate grounds for appropriate waivers of prior opportunity for public notice and comment, and the cooling-off period, as provided in the Administrative Procedure Act.
- "Full Rulemaking" (regulatory amendments or adjustments to change management rules) requiring at least two Council meetings and two *Federal Register* notices consisting of proposed and final rules. These include any proposed management measures not falling within the other categories, including measures that are highly controversial or that directly allocate a resource.

These procedures would not affect the authority of the Secretary of Commerce to take emergency regulatory action under Section 305(c) or (d) of the Magnuson-Stevens Act.

Framework Process for Rulemaking Actions.

New measures or changes to measures may be implemented for one or more fisheries for HMS in the Pacific Council area through the framework procedures. The objective is efficiency in management.

Reasons for adopting these framework measures may include, but are not limited to, the following:

- to implement U.S. obligations under an international agreement;
- to achieve optimum yield and prevent overfishing;
- to respond to a determination that overfishing is occurring;
- to minimize adverse impacts of fishing on EFH;
- to minimize bycatch and bycatch mortality;
- to reduce adverse effects of fisheries on protected resources and promote the recovery of any species listed under ESA.
- to promote vessel safety;
- to reduce conflict and provide for orderly fisheries;
- to allocate among domestic HMS fisheries;
- to address social or economic issues:
- to facilitate management of the fisheries;
- to meet goals and objectives of the FMP;
- to respond to changes in management of HMS in other areas of the Pacific.

The following types of measures are authorized to be established, adjusted, or removed using this framework process, without amending the FMP:

- time/area restrictions;
- reporting requirements;
- permits or licenses (for commercial harvesters or vessels, for recreational harvesters or vessels, and for processors) and endorsements for individual fisheries;
- quotas or harvest guidelines;
- fish length limits;
- recreational daily catch (bag) limits;
- trip limits;
- gear restrictions;
- changes to definition of legal gear;
- allocations among U.S. West Coast fisheries;
- at-sea observers;
- vessel monitoring systems (VMS);
- adjustments to descriptions of EFH and designation of habitat areas of particular concern;
- measures to minimize bycatch or minimize mortality of bycatch;

• measures to minimize interactions with protected species, including, but not limited to, implementation of federal biological opinions and court rulings.

General Procedure. Following an established management cycle which includes production of an annual Stock Assessment and Fishery Evaluation (SAFE) report, the HMS Management Team, HMS Advisory Subpanel, or other Council advisory body, or a member of the public, may identify a problem and request regulatory action. If the Council agrees that regulations may be necessary, it will direct the HMS Management Team and/or staff to prepare a draft document which includes a description of the problem, alternative management actions and analysis of the impacts of the alternatives. The document will be in the form of an environmental impact statement or environmental assessment/regulatory impact review/regulatory flexibility analysis which meets the analytical requirements of NEPA, Executive Order 12866, the Regulatory Flexibility Act, the Magnuson-Stevens Act and other applicable law.

Upon completion, the draft document will be made available to the interested public and will be addressed by the Council at a subsequent meeting. The issue will be placed on the subsequent meeting agenda, which will be distributed to the media and interested public and published in the *Federal Register*. The Council will seek to identify all interested persons and organizations and solicit their involvement in discussion and resolution of this problem through the Council process. If the action involves a fishery that extends beyond the EEZ, the Council shall invite comments from the Western Pacific and North Pacific Fishery Management Councils on the action that may affect those councils' fisheries. After receipt of comment from its advisory entities and the public, the Council will decide whether or not to adopt the draft document for public comment.

If the Council decides to proceed with the issue, it will revise the draft document as necessary and make it available for public comment. The issue will be placed on the agenda for a subsequent meeting, which will be distributed to the media and interested public and published in the *Federal Register*. At this meeting, after receipt of comment from its advisory entities and the public, the Council will adopt a measure or package of measures for submission to NMFS for approval. A final document including the Council action and rationale will be prepared and submitted to NMFS. The document will specifically indicate whether there will be any impacts on HMS fishery interests in areas of concern of other fishery management councils. If another council has commented on the proposed action, a copy of those comments will be included in the submission.

<u>Point-of-Concern Framework Procedure.</u> The point-of-concern procedure is an additional tool for the Council's use in exercising resource stewardship. The process is intended to foster continuous and vigilant review of Pacific HMS stocks and fisheries. Point-of-concern criteria are intended to assist the Council in determining when a focused review of a particular species is warranted and if management measures are required. The Council has the authority to act solely on a point-of-concern. The point-of-concern framework is intended to be complementary to the work by the HMS Management Team to monitor the fisheries throughout the year. A point-of-concern must be raised to the Chair of the Council in writing, including rationale, background and supporting data.

A point-of-concern occurs when one or more of the following is found or expected:

- Catch is projected to exceed, within two years, the current harvest guidelines or quotas based on current exploitation rates;
- Developments in a foreign fishery or actions required under an international management framework affect the likelihood of overfishing HMS domestically;
- Estimated bycatch of a species or species group increases significantly above previous estimates, or there is information that abundance of a bycatch species has declined significantly;
- New information is discovered on the biological characteristics of one or more species, or on the characteristics of a stock, indicating that current management measures are inadequate;

- An error in data or stock assessment is detected that significantly changes the estimates of impacts of current management;
- MSY control rule parameters or approach require modification;
- Projected catches for a non-management unit HMS species increase substantially such that applying the
 default control rule to that species would show catches exceeding the Allowable Biological Catch. This
 could require moving a species into the management unit;
- Changes in ecological relationships, such as significant shifts in predator-prey interactions or declines in forage species, indicate that an HMS population may be in decline.

If a point-of-concern is raised to Chair of the Council, the Council shall decide if the HMS Management Team (HMSMT) should proceed to address the concern, and/or if any additional actions are warranted by the Council at that time.

If so directed by the Council, the HMSMT will prepare a report including recommendations, rationale, and analysis for appropriate management measures to resolve the point-of-concern. After receiving the HMSMT report, the Council will hear public testimony and, if appropriate, recommend management measures to the NMFS Regional Administrator accompanied by supporting rationale and analysis of impacts. The Council analysis will include a description of (a) resource conservation or ecological issues consistent with FMP objectives; (b) likely impacts on other management measures, other fisheries, and bycatch; and c) socioeconomic impacts to commercial and recreational segments of the HMS fishery. The recommendation will also explain the urgency of the measure(s), if any.

The NMFS Regional Administrator will review the Council's recommendation and supporting information and will follow the appropriate implementation process. If the NMFS Regional Administrator does not concur with the Council's recommendation, the Council will be notified in writing of the reasons for the rejection.

The same framework procedures would be used during the management cycle for changing conservation and management measures, except there would be no point-of-concern criteria for raising conservation concerns to the Council.

5.2 Management Cycle

[8.3.5 Management Cycle]

December 2006

The management cycle is a pre-determined regular schedule for council management actions with respect to HMS fisheries. Cycle differences affect the time available for fishery assessments, the timeliness of available data and of management response, and the degree to which fishers can participate in the management process.

Future developments in the fisheries do not ordinarily bring need for change in the management cycle schedule, and the management cycle is thus a fixed element of the FMP. However, should there be need to change the management schedule, e.g., because of marked changes in fishery practices, the Council can do so by vote and without a plan amendment, provided the Council gives six-month notice.

<u>The FMP</u> establishes a *biennial* management cycle with regulatory/statistical year *April 1 to March 31*. The schedule would be as follows:

Year 1 June Provide update to the Council on status of the HMS fisheries; preliminary SAFE report. If necessary, Council directs HMSMT to prepare draft regulatory analysis to

implement harvest levels and/or management measures.

HMS FMP Amendment 1 58

September Annual SAFE document presented to Council. If necessary, Council directs HMSMT to prepare a draft regulatory analysis to implement new harvest levels and/or management measures. Council adopts for public review proposed actions addressing concerns from current and previous SAFE reports.

November Council adopts final action and submits to NMFS for approval.

Year 2 April Measures become effective, and stay in effect for at least two years.

Rationale: This schedule allows at least minimally sufficient time for data analysis, provides for timely response to fishery problems, and allows most fishers adequate access to the management process, as scheduled.

The cycle is repeated biennially, with new actions considered in September and becoming effective in April every other year. The Council would schedule HMS for the June, September, and November Council meetings.

Under this biennial cycle (or any cycle), the HMS management team would still conduct ongoing reviews of the fisheries and status of stocks and prepare an annual SAFE document for the Council. The Council would still have to prepare a stock rebuilding plan within one year of notification by the Secretary of Commerce that a stock has been declared overfished, as called for under the Magnuson-Stevens Act (Section 2.3).

<u>5.3 Procedure for Making Recommendations to Regional Fishery Management Organizations</u>

The Council may develop an Operating Procedure to facilitate effective coordination and communication of management advice, in concert with the WPFMC and through the appropriate U.S. delegation, between the Councils and RFMOs involved in HMS management in the Pacific Ocean. The Operating Procedure may include specific decision-making schedules and criteria in order to harmonize PFMC, WPFMC, and RFMO processes.

6.0 MANAGEMENT MEASURES

6.1 General Conservation and Management Measures

[8.4 Initial General Provisions of the FMP]

This section describes the general elements of the FMP that affect the fisheries directly. Many of these elements address fundamental requirements of the Magnuson-Stevens Act and other applicable law. They can be modified through framework procedures if the Council so chooses.

6.1.1 Legal Gear and Gear Restrictions

[8.4.1 Legal Gear and Gear Restrictions]

Background

Various state restrictions on gear exist in Washington, Oregon, and California. A listing of current state regulations in Washington, Oregon, and California at the time of plan adoption is in Appendix B to the HMS FMP FEIS (PFMC 2003).

For commercial fisheries, all three states allow the use of troll gear or hook-and-line gear.

In Washington, gillnet, harpoon, pelagic longline and purse seine gear are not listed as authorized gear. Sharks may be caught with otter trawl, beam trawl, set lines, bottomfish pots, commercial jig, and troll lines. (Note: sharks are classified by Washington as bottomfish and as such these are legal gears for sharks.) It is unlawful to use bottomfish trawl gear in state waters (0-3 miles).

In Oregon, most HMS are classified as ocean food fish. Legal gears for ocean food fish include handline, pole and line, longline, seines, spears, trawls, and pots. Drift gillnets may be used to harvest swordfish under a developmental fishery permit. It is unlawful to use gillnets to target thresher shark. Oregon has provisions for developmental longline fisheries for swordfish and blue shark outside 25 miles.

In California, legal gears are gillnets, drift gillnets, and trammel nets, purse seine and harpoon; set lines are legal in open ocean waters, but may not be used for shortfin mako, thresher, swordfish, or marlin. Pelagic longline gear is prohibited by California, but longliners may fish outside the EEZ and land in California.

HMS recreational gear is comparable coastwide, with troll and hook-and-line gears used in each state. "Mousetrap gear" is specifically prohibited in California. (Mousetrap gear means a free floating set of gear thrown from a vessel, composed of a length of line with a float on one end and one or more hooks or lures on the opposite end.)

The Federal List of Fisheries is a list of authorized fisheries under the authority of each regional fishery management council and all fishing gear used in each fishery in the EEZ. The following non-FMP fisheries (and gear) related to HMS are included in the List of Fisheries under the authority of the PFMC:

- Thresher shark and swordfish drift gillnet fishery (gillnet);
- Shark and Bonito longline and set line fishery (longline);
- Pacific albacore and other tuna hook-and-line fishery (hook and line);
- Pacific swordfish harpoon fishery (harpoon);

- Pacific yellowfin, skipjack tuna, purse seine fishery (purse seine);
- Recreational fishery (spear, trap, handline, pot, hook and line, rod and reel, hand harvest).
- Commercial fishery (trawl, gillnet, hook and line, longline, handline, rod and reel, bandit gear, cast net, spear)

The List of Fisheries will need to be modified after implementation of this FMP to be consistent with the definition of legal HMS gear in the FMP.

<u>This FMP</u> authorizes commercial legal HMS gear as harpoon, surface hook and line, drift gillnet (14 inch stretched mesh or greater), purse seine, and pelagic longline. <u>Two options were initially presented for definition of drift gillnet mesh size (see below).</u> For recreational gear *the FMP* authorizes rod and reel, spear, and hook and line. <u>The rationale for gear definitions is the FMP</u> needs uniform definitions of gear so that management can be consistent and unambiguous, coast-wide.

Gear specifications are as follows:

<u>Legal Gears and Definitions</u>. The following gears would be authorized for the commercial and recreational harvest of HMS in the EEZ by all vessels, and beyond the EEZ by vessels landing in West Coast ports. Specific management measures regulating the use of legal gear types will be developed if necessary, using the framework procedures of this FMP. The proposed initial specific measures for the respective fisheries are set forth in section 8.5. Gear that is not defined as legal gear is prohibited.

Commercial Gear

<u>Harpoon</u>: fishing gear consisting of a pointed dart or iron attached to the end of a line several hundred feet in length, the other end of which is attached to a flotation device. Harpoon gear is attached to a pole or stick that is propelled only by hand, and not by mechanical means.

<u>Surface Hook and Line</u>: one or more hooks attached to one or more lines (includes troll, rod and reel, handline, albacore jig, live bait, and bait boat; excludes pelagic longline and mousetrap gear [defined above]).

<u>Drift Gillnet</u>: a panel of netting, suspended vertically in the water by floats along the top and weights along the bottom, which is not stationary nor anchored to the bottom.

<u>Drift gillnet mesh size</u>: *This FMP* specifies that HMS drift gillnets must be *minimum stretched mesh size of 14 inches*. <u>Rationale</u>: <u>This definition</u> minimizes potential problems from additional bycatch, protected species interactions, and competition with other fishery sectors by disallowing a relatively new fishery (small-mesh gillnet) that targets HMS; precautionary in limiting additional new fishing on HMS.

This *measure* is consistent with the historic use of drift gillnet used to target swordfish and sharks. It would mean that small mesh drift gillnet gear cannot be used to target HMS.

<u>Purse Seine</u>: a floated and weighted encircling net that is closed by means of a purse line threaded through rings attached to the bottom of the net (includes encircling net, purse seine, ring net, drum purse seine, lampera net).

<u>Pelagic Longline</u>: a main line that is suspended horizontally in the water column, which is not stationary nor anchored, and from which dropper lines with hooks (gangions) are attached.

Recreational Gear

<u>Rod and Reel (pole and line)</u>: a hand-held (including rod holder) fishing rod with a manually or electrically operated reel attached.

<u>Spear</u>: a sharp, pointed, or barbed instrument on a shaft. Spears can be operated manually or shot from a gun or sling.

Hook and Line: one or more hooks attached to one or more lines (excludes mousetrap gear).

Adjustments to Definition of Legal Gear and Gear Restrictions

The FMP authorizes the modification of the definition of legal fishing gear. New commercial or recreational gears may be authorized or existing legal gears may be prohibited using the framework adjustment procedures. Implementation or modification of commercial or recreational gear restrictions is authorized. Gear restrictions may specify the amount, dimensions, configuration or deployment of commercial and recreational fishing gear, for example minimum mesh size or the number of hooks. Any changes in gear regulations should be scheduled to minimize costs to the fisheries, insofar as this is consistent with achieving the goals of the change.

6.1.2 Incidental Catch Allowance

[8.4.2 Incidental Catch Allowance]

Incidental catch refers to harvest of HMS which are unavoidably caught while fishing for other species or fishing with gear that is not legal for the harvest of HMS. This FMP authorizes the harvest and landing of incidental catches by gears not listed as legal HMS gears in the FMP up to a maximum number or percentage of the total weight, per landing. The incidental limit may be adjusted, or separate limits may be established for different non-HMS fisheries, in accordance with framework procedures described in this chapter. The objectives of allowing incidental catches are to:

- Minimize discards in fisheries using gear that is not legal for harvesting HMS, while increasing fishing income by allowing retention and sale of limited amounts of HMS.
- Discourage targeting on HMS by non-HMS fisheries; also reduces any associated take of marine mammals, sea turtles, and seabirds.

This FMP allows incidental commercial landings of HMS, within limits, for non-HMS gear such as bottom longline, trawl, pot gear, small mesh drift gillnet, set/trammel gillnets, and others. Small mesh gillnetters and set net gillnetters would not be permitted to land swordfish (as currently required under California law), but would be permitted to land other HMS, with the restriction of 10 fish per landing of each non-swordfish highly migratory species. For the bottom longline (set line) fishery, landings would be restricted to 3 HMS sharks in total or 20% of total landings by weight of HMS sharks, whichever is greater by weight. For trawl, pot gear, and other non-HMS gear, a maximum of 1% of total weight per landing for all HMS shark species combined would be allowed (i.e., blue shark; shortfin mako shark; and bigeye, pelagic, and common thresher sharks) or two (2) HMS sharks, whichever is greater. Rationale: This discourages targeting of HMS with non-HMS gears by limiting the allowed landings; reduces wastage of HMS by still allowing traditional levels of incidental catch by those gears.

These allowances are based on the frequency distribution of HMS in landings by non-HMS gears, and are intended to be practical with respect to the levels of HMS expected to be taken by non-HMS gears while not targeting HMS. A description of these rates in landings is given in the HMS FMP FEIS (PFMC 2006, section 9.2.4.2).

6.1.3 Bycatch (Including Catch-and-Release Programs)

8.4.4 Bycatch (Including Catch-and-Release Programs)]

The Magnuson-Stevens Act requires that bycatch in fisheries be assessed, and that the bycatch and bycatch mortality be reduced to the extent practicable. Specifically National Standard 9 states that an FMP shall establish a standardized reporting methodology to assess the amount and type of bycatch occurring in the fishery, and include conservation and management measures that, to the extent practicable and in the following priority: 1) minimize bycatch; and 2) minimize the mortality of bycatch which cannot be avoided.

Bycatch has been identified as a concern in HMS drift gillnet and longline fisheries and large-vessel purse seine fisheries (see Appendix C). Anecdotal accounts indicate bycatch in the small-vessel HMS purse seine and albacore troll fishery is relatively low, but these fisheries have not had formal observer programs. The harpoon fishery is thought to have little if any bycatch due to the selective nature of the gear.

6.1.3.1 Establishing a Standardized Bycatch Reporting Methodology

[Establishing a Standardized Bycatch Reporting Methodology]

The Council examined existing bycatch reporting methodology, and found that current logbook requirements for the various fisheries (states, NMFS and IATTC), together with periodic recreational fishing surveys and port sampling, have provided an important source of information on catch and bycatch for all HMS fisheries (Appendix C, section 5). Nonetheless, certain additional measures were considered to provide improved standardization of logbook reporting and better ground-truthing of the logbook data through pilot observer programs for some of the presently unobserved fisheries. The FMP proposes to mandate observer programs initially for the longline, surface hook-and-line, small purse seine, and CPFV fisheries, with NMFS to develop and review the observer sampling plans. This action and related actions are discussed separately in Section 6.1.4, Fishery Observers. Also, in Reporting Requirements Section 6.2.6, the FMP proposes that all commercial and recreational party or charter/CPFV fishing vessels maintain and submit to NMFS logbook records of catch and effort statistics, including bycatch. These measures, together with existing reporting requirements, should provide for a comprehensive standardized bycatch reporting system.

6.1.3.2 Minimizing Bycatch and Bycatch Mortality

[Minimizing Bycatch and Bycatch Mortality]

In Additional to the alternatives listed below, actions that will have the effect of reducing bycatch and bycatch mortality are discussed in Appendix C and under the various fishery-specific actions in Sections 6.2.1 (drift gillnet fishery), and 6.2.2 (pelagic longline fishery), respectively.

<u>The FMP</u> provides for a fishery-by-fishery review of measures to reduce bycatch and bycatch mortality (see Appendix C); establishes a framework for implementing bycatch reduction; adopts measures to minimize bycatch in pelagic longline and drift gillnet fisheries (Section 6.2); and adopts a formal voluntary "catch-and-release" program for HMS recreational fisheries. <u>Rationale</u>: <u>This</u> meets the goals of the Magnuson-Stevens Act and of this FMP and the requirements for estimating bycatch and for establishing measures to reduce bycatch and bycatch mortality in HMS fisheries.

[Background for Proposed Action:]

Background for Proposed Action

The framework procedure is to allow efficient implementation of bycatch reporting and reduction measures as needed and as is practical. Potential measures/methods include but are not limited to:

- logbooks
- observers
- time/area closures
- gear restrictions or modifications, or use of alternative gear
- educational programs
- performance standards
- real-time data collection programs (e.g., VMS, electronic logbooks)

The voluntary "catch-and-release" program is to promote reduction of bycatch mortality and waste by encouraging the live release of unwanted fish. Its rationale and origination for recreational fisheries is explained in Appendix B, section 5.7. The establishment of the catch-and-release program removes live releases in the recreational fisheries from the "bycatch" category as defined in the Magnuson-Stevens Act at 16 U.S.C. § 1802(2) and also promotes the handling and release of fish in a manner that minimizes the risk of incidental mortality, encourages the live release of small fish, and discourages waste.

6.1.4 Fishery Observer Authority

[8.4.5 Fishery Observer Authority]

Observer programs are important for obtaining accurate information on total catch, catch disposition and protected species interactions, and also for detailed biological data and samples that managers cannot expect fishers to collect. Catch disposition information importantly includes data on bycatch, for which observers are indispensable in most cases (Section 6.1.3). Observers' observations can also be very useful to better understand how different gears are actually deployed and how practical and effective regulations actually are. Most FMPs provide observer placement authority for NMFS in the interest of obtaining more accurate and complete information about their fisheries. The Council and NMFS recognize, however, that observers may not be suitable for all vessels, that smaller vessels may not have accommodations for observers, and vessels that take extended trips are much more costly to observe. Therefore, it is incumbent on NMFS to develop an observer sampling plan that, in addition to the scientific objectives, also recognizes the different types of vessels and vessel capabilities in the various fisheries.

An observer program must include a sample design and cost analysis (including impacts on the vessels being sampled) for Council review and comment prior to implementing the program. The sampling design will include sampling rate, which is a function of the required sample size for determining take rates or amounts with a given precision. When a take amount is the result of infrequent events, as in certain protected species interactions, very large sampling of a fleet is needed for its precise estimation, and cost will be the determining factor for sample size.

The FMP authorizes NMFS to require that vessels carry observers when directed to do so by the NMFS Regional Administrator, and mandates observer programs initially for the longline, surface hook-and-line, small purse seine, and commercial passenger fishing vessel (CPFV) fisheries, with NMFS to complete initial observer sampling plans within six months of FMP implementation. NMFS is also to develop initial observer sampling programs for the private recreational fisheries at a later date. Rationale: FThe FMP focuses initially on the fisheries inadequately or not monitored under federal authority (MMPA, ESA) in meeting the FMP goal of documenting and reviewing bycatch mortality and protected species interactions in the HMS fisheries.

The large- and small-mesh DGN fisheries already have MMPA-mandated observer programs, and the longline fishery has recently come under ESA mandate for observers. These programs will be reviewed by the HMS management team for adequacy in meeting the goals of this FMP (important if the sampling rates in the protected species programs are reduced).

6.1.5 Protected Species

[8.4.6 Protected Species]

Various federal laws provide protection for special resources, including those for protected species under ESA, MMPA, and MBTA. Interactions of HMS fishing gears with protected species are described in Appendix D. This FMP authorizes the adoption of measures to minimize interactions of HMS gears with protected species and to implement recommendations contained in Biological Opinions (ESA), Take Reduction Plans (MMPA), Seabird Management Plans, or other relevant documents pertaining to HMS fisheries. The FMP also authorizes programs to collect information on interactions in any or all HMS fisheries.

Fishery-specific measures affecting protected species are included in the initial <u>management measures</u> implementing alternatives for drift gillnet and longline fisheries (Sections 6.2.1, 6.2.2). The effects and effectiveness of the proposed measures are evaluated in *CHAPTER 9*, *SECTION 9.2.5.1-3*. Protected species interactions with the other gear types are not major issues (Appendix D), and no alternatives were considered for those gears.

The FMP adopts a framework authorization for protected species conservation measures and implements initial conservation and management measures for drift gillnet and pelagic longline fisheries as described in section 6.2, Appendix D and the HMS FMP FEIS (PFMC 2006, sections 9.2.5.1-2). Rationale: The FMP requires general provision for its proposed protected species measures and also for future measures to reduce the takes of protected species and to minimize the risk of adverse impacts from those takes. The framework provisions of the FMP would be used to address new protected species concerns as they are identified.

Both through the SAFE Report and through special reports from interested parties (which could include the USFWS or environmental organizations), the Council will would be advised of new protected species concerns; would direct the plan team or others to investigate and recommend action; will would determine if action is needed and, if it is viewed as a matter of substantial concern, will would direct the completion of necessary documents to analyze the issues and evaluate alternatives; and will would submit recommendations for corrective action to NMFS for consideration. If such an action were recommended by the Council and approved by NMFS, the action will would be implemented by NMFS.

In fisheries where protected species takes are already being addressed, as by the Pacific Offshore Cetacean Take Reduction Team (POCTRT) for the drift gillnet fishery, any recommendations and supporting analyses, as by POCTRT, will would be provided by NMFS to the Council for consideration. The Council will would make recommendations as it deems appropriate to NMFS, which will make final decisions on whether to proceed with rulemaking under the MMPA or Magnuson-Stevens Act, as appropriate.

6.1.6 Prohibited Species

[8.4.7 Prohibited Species]

As indicated in Section 3.3, certain species are proposed to be designated as "prohibited species" under the FMP, meaning that they cannot be retained, or can be retained only under specified conditions, by persons fishing for management unit species. Three species of shark, as well as Pacific halibut and Pacific salmon, are

recommended for this designation. The designation of prohibited species could be changed using framework procedures.

<u>This FMP</u> prohibits retention of great white, basking and megamouth sharks (except for sale or donation of incidentally-caught specimens to recognized scientific and educational organizations). <u>This FMP</u> also prohibits retention of Pacific halibut and salmon (except when caught with authorized gears during authorized seasons) and adopts a framework authorization for changes in prohibited species designations. <u>Rationale</u>: Neither the populations of these rare or low productivity sharks nor the strict management of halibut and salmon should be compromised by HMS fisheries. The prohibited species status of halibut and salmon is also consistent with U.S. policy and other FMPs.

The great white shark's low productivity, its accessibility in certain localized areas, and its appeal to trophy hunters make it especially vulnerable to depletion. The species has been protected in the State of California since 1995; it may not be taken except for scientific and educational purposes under State permit. The sale (or donation) of incidentally-caught specimens, live or dead, to recognized scientific and educational organizations for research or display purposes would be allowed.

Megamouth sharks are extremely rare, though 4 have been taken in the drift gillnet fishery in recent years. Protection is recommended because of extreme rarity and uniqueness. Sale (donation) of incidentally caught specimens to recognized scientific and educational organizations for research or display purposes would be allowed.

Basking sharks occur in greatest numbers in the eastern Pacific in autumn and winter months. The fins are valuable in east Asian markets. This species is recommended for protection because it is thought to be among the least productive of shark species and thus highly vulnerable to depletion. The north Pacific stock is listed as endangered by the World Conservation Union (IUCN Red List of Threatened Species). The sale (donation) of incidentally-caught specimens, live or dead, to recognized scientific and educational organizations for research or display purposes would be allowed.

Pacific halibut and Pacific salmon, while not HMS, are important as incidental catch in some HMS fisheries and so are recommended to be prohibited to ensure they are not targeted by HMS fishers, unless with authorized gear during authorized seasons. The fisheries that target halibut and salmon are already overcapitalized. Further, some runs of salmon are listed as threatened or endangered.

6.1.7 Quotas or Harvest Guidelines

[8.4.8 Quotas or Harvest Guidelines]

December 2006

Background

A *quota* is a specified numerical harvest objective for a stock, the attainment (or expected attainment) of which causes the complete closure of the fishery or fisheries for that species. A *harvest guideline* is a numerical harvest level that is a general objective and is not a quota. Attainment of a harvest guideline does not require a management response, but it does prompt review of the fishery. This will include a Management Team meeting to evaluate the status of the stock and to make recommendations.

Factors involved in choosing between a quota or harvest guideline include:

- the status of the stock and the need to prevent overfishing or rebuild overfished stocks;
- effects on bycatch;
- impacts on fisheries;

- achievement of the FMP goals and objectives
- ability to monitor catches during the season;
- U.S. obligations under an international agreement.

Harvest guidelines can help prevent overfishing or localized depletion of vulnerable species, or can be used in implementing management decisions by international HMS management bodies. Allocation of guideline amounts among fisheries may be necessary (see following section).

As explained in Chapter 4, the proposed harvest guidelines for common thresher and shortfin make sharks are based on a "local MSY" concept. The thresher shark harvest guideline is lower than the recommended harvest limit set in the tri-state fishery management plan for thresher shark. These two sharks are the only species with harvest guidelines thus far proposed.

<u>This FMP</u> establishes harvest guidelines for selected shark species and authorizes establishment or modification of quotas or harvest guidelines under the framework provisions. Initial harvest guidelines are proposed for common thresher and shortfin make sharks, <u>are</u> set equal to an OY estimate specified as 0.75MSY. The MSY used is the local MSY (LMSY), as the stock-wide maximum sustainable harvests are not known.

The initial harvest guidelines are OY=0.75xLMSY, as follows:

common thresher 340 mt (round weight) shortfin mako 150 mt (round weight).

<u>The</u> rationale <u>for these harvest guidelines is that, as vulnerable species in this FMP and with total catches and extent of stocks poorly known, management of these sharks under precautionary harvest guidelines is appropriate.</u>

These harvest guidelines pertain only to the portion of the stocks that are vulnerable to capture by West Coast vessels as they now fish. They are particularly conservative as LMSY necessarily underestimates stock-wide MSY. The guidelines are catch benchmarks that warn of possible approach to the local sustainable maximum.

The HMS Management Team, at its annual meeting in May or June, will review the catches from the previous statistical year (April 1-March 31) and compare those catches with the established harvest guidelines; evaluate the status of the stocks; and develop recommendations for management measures, as appropriate. These management measures will be presented to the Council as part of the SAFE document at its June and/or September meetings to be reviewed and approved for public review. Final action on management measures would be scheduled for the Council's November meeting.

6.1.8 Allocation

[8.4.9 Allocation]

This FMP authorizes allocation of HMS quotas or harvest guidelines among U.S. West Coast-based HMS fisheries if necessary using the full rulemaking framework process. In addition to other requirements of the FMP, the Council will consider the following factors when adopting allocations of HMS among domestic fisheries:

- present participation in and dependence on the fishery, including alternative fisheries;
- historical fishing practices in, and historical dependence on, the fishery;

- economics of the fishery;
- agreements or negotiated settlements involving the affected participants;
- potential biological impacts on any species affected by the allocation;
- consistency with the Magnuson-Stevens Act National Standards;
- consistency with the goals and objectives of the FMP.

The FMP does would not establish initial quota allocations to different fisheries or fishery sectors, with the exception of a 'No Sale' of Striped Marlin Proposed Action described in section 6.2. This action allocates striped marlin for sport use only. Future allocations could be made using framework procedures. Rationale: There is no pressing need to establish allocations since no quotas are presently proposed. No compelling argument was raised for repealing the long-standing (California; since 1937) no-sale status of striped marlin and for establishing it as a commercial species on the West Coast.

6.1.9 Treaty Indian Fishing

[8.4.10 Treaty Indian Fishing]

<u>This FMP</u> authorizes adoption of measures and procedures to accommodate treaty fishing rights in the initial implementing regulations for the FMP. Also authorize revisions to the initial regulations through regulatory amendments, without the need to amend the FMP. The initial implementing regulations would contain the measures and procedures specified below. <u>Rationale</u>: This action is a practical procedure for accommodating treaty fishing rights, without need of plan amendments for revisions.

Initial Measures and Procedures

Under the FMP, the initial measures and procedures for accommodating treaty fishing rights are would be as follows:

- (a) Pacific Coast treaty Indian tribes have treaty rights to harvest HMS in their usual and accustomed (u&a) fishing areas in U.S. waters.
- (b) Pacific Coast treaty Indian tribes means the Hoh, Makah, and Quileute Indian Tribes and the Quinault Indian Nation.
- (c) The NMFS recognizes the areas set forth below as marine u&a fishing grounds of the four Washington coastal tribes. The Makah u&a grounds were adjudicated in <u>U.S. v. Washington</u>, 626 F.Supp. 1405, 1466 (W.D. Wash. 1985), affirmed 730 F.2d 1314 (9th Cir. 1984). The u&a grounds of the Quileute, Hoh, and Quinault tribes have been recognized administratively by NMFS. See, e.g., 64 Fed. Reg. 24087-24088 (May 5, 1999) (u&a grounds for groundfish); 50 C.F.R. 300.64(i) (u&a grounds for halibut). The u&a grounds recognized by NMFS may be revised as ordered by a federal court.
- (d) Procedures. The rights referred to in paragraph (a) will be implemented by the Secretary of Commerce, after consideration of the tribal request, the recommendation of the Council, and the comments of the public. The rights will be implemented either through an allocation of fish that will be managed by the tribes, or through regulations that will apply specifically to the tribal fisheries. An allocation or a regulation specific to the tribes shall be initiated by a written request from a Pacific Coast treaty Indian tribe to the NMFS Northwest Regional Administrator, at least 120 days prior to the time the allocation is desired to be effective, and will be subject to public review through the Council process. The Secretary recognizes the sovereign status and co-manager role of Indian tribes

over shared Federal and tribal fishery resources. Accordingly, the Secretary will develop tribal allocations and regulations in consultation with the affected tribe(s) and, insofar as possible, with tribal consensus.

- (e) Identification. A valid treaty Indian identification card issued pursuant to 25 CFR Part 249, Subpart A, is prima facie evidence that the holder is a member of the Pacific Coast treaty Indian tribe named on the card.
- (f) Fishing (on a tribal allocation or under a federal regulation applicable to tribal fisheries) by a member of a Pacific Coast treaty Indian tribe within that tribe's usual and accustomed fishing area is not subject to provisions of the HMS regulations applicable to non-treaty fisheries.
- (g) Any member of a Pacific Coast treaty Indian tribe must comply with any applicable federal and tribal laws and regulations, when participating in a tribal HMS fishery implemented under paragraph (d) above.
- (h) Fishing by a member of a Pacific Coast treaty Indian tribe outside that tribe's usual and accustomed fishing area, or for a species of HMS not covered by a treaty allocation or applicable federal regulation, is subject to the HMS regulations applicable to non-treaty fisheries.

6.1.10 Procedures for Reviewing State Regulations

[8.4.11 Procedures for Reviewing State Regulations]

Any state may propose that the Council review a particular state regulation for the purpose of determining its consistency with the FMP and the need for complementary federal regulations. Although this procedure is directed at the review of new regulations, existing regulations affecting the harvest of highly migratory species managed by the FMP may also be reviewed under this process. The state making the proposal will include a summary of the regulation in question and concise arguments in support of consistency.

Upon receipt of a state's proposal, the Council may make an initial determination whether or not to proceed with the review. If the Council determines that the proposal has insufficient merit or little likelihood of being found consistent, it may terminate the process immediately and inform the petitioning state in writing of the reasons for its rejection.

If the Council determines sufficient merit exists to proceed with a determination, it will review the state's documentation or prepare an analysis considering, if relevant, the following factors:

- How the proposal furthers, or is not otherwise consistent with, the objectives of the FMP, the Magnuson-Stevens Act, and other applicable law
- Likely effect on or interaction with any other regulations in force for the fisheries in the area concerned
- Expected impacts on the species or species group taken in the fishery sector being affected by the regulation
- Economic impacts of the regulation, including changes in catch, effort, revenue, fishing costs, participation, and income to different sectors being regulated as well as to sectors that might be indirectly affected.
- Any impacts in terms of achievement of harvest guidelines or harvest quotas, maintaining year-round fisheries, maintaining stability in fisheries, prices to consumers, improved product quality, discards, joint venture operations, gear conflicts, enforcement, data collection, or other factors.

The Council will inform the public of the proposal and supporting analysis and invite public comments before and at the next scheduled Council meeting. At its next scheduled meeting, the Council will consider public testimony, public comment, advisory reports, and any further state comments or reports, and determine whether or not the state regulation is consistent with the FMP and whether or not to recommend implementation of complementary federal regulations or to endorse state regulations as consistent with the FMP without additional federal regulations.

If the Council recommends the implementation of complementary federal regulations, it will forward its recommendation with the proposed rule and rationale to the NMFS Regional Administrator for review and approval. The NMFS Regional Administrator will publish the proposed regulation in the *Federal Register* for public comment, after which, if approved, he/she will publish final regulations as soon as practicable. If the Regional Administrator disapproves the proposed regulations, he/she will inform the Council in writing of the reasons for disapproval.

6.1.11 Exempted Fishing Permits

[8.4.12 Exempted Fishing]

Background

Existing Federal Procedures. Exempted fishing is defined to be fishing practices that are new to a fishery and not otherwise allowed under an FMP. The NMFS Regional Administrator, using Federal EFP (Exempted Fishing Permit) procedures, may authorize the targeted or incidental harvest of HMS for experimental or exploratory fishing that would otherwise be prohibited. Applicants must submit their application package at least 60 days before the desired effective date of the EFP, provide a statement of purpose and goals of the EFP activity, the species (target and incidental) expected to be harvested, arrangements for disposition of all regulated species and any anticipated impacts on marine mammals or endangered species, and provide the times and places fishing will take place and the type, size and amount of gear to be used. There are no specific requirements. The Administrator may restrict the number of experimental permits by total catch, time, area, bycatch, incidental catch or protected species takes. The NMFS Regional Administrator may require any level of industry-funded observer coverage for these experimental permits.

Exempted fisheries are expected to be of limited size and duration and must be authorized by an EFP issued for the participating vessel in accordance with the criteria and procedures specified in 50 CFR §600.745. The duration of EFPs will ordinarily not exceed one year. Permits will not be renewed automatically. An application must be submitted to the Regional Administrator for each year. A fee sufficient to cover administrative expenses may be charged for EFPs. An applicant for an EFP need not be the owner or operator of the vessel(s) for which the EFP is requested as long as the proposed activity is compatible with limited entry and other management measures in the FMP.

The Regional Administrator or Director may attach terms and conditions to the EFP consistent with the purpose of the exempted fishing, including, but not limited to:

- (a) The maximum amount of each regulated species that can be harvested and landed during the term of the EFP, including trip limitations, where appropriate.
- (b) The number, size(s), name(s), and identification number(s) of the vessel(s) authorized to conduct fishing activities under the EFP.
- (c) The time(s) and place(s) where exempted fishing may be conducted.
- (d) The type, size, and amount of gear that may be used by each vessel operated under the EFP.

- (e) The condition that observers, a vessel monitoring system, or other electronic equipment be carried on board vessels operated under an EFP, and any necessary conditions, such as pre-deployment notification requirements.
- (f) Reasonable data reporting requirements.
- (g) Other conditions as may be necessary to assure compliance with the purposes of the EFP, consistent with the objectives of the FMP and other applicable law.
- (h) Provisions for public release of data obtained under the EFP that are consistent with NOAA confidentiality of statistics procedures at set out in subpart E. An applicant may be required to waive the right to confidentiality of information gathered while conducting exempted fishing as a condition of an EFP.

Proposed Additional FMP Requirements for an Exempted Fishing Permit. This FMP places additional requirements for authorizing an EFP for targeting HMS species. An EFP proposal will be required to follow a specific Council protocol and be reviewed by the Council prior to application to NMFS. The intent of the protocol is to ensure the Council has adequate information on all aspects of the proposed fishery and has adequate time to consider, review and formulate recommendations. This protocol will be available from the Council. It will require additional detailed information and analysis beyond those specifically required for an NMFS EFP. The protocol will specify timing for submissions and timing for Council review.

This FMP authorizes mandatory data reporting and mandatory on-board observers for vessels with exempted fishing permits (PFMC 2003, see section 9.2.4.6). Installation of vessel monitoring units (VMS) aboard vessels with exempted fishing permits may be also required.

The FMP would requires that applicants submit for Council review and approval an initial EFP plan prior to formal application to NMFS, following a specific Council supplied EFP protocol, which is to be developed by the HMS Management Team. The specific protocol will be available from the Council as a Council Operating Procedure. The protocol will include, but not be limited to, the following elements:

- schedule and procedure for submitting EFP applications;
- format for applications;
- qualification criteria for applicants;
- Council internal review procedures;
- relevant laws and regulations that must be followed.

<u>Rationale</u>: To serve its constituents, the Council needs a formal process through which it can review and make recommendations on the EFP applications to NMFS.

The Council will review, comment, and make recommendations on the plan and may require changes or request additional information. The final EFP plan and Council recommendations will then be provided by the applicant to NMFS for action. An example of a fishery-specific proposal is shown in the HMS FMP FEIS (PFMC 2003, section 9.2.5.2.1, Example of Exempted Longline Fishery Permit with Experimental Design). NMFS review and any subsequent issuance of an EFP will would then proceed according to regulations specified in Code of Federal Regulations (50 CFR §600.745) pursuant to the procedures and criteria in that section.

6.1.12 Temporary Adjustments due to Weather

[8.4.13 Temporary Adjustments due to Weather]

The Council will consider and may provide, after consultation with the U.S. Coast Guard and persons utilizing the fishery, temporary adjustments for access to the fishery by vessels otherwise prevented from harvesting because of weather or other ocean conditions affecting the safety of the vessels, except that the adjustment shall not adversely affect conservation efforts in other fisheries or discriminate among participants in the affected fishery. No adjustments due to weather are proposed at this time as the Council has no information from fishery participants or others to indicate that particular accommodations are needed to provide reasonable opportunity to harvest HMS. There are no quotas or allocations that could not be harvested due to poor weather.

6.1.13 Safety of Life at Sea

[8.4.14 Safety of Life at Sea]

National Standard 10 (NS-10) requires that conservation and management measures shall, to the extent practicable, promote the safety of human life at sea. The substantive requirements of NS-10 are fulfilled by Council, NMFS, USCG, and fishing industry consultation on the nature and extent of any adverse effects that proposed management measures may have on safety of human life at sea. The purpose of consultation is to identify and mitigate, to the extent practicable, any adverse effects. 50 CFR 600.355, which implements NS-10, provides lists of safety considerations and mitigation measures that could be considered. To fulfill NS-10, the Council will utilize existing Council and Council subgroup meeting procedures, and the framework provisions of the FMP. Except for automatic actions such as quota closures, the framework provisions require public comment and Council action before management actions are implemented. Safety and weather issues can be considered during the Council process. The USCG has a Council representative who regularly comments on proposed management measures. In addition, the USCG participates on the Council's Enforcement Consultants Committee, which is another forum for considering safety and weather issues. The HMS Management Team and Advisory Subpanel also hold public meetings where safety and weather concerns can be raised and addressed. Mitigation measures may be incorporated into pre-season and in-season actions under the framework procedures.

A NMFS regulation at 50 CFR 600.745 applies to any fishing vessel required to carry an observer as part of a mandatory observer program or carrying an observer as part of a voluntary observer program under the Magnuson-Stevens Act, MMPA (16 U.S.C. 1361 et seq.), the South Pacific Tuna Act of 1988 (16 U.S.C. 973 et seq.), or any other U.S. law. Observers may not depart on a fishing trip aboard a vessel that does not comply with United States Coast Guard safety requirements or that does not display a current commercial fishing vessel safety examination decal. All vessels required to carry an observer must meet Coast Guard safety requirements and display a current safety decal (issued within the previous two years). Vessels not meeting these requirements are deemed unsafe for purposes of carrying an observer and must correct deficiencies before departing port. The vessel owner or operator must also allow an observer to visually inspect any safety or accommodation requirement if requested. Observers are required to complete a pre-trip safety check of the emergency equipment and are encouraged to review emergency instructions with the operator before the vessel departs port.

6.2 Specific Conservation and Management Measures

[8.5 Initial Conservation and Management Measures of the FMP]

This section describes the initial specific management measures proposed by the Council to be implemented when the plan is was adopted. The adopted measures may be modified in the future, or new regulations may

be implemented, using framework adjustment procedures in the FMP. These measures would stay in effect until revised or removed by specific action.

The proposed measures or alternatives are described below specifically for the drift gillnet, longline, and purse seine fisheries only, because of the measures that would affect how those particular fisheries are conducted. On the other hand, the measures proposed for hook-and-line, harpoon, and recreational fisheries are largely administrative in nature, having to do with permits and logbooks that do not directly affect fishing operations. Management of recreational fishing, moreover, is essentially deferred to the states in this FMP, reflecting the mainly localized nature of sportfishing issues and values that are best addressed at that level. Although this FMP does have a proposed catch-and-release measure for the recreational fishery that could affect fishing practices, that program would be voluntary.

6.2.1 Drift Gillnet Fishery Management Measures

[8.5.1 Drift Gillnet Fishery Management Measures]

Background

The drift gillnet fishery for swordfish and shark (14" minimum mesh size) is managed under numerous complex and detailed federal and state regulations to protect the populations fished as well as the protected species incidentally taken. These regulations are described in Appendixes B and C to the original FMP FEIS (PFMC 2003), the latter being the California code for fishing swordfish and shark with minimum stretched mesh of 14 inches required. Briefly, the regulations (for ≥ 14 " stretched mesh only) drift gillnets are as follows:

Federal Regulations

Take Reduction Team (POCTRT) measures to protect marine mammals:

- Acoustic deterrent devices (pingers) are required on drift gillnets to deter entanglement of marine mammals.
- All drift gillnets must be fished at minimum depth below the surface of 6 fm (10.9 m).
- Skipper workshops may be required.
- Vessels must provide accommodations for observers when assigned.

Federal Turtle Conservation Closed Areas:

- Drift gillnet fishing may not be conducted:.
 - In the portion of the EEZ bounded by the coordinates 36° 18.5' N latitude (Point Sur), to 34°27' N latitude, 123° 35' W longitude (off CA); then to 129° W longitude; then north to 45° N latitude (off OR); then east to the point where 45° N latitude meets land (OR), through year 2003 from August 15 to November 15 (see map, Chapter 9 Figure 9-1);
 - In the portion of the EEZ south of Point Conception, California (34°27' N latitude) and west to 120° W longitude from August 15 to August 31 and again from January 1 through January 31 during a forecasted or occurring El Niño, as announced by NMFS³.

As of June 2003, a rule to modify the El Niño closure is being finalized. It proposes instead to A final rule was published December 16, 2003, at 68 FR 69967, changing 50 CFR § 223.206(d).to prohibit fishing during the months of June, July, and August, which NMFS has concluded offers more protection for loggerheads while having less

State Restrictions (applicable to vessels operating from the state's ports)

Participation restrictions:

• The California and Oregon limited entry programs for the swordfish/shark drift gillnet fisheries.

Gear restrictions (California):

- The maximum cumulative length of a shark or swordfish gill net(s) on the net reel of a vessel, on the dock of the vessel, and/or in the water at any time shall not exceed 6,000 ft in float line length, except that up to 250 fm of spare net (in separate panels not to exceed 100 fm) may be on board the vessel stowed in lockers, wells, or other storage.
- The use of quick disconnect devices to attach net panels is prohibited.
- Drift gillnets must be at least 14 inch stretch mesh.
- The unattached portion of a net must be marked by a pole with a radar reflector.

Mainland area restrictions/closures:

- Drift gillnets cannot be used:
 - In the EEZ off California from February 1 to April 30.
 - In the portion of the EEZ off California within 75 nm of the coastline from May 1 to August 14.
 - In the portion of the EEZ off California within 25 nm of the coastline from Dec. 15 through Jan. 31.
 - In the portion of the EEZ bounded by a direct line connecting Dana Point; Church Rock on Catalina Island; and Point La Jolla, San Diego County; and the inner boundary of the EEZ from August 15 through September 30 each year.
 - In the portion of the EEZ within 12 nm from the nearest point on the mainland shore north to the Oregon border from a line extending due west from Point Arguello.
 - East of a line running from Point Reyes to Noonday Rock to the westernmost point of southeast Farallon Island to Pillar Point.
 - In the portion of the EEZ within 75 nm of the Oregon shoreline from May 1 through August 14, and within 1000 fm the remainder of the year.
 - Off Washington (Washington does not authorize this HMS gear).

Channel Islands (California) closures:

- Drift gillnets cannot be used:
 - In the portion of the EEZ within six nm westerly, northerly, and easterly of the shoreline of San Miguel Island between a line extending six nm west magnetically from Point Bennett and a line extending six nm east magnetically from Cardwell Point and within six nm westerly, northerly, and easterly of the shoreline of Santa Rosa Island between a line extending six nm west magnetically from Sandy Point and a line extending six nm east magnetically from Skunk Point, from May 1 through July 31 each year.
 - In the portion of the EEZ within 10 nm westerly, southerly, and easterly of the shoreline of San Miguel Island between a line extending 10 nm west magnetically from Point Bennett and a line

impact on the fishery than a closure in January and August.

extending 10 nm east magnetically from Cardwell Point and within 10 nm westerly, southerly, and easterly of the shoreline of Santa Rosa Island between a line extending 10 nm west magnetically from Sandy Point and a line extending 10 nm east magnetically from Skunk Point from May 1 through July 31 each year.

- In the portion of the EEZ within a radius of 10 nm of the west end of San Nicolas Island from May 1 through July 31 each year.
- In the portion of the EEZ within six of the coastline on the northerly and easterly side of San Clemente Island, lying between a line extending six nm west magnetically from the extreme northerly end of San Clemente Island to a line extending six nm east magnetically from Pyramid Head from August 15 through September 30 each year.

The federal Turtle Conservation Closed Areas are based on recommendation from the Pacific Offshore Cetacean Take Reduction Team (POCTRT or TRT), which was modified by NMFS after considering fishery observer data and recent satellite telemetry tracking data obtained from two leatherback sea turtles that were tagged in Monterey Bay in September 2000; and on existing state restrictions that regulate drift gillnet gear and regulate drift gillnet use in certain times or places. In an effort to minimize the economic impact of the time and area closures, the above "modified" TRT recommendation was developed to provide access to the productive fishing grounds north of Point Conception, which is consistent with the intent of the TRT proposal, while still providing at least an equal, if not greater, level of protection for leatherback and loggerhead sea turtles. In addition, the modified TRT recommendation does not include the lowering of the net to at least 60 feet as recommended by the TRT because observer data (1990-2000) do not suggest that the lengthening of extenders to 60 ft would result in a definite decrease in leatherback interactions. The original trigger language identified by the TRT to extend the area closure in a southerly direction to Point Conception if a leatherback was observed was also removed because NMFS did not consider this extra precaution to be necessary based on the distribution of the turtles. Although the TRT recommended 36°15' N latitude as the southern boundary of the closed area, Point Sur was set as the southern boundary because it is a more recognizable landmark and only three miles north of 36° 15' N latitude. The diagonal line from Point Sur to 34° 27' N latitude, 123° 35' W longitude was developed by plotting the satellite tracking data of two leatherback turtles, keeping the southernmost turtle trajectory north of the diagonal line. The reason for this precaution is to protect a potential migratory corridor of leatherbacks departing Monterey Bay for western Pacific nesting beaches. NMFS hopes to learn more about this migratory corridor through additional satellite tag attachments on turtles leaving Monterey Bay, in order to minimize the impact of commercial fisheries on leatherbacks.

This FMP endorses or adopts in the FMP all federal conservation and management measures in place under the MMPA and ESA; adopts all state regulations for swordfish/shark drift gillnet fishing under Magnuson-Stevens authority except limited entry programs (which will remain under states' authority); modifies an OR closure inside 1000 fm (or way point equivalent) to be in effect year round; closes EEZ waters off WA to all drift gillnet fishers; and continues the current turtle protection closure north of Point Sur, CA to 45° N latitude (August 15 to November 15), and d During a forecasted or occurring El Niño event (August and January) a specified area south of Pt. Conception to 120° W longitude. Note: NMFS had issued a proposed and interim final rule to implement this January and August 15-31 El Niño closure stemming from the October 2000 Biological Opinion, but a modified rule is now being finalized, which would change the closure months to are is closed during June, July and August. NMFS has concluded that this modified closure offers more protection for loggerheads during El Niño periods, while having less impact on the fishery than the former closure in January and August. An analysis for this alternate closure will be included in the final rule. This final rule will likely be published by the time NMFS issues the proposed regulations to implement this FMP and therefore the FMP regulations should reflect this modified closure. It would prohibit fishing with drift gillnets in the CA/OR thresher shark/swordfish drift gillnet fishery in U.S. waters off southern California east of 120° W longitude, for the months of June, July, and August, when El Niño conditions are forecasted

or present off southern California. Rationale: The reason for this closure is existing federal and state regulations, including current states' drift gillnet time-area closures and gear restrictions (except for an Oregon spring-summer closure) were deemed appropriate for adopting intact. However, the Council concluded it was premature to federalize the states' limited entry programs, with its increase in federal costs and administrative burdens. Closures off Washington and Oregon are intended to protect the common thresher shark, sea turtles and marine mammals.

The FMP modifies the current state regulations to prohibit, year round, drift gillnet fishing for swordfish and sharks in EEZ waters off OR east of a line approximating the 1,000 fm curve (deleting the May-August prohibition within 75 nm) and prohibits HMS DGN fishing in all EEZ waters off WA. The state of Washington currently does not allow the use of drift gillnet gear and Oregon does not allow drift gillnets to target thresher shark, although DGN vessels have fished off both states and landed their catch in California.

6.2.2 Pelagic Longline Fishery Management Measures

[8.5.2 Pelagic Longline Fishery Management Measures]

The pelagic longline measures differ according to their application inside or outside the EEZ.

Inside the EEZ:

<u>This FMP</u> establishes a general prohibition on the use of pelagic longline gear in the EEZ (see also Legal Gear <u>Restrictions</u> <u>Alternative 3</u> Section 6.1.1 <u>and Chapter 9 section 9.2.4.1</u>, with reference to prohibition of longline gear inside the EEZ). <u>Rationale:</u> <u>This</u> avoids/prevents potential bycatch, protected species, and fishery competition problems by continuing the de facto longline prohibition throughout the EEZ.

Proposals for research or exempted fishing permit (EFP) use of longline gear under this prohibition <u>will</u> would be evaluated when the proposals are submitted, the latter according to EFP guidelines developed by the HMS management team (see Section 6.1.11, Exempted Fishing, Alternative 2).

Outside the EEZ:

N.B.: The Council's preferred alternative (Alternative 2) for these measures was disapproved by NMFS. The following measures are pursuant to a December 2003 supplement to the August 2003 FMP FEIS.

This is the proposed action for purposes of this FEIS. That is, the Measures proposed by the Council for longline fishing in waters west of 150° W longitude would be implemented, and they would be are supplemented by NMFS rules under the ESA to impose the same restrictions on longline vessels fishing outside the EEZ but east west of 150° W longitude. (N.B.: The text of the December 2003 supplement appears to be in error and is shown corrected). This is in anticipation that the reasonable and prudent alternative in a Biological Opinion being prepared pursuant to a Section 7 consultation under the ESA will require this action. This will result in implementation of all the elements listed below for all fishing on the high seas by West Coast longline fishing vessels.

Under this alternative, Longline vessels operating on the high seas outside the EEZ would be subject to the same controls that applyied to Hawaii-based longline fishing vessels holding longline permits in 2003. These are as follows:

1. Line clippers, dip nets, and bolt cutters meeting NMFS' specifications must be carried aboard each vessel for releasing turtles (specifications vary by vessel size);

HMS FMP Amendment 1 77 December 2006

- 2. A vessel may not use longline gear to fish for or target swordfish (*Xiphias gladius*) north of the equator (0° latitude); landing or possession of more than 10 swordfish per trip is prohibited.
- 3. The length of each float line possessed and used to suspend the main longline beneath a float must be longer than 20 m (65.6 ft or 10.9 fm).
- 4. From April 1 through May 31, a vessel may not use longline gear in waters bounded by 0° latitude and 15° N latitude, and 145° W longitude and 180° W longitude;
- 5. No light stick (any light emitting device for attaching underwater to the longline gear) may be possessed on board a vessel;
- 6. When a longline is deployed, no fewer than 15 branch lines may be set between any two floats (10 branch lines if using basket gear);
- 7. Longline gear must be deployed such that the deepest point of the main longline between any two floats, i.e., the deepest point in each sag of the main line, is at a depth greater than 100 m (328.1 ft or 54.6 fm) below the sea surface;
- 8. While fishing for management unit species north of 23° N latitude, a vessel must:
 - Maintain a minimum of two cans (each sold as 0.45 kg or 1 lb size) containing blue dye on board the vessel during a fishing trip;
 - Use completely thawed bait to fish for Pacific pelagic management unit species;
 - Use only bait that is dyed blue of an intensity level specified by a color quality control card issued by NMFS;
 - Retain sufficient quantities of offal for the purpose of discharging the offal strategically in an appropriate manner;
 - Remove all hooks from offal prior to discharging the offal;
 - Discharge fish, fish parts (i.e., offal), or spent bait while setting or hauling longline gear on the opposite side of the vessel from where the longline is being set or hauled;
 - Use a line-setting machine or line-shooter to set the main longline (unless using basket gear);
 - Attach a weight of at least 45 g to each branch line within 1 m of the hook; and
 - Remove the bill and liver of any swordfish that is incidentally caught, sever its head from the trunk and cut it in half vertically, and periodically discharge the butchered heads and livers overboard on the opposite side of the vessel from which the longline is being set or hauled.
- 9. Other measures⁴ for the proper release and handling of turtles and seabirds, the requirement for vessel operators to attend a protected species workshop each year, and the requirement for Vessel Monitoring Systems (VMS). VMS is required because the proposed action involves area-specific regulations.

_

⁴ Full description of all applicable measures are in 50 CFR Part 660, see 66 FR 63630 (turtles) and 67 FR 34408 (seabirds).

6.2.3 Purse Seine Fishery Management Measures

[8.5.3 Purse Seine Fishery Management Measures]

These measures pertain to the small purse seine vessels (< 364 mt carrying capacity) fishing HMS.

<u>This FMP</u> opens the entire EEZ to purse seine fishing. <u>Rationale</u>: With few data to suggest any potential harmful bycatch or gear conflicts, this action <u>would</u> provides additional opportunity for purse seiners to fish for bluefin tuna in those years when they travel in fishable schools off Oregon and Washington, and could raise a potential for purse seining for albacore in the northwest portion of the EEZ.

Purse seine fishers targeting HMS from any state <u>can</u> could fish anywhere in the EEZ, although there has been little interest in such fishing off Oregon and Washington.

6.2.4 Prohibit Sale of Certain Species (No-sale Marlin Provision)

[8.5.4 Prohibit Sale of Certain Species (No-sale Marlin Provision)]

This FMP prohibits the sale of striped marlin by vessels under PFMC jurisdiction.

<u>Rationale</u>: Greater regional and national net benefits are obtained from continuing coast-wide under federal authority the long standing, traditional policy (California) of reserving this species for sport use only.

Striped marlin is considered to have far greater value as a recreational rather than commercial target species, and is only available seasonally. Prohibiting its sale removes the incentive for its taking by commercial fishers.

6.2.5 Permits

[8.5.5 Permits]

Permits are a standard tool used in virtually all fishery management plans to support management by:

- enhancing or facilitating collection of biological, economic or social data.
- facilitating enforcement of laws and regulations.
- identifying those who would be affected by actions to prevent or reduce excess capacity in the fishery.
- providing information to meet international obligations.

A special kind of permit is for limited entry into a fishery. However, no limited entry systems are proposed at this time. Implementation of a limited entry program would require a plan amendment. The Council adopted a control date of March 9, 2000 for commercial and charter fisheries for HMS, in anticipation that a limited access program may be needed in the future.

Commercial Permits

<u>This FMP</u> requires a federal permit for HMS vessels with a specific endorsement for each gear type (harpoon, drift gillnet, surface hook and line, purse seine, and pelagic longline). The permit is to be issued to a vessel owner for each specific fishing vessel used in commercial HMS fishing. <u>Rationale</u>: This action is a practical procedure for tracking and controlling, by permits, commercial HMS fishing activities and the effects of regulations on those activities.

Regulations implementing the FMP would establish the permitting system and set the terms and conditions for issuing a permit. Initially, there will be no qualification criteria, such as minimum amount of landings, to obtain specific gear endorsements. Any commercial fisher may obtain the required gear endorsements. The permits and endorsements are subject to sanctions, including revocation, as provided by Section 308 (g) of the Magnuson-Stevens Act. Permit requirements could be changed in the future under the framework procedures (Section 5.1). This permit program alternative would not eliminate existing state permit or licensing requirements, or nor would-federal permits under the High Seas Fishing Compliance Act-be eliminated.

Recreational Permits

<u>This FMP</u> requires a federal permit for all commercial passenger recreational fishing vessels (CPFV) that fish for HMS, but an existing state permit or license for recreational vessels could meet this requirement. The Council <u>will would</u>, however, request states to incorporate in their existing CPFV permit systems an allowance for an HMS species endorsement on the permits so that statistics could be gathered on that segment of the HMS fishery. <u>Rationale</u>: This action is a practical procedure for tracking and controlling, by permits, recreational HMS fishing activities and the effects of regulations on those activities.

6.2.6 Reporting Requirements

[8.5.6 Reporting Requirements]

Background

The Magnuson-Stevens Act requires that FMPs specify the pertinent data which shall be submitted to the Secretary with respect to commercial, recreational, and charter fishing in the fishery, including, but not limited to, information regarding the type and quantity of fishing gear used, catch by species in numbers of fish or weight thereof, areas in which fishing was engaged in, time of fishing, number of hauls, and the estimated processing capacity of, and the actual processing capacity utilized by, United States fish processors (Sec. 303(a)(5)).

Catch, effort, and catch disposition data are critical for monitoring the fisheries, assessing the status of the stocks and fisheries, and evaluating the effectiveness of management. Data necessary for management of HMS have not been regularly or fully collected by state, federal and international agencies under existing provisions. HMS reporting requirements for basic catch-effort and bycatch are inconsistent among the states and the federal government and do not cover all HMS fisheries operations or do not collect all data needed for stock and fishery monitoring. The NMFS requires logbooks under the High Seas Fishing Compliance Act for all vessels fishing outside the U.S. EEZ (purse seine, surface hook-and-line, longline) and the formats of the logs are tailored to the fishery-specific needs. But the logbook requirements do not extend to fisheries in the EEZ. Logbooks are required for specific fisheries by non-federal authorities: the IATTC (purse seine, baitboat), California (drift gillnet, harpoon, charter/party), Oregon (developmental gillnet, developmental longline). No other HMS reporting requirements exist in Washington or Oregon (although voluntary logbooks for various HMS fisheries are accepted).

Current estimates indicate catch, effort and bycatch data are not captured for approximately 72% of the surface hook-and-line vessels fishing in the U.S. EEZ and an unknown percentage of the charter/party vessels operating from Oregon and Washington ports. In 2000, 28% of the estimated 710 surface hook-and-line vessels fishing in the EEZ submitted logbooks. Currently 77% of the charter/party vessels coast-wide submit logbooks. The remainder of the HMS fisheries report catch and effort and bycatch data in one format or another to some collecting authority with approximately 100% reporting rate. Not all currently collected data are available to PFMC on a timely basis or in a detailed format making contemporary monitoring of some HMS stocks and fisheries difficult or problematic. Bycatch/incidental catch reporting is not consistent among

fisheries and will need revision upon adoption of this FMP. PacFIN does not capture catch and effort data (allowing CPUE to be estimated), which is fundamental for stock assessment and monitoring and needed for preparation of SAFE documents.

All three states have far offshore fishery regulations that require fishers to declare when they plan to fish on the high seas. These fishers are then allowed to fish outside the EEZ, but cannot fish inside the EEZ during the same trip. All three states have exceptions for albacore troll vessels. The FMP does not propose federal regulations addressing declarations, because the state requirements are adequate.

<u>This FMP</u> requires all commercial and recreational party or charter/CPFV fishing vessels to maintain and submit logbooks to NMFS. State or existing federal logbooks could meet this requirement as long as essential data elements are present, and data are available to NMFS subject to a data exchange agreement. Authorizes adjustment of reporting requirements under a framework process. <u>Rationale:</u>—This action is a practical procedure for obtaining commercial (including CPFV) catch and effort data for a standardized NMFS data base on West Coast fisheries.

The operator of any commercial fishing vessel and any charter vessel fishing for HMS is would be required to maintain on board an accurate and complete record of catch, effort and other data on logbook forms provided by NMFS or a state agency. The original logbook form for each day of the fishing trip must be submitted to either the Southwest Regional Administrator of NMFS or the appropriate state management agency. Existing state or federal logbook forms may be used. These include logbooks required by: 1) the Tuna Conventions Act, the FMP for Pelagic Fisheries of the Western Pacific Region, the High Seas Fishing Compliance Act, and any logbook required by California, Oregon or Washington. These logbook forms can be found in the HMS FMP FEIS (PFMC 2003), Appendix D. Information required to be submitted on logbooks may be revised in the future. Existing state reporting requirements, including those for landing receipts, would remain in effect.

6.3 Domestic Annual Harvest (DAH), Total Allowable Level of Foreign Fishing (TALFF), and Domestic Annual Processing (DAP)

[8.7 Domestic Annual Harvest (DAH), Total Allowable Level of Foreign Fishing (TALFF), and Domestic Annual Processing (DAP)]

The Magnuson-Stevens Act at 16 U.S.C. §1853(a)(4) requires that each fishery management plan assess and specify 1) the capacity and extent to which U.S. fishing vessels, on an annual basis, will harvest the OY from the fishery (DAH); 2) the portion of the OY which, on an annual basis, will not be harvested by U.S. fishing vessels and can be made available for foreign fishing (TALFF); and 3) the capacity and extent to which U.S. fish processors, on an annual basis, will process that portion of the OY that will be harvested by U.S. fishing vessels (DAP). Regulations implementing the Magnuson-Stevens Act at 50 C.F.R. § 600.516 further define the total allowable level of foreign fishing, as—with respect to any fishery subject to exclusive U.S. fishery management authority (i.e., the portion of the fishery that occurs within the U.S. EEZ)—that portion of the OY of such fishery that will not be caught by U.S. vessels.

All species in the management unit of this FMP are highly migratory and range far beyond the EEZ. As presently defined, the OY for each species is based on MSY for the entire stock, both within and beyond the U.S. EEZ. However, the U.S. domestic fleet harvests only a small portion of the OY, and only a small portion of the U.S. harvest is taken in the EEZ. The rest of the U.S. harvest is taken beyond the EEZ.

Presently, no highly migratory species in excess of U.S. harvest capacity are available for foreign fishing (TALFF) in the EEZ. The DAH of HMS from 1995 through 1999 has averaged 24,349 mt (Chapter 2, Table 2-1). During this period, an average of 1,074 vessels landed HMS on the West Coast (Chapter 2, Table 2-64). The amount of fishing gear actually deployed on an annual basis to take management unit species depends on

availability of the resource. In all instances, the harvesting capacity of the U.S. fleet along the West Coast exceeds the amount of the resource available in the EEZ.

Similarly, no HMS are available for foreign processing. In Appendix A, the FMP documents the characteristics of 20 HMS communities, including the number of processors/buyers in each area. U.S. processors process fish caught within and outside the EEZ by U.S. vessels, and import additional HMS to meet market demand. Therefore, the capacity and extent of domestic annual processing (DAP) exceeds the amount of HMS harvested by U.S. vessels in the EEZ.

A review of the capacity and extent of domestic annual harvest and processing will be included in the annual SAFE document.

7.0 ESSENTIAL FISH HABITAT (EFH)

7.1 Background

[4.1 Introduction and Need for Action]

Section 303(a)(7) of the Magnuson-Stevens Act, 16 U.S.C. §§ 1801 et seq., as amended by the Sustainable Fisheries Act in 1996, requires that fishery management plans (FMPs):

Describe and identify essential fish habitat, minimize to the extent practicable adverse effects on such habitat caused by fishing and identify other actions to encourage the conservation and enhancement of such habitat.

The Magnuson-Stevens Act provides the following definition:

The term 'essential fish habitat' means those waters and substrate necessary to fish for spawning, breeding, feeding or growth to maturity. (16 U.S.C. § 1802 (10)).

The essential fish habitat (EFH) regulations (at 50 C.F.R. 600 Subpart J) provide additional interpretation of the definition of essential fish habitat:

'Waters' include aquatic areas and their associated physical, chemical, and biological properties that are used by fish, and may include aquatic areas historically used by fish where appropriate; 'substrate' includes sediment, hard bottom, structures underlying the waters, and associated biological communities; 'necessary' means the habitat required to support a sustainable fishery and the managed species' contribution to a healthy ecosystem; and 'spawning, breeding, feeding, or growth to maturity' covers a species' full life cycle.

The NMFS guidelines intended to assist councils in implementing the EFH provision of the Magnuson-Stevens Act set forth the following four broad tasks:

- Identify and describe EFH for all species managed under an FMP;
- Describe adverse impacts to EFH from fishing activities;
- Describe adverse impacts to EFH from non-fishing activities; and
- Recommend conservation and enhancement measures to minimize and mitigate the adverse impacts to EFH resulting from fishing and non-fishing related activities

The EFH regulations require that EFH be described and identified within the U.S. Exclusive Economic Zone (EEZ) for all life stages of each species in a fishery management unit if they occur within that zone. FMPs must describe EFH in text and/or tables and figures which provide information on the biological requirements for each life history stage of the species. According to the EFH regulations, an initial inventory of available environmental and fisheries data sources should be taken to compile information necessary to describe and identify EFH and to identify major species-specific habitat data gaps. The EFH regulations also suggest that where possible, FMPs should identify Habitat Areas of Particular Concern (HAPCs) within EFH for habitats which satisfy the criteria of being 1) sensitive or vulnerable to environmental stress, 2) are rare, or are 3) particularly important ecologically.

Conservation and enhancement measures may be recommended by the National Marine Fisheries Service

(NMFS) during consultation with federal agencies, as required by section 305(b) of the Magnuson-Stevens Act, on projects which may potentially impact HMS EFH. Specific conservation measures, however, will be developed on a case-by-case basis. NMFS' authority includes the direct management of activities associated with fishing for marine, estuarine, and anadromous resources; NMFS' role in federal interagency consultations with regard to non-fishing threats is, more often than not, advisory. This document does not assume any new authority or regulatory role for NMFS in the control of non-fishing activities beyond the statutory requirements to recommend measures to conserve living marine resources, including their habitats.

[8.4.3 Essential Fish Habitat (EFH)]

This chapter identifies and describes EFH for management unit species. Improved descriptions of EFH may be possible with more basic research on life history, habitat use, behavior and distribution of life stages. Research also is needed to identify Habitat Areas of Particular Concern (HAPC). This FMP authorizes changes to the identification and description of EFH, and of HAPCs, as new information is collected.

The FMP also authorizes the adoption of management measures to minimize adverse effects on EFH from fishing when there is evidence for such effects. Presently, however, there is no clear evidence of adverse impacts from any fisheries' practices or gear on HMS EFH. Management measures to prevent, mitigate, or minimize adverse effects from fishing activities include, but are not limited to:

<u>Fishing gear restrictions</u>: Seasonal and areal restrictions on the use of specified gear; gear modifications to allow escapement of particular species or particular life stages (e.g., juveniles); prohibitions on the use of explosives and chemicals; prohibitions on anchoring or setting gear in sensitive localities; and prohibitions on fishing activities that cause significant physical damage in EFH.

<u>Time/area closures</u>: Closing areas to all fishing or specific gear types during spawning, migration, foraging, and nursery activities; and designating zones for use as marine protected areas to limit adverse effects of fishing practices on certain vulnerable or rare areas/species/life history stages.

<u>Harvest limits</u>: Limits on the take of species that provide structural habitat for other species assemblages or communities, and limits on the take of prey species.

<u>This FMP</u> adopts species and stage-specific Essential Fish Habitat designations for individual Management Unit Species as described in Section 7.2 and <u>Appendix F</u>. <u>Rationale</u>: Designating EFH according to the best understanding of species' requirements enables informed assessments of the impacts of habitat alterations or disturbances.

7.2 Description of Designated EFH by Species

[4.6 Description Of Designated EFH by Species]

In general, the management unit species are found in temperate waters within the Pacific Council's region. Variations in the distribution and abundance of the management unit species are affected by ever-changing oceanic environmental conditions including water temperature, current patterns and the availability of food. Sea surface temperatures and habitat boundaries vary seasonally and from year to year, with some HMS much more abundant from northern California to Washington waters during the summer and warm waters years than during winter and cold water years, due to increased habitat availability within the EEZ. There are large gaps in the scientific knowledge about basic life histories and habitat requirements of a few management unit species. The migration patterns of the stocks in the Pacific Ocean are poorly understood and difficult to categorize despite extensive tagging studies for many species. Little is known about the distribution and habitat requirements of the juvenile life stages of tuna and billfish after they leave the plankton until they

HMS FMP Amendment 1

recruit to fisheries. Very little is known about the habitat of different life stages of most highly migratory species which are not targeted by fisheries (e.g., certain species of sharks). For these reasons, the Council recommends a precautionary approach in designating EFH for the management unit species

7.2.1 Common Thresher Shark

[4.6.1 Essential Fish Habitat for Common Thresher Shark:]

Based on California drift gill net logbook (1981-1991); drift net observer data (1990-1999); Oregon driftnet logbook data 1991-2001. Food habit information from Stick and Hreha (1989), Bedford (Bedford and Haugen 1992) /d) Preti et al. (2001).

- Neonate/early juveniles (< 102 cm FL): Epipelagic, neritic and oceanic waters off beaches, in shallow bays, in near surface waters from the U.S.-Mexico EEZ border north to off Santa Cruz (37° N latitude) over bottom depths of 6 to 400 fm, particularly in water less than 100 fm deep and to a lesser extent further offshore between 200-300 fm. Little known of the food of early juveniles; presumably feeds on small northern anchovy and other small, schooling fishes and invertebrates.
- Late juveniles/subadults (> 101 cm FL and < 167 cm FL): Epipelagic, neritic and oceanic waters off beaches and open coast bays and offshore, in near-surface waters from the U.S.-Mexico EEZ border north to off Pigeon Point, California (37° 10' N latitude) from the 6 fm to 1400 fm isobaths. Known to feed primarily on northern anchovy, Pacific hake, Pacific mackerel and sardine; secondarily on a variety of other fishes, squid and pelagic red crab (warm water years). Northern anchovy especially important for juvenile fish < 160 cm FL.
- Adults (> 166 cm FL): Epipelagic, neritic and oceanic waters off beaches and open coast bays, in near surface waters from the U.S.-Mexico EEZ border north seasonally to Cape Flattery, WA from the 40 fm isobath westward to about 127° 30' W longitude. north of the Mendocino Escarpment and from the 40 to 1900 fm isobath south of the Mendocino Escarpment. Known to feed primarily on northern anchovy, Pacific hake, Pacific mackerel and sardine; secondarily on a variety of other fishes, squid and pelagic red crab (warm water years).

7.2.2 Pelagic Thresher Shark

[4.6.2 Essential Fish Habitat for Pelagic Thresher Shark]

Based on California drift gill net logbook (1981-1991) and drift net observer data (1990-1999).

- Neonate/early juveniles (< 137 cm FL): There is no evidence of successful nursery habitat within the EEZ, presumably pupping takes place to the south off Mexico closer to the center of this species' distribution. Nothing known of diet; presumably feeds on small schooling fishes and squids
- Late juveniles/subadults (> 136 cm FL and < 162 cm FL): Epipelagic and predominantly oceanic waters along coastal California from the U.S.-Mexico border as far north as 34° N latitude, from the 100 fm isobath about out to the Santa Rosa-Cortes Ridge, particularly between San Diego and Long Beach, California. (Line extends south from Ridge to a point on the EEZ boundary at 31° 36' N latitude and 118° 45' W longitude). Associates with sea surface temperatures of 21°C or warmer; nothing known of diet; presumably feeds on small schooling fishes and squids
- Adults (≥ 161 cm FL, predominantly adult females): Epipelagic and predominantly oceanic waters along coastal California from the U.S. Mexico border as far north as 34° N latitude, from the 100 fm

HMS FMP Amendment 1 85 December 2006

isobath about out to the Santa Rosa-Cortes Ridge, particularly between San Diego and Long Beach, California. (Line extends south from Ridge to a point on the EEZ boundary at 31° 36' N latitude and 118° 45' W longitude). Associates with sea surface temperatures of 21°C or warmer. Nothing known of diet; presumably feeds on small pelagic schooling fishes and squids e, in near surface waters from the U.S.-Mexico EEZ border north to off Pigeon Point, California.

7.2.3 Bigeye Thresher Shark

[4.6.3 Essential Fish Habitat for Bigeye Thresher Shark]

Based on California drift gill net logbook (1981-1991); drift net observer data (1990-1999); (Nakano and Matsunaga 1997). Diet information from Fitch and Craig (1964) and Ramon and Preti (SWFSC, NMFS, pers. commun., unpub. data, 9/2000).

- Neonate/early juveniles (~ 90 to 115 cm FL, 0 to 2 and 3 yr olds): These size classes are not known to occur in U.S. West Coast EEZ.
- Late juveniles/subadults (> 115 cm FL and < 155 cm FL males and < 189 cm females): Coastal and oceanic waters in epi- and mesopelagic zones from the U.S.-Mexico border north to 37° N latitude off Davenport, California. South of 34° N latitude from the 100 fm isobath to the 2000 fm and north of 34° N latitude the 800 fm isobath out to the 2200 fm isobath. Nothing known of diet in our region; presumably feeds on pelagic fishes and squids.
- Adults (> 154 cm FL males and > 188 cm FL females): Coastal and oceanic waters epi-and mesopelagic zones from the U.S.-Mexico border north to 45° N latitude off Cascade Head, Oregon. In southern California south of 34° N latitude from the 100 fm isobath out to the 2000 fm isobath. North of 34° N latitude from the 800 fm isobath out to the outer EEZ boundary. Little known of the diet in our region; presumably feeds on pelagic fishes and squids, including Pacific hake and king-of-the-salmon.

7.2.4 Shortfin Mako Shark

[4.6.4 Essential Fish Habitat for Shortfin Mako Shark:]

Based on California drift gill net logbook (1981-1991); drift net observer data (1990-1999); Oregon driftnet logbook data 1991-2001; longline and gillnet catch data from Nakano (1994); California Department of Fish and Game tagging data; Holts and Bedford (1993); and Casey and Kohler (1992). Food habits information from Hanan et al. (1993); Eschmeyer et al. (1983); D. Holts (NMFS, SWFSC La Jolla, pers. comm. 10/16/2000).

- Neonate/early juveniles (< 101 cm FL): Oceanic and epipelagic waters of the U.S. West Coast from the 100 fm isobath out to the 2000 fm isobath (and possibly beyond) from the Mexico border to Point Pinos, CA, especially the Southern Calif. Bight, from the 1000 fm isobath out to 2000 fm isobath from Monterey Bay north to Cape Mendocino; and from the 1000 fm isobath out to the EEZ boundary north of Cape Mendocino to latitude 46° 30' N latitude. Occupies northerly habitat during warm water years. Nothing documented on food of neonates; presumably feeds on small pelagic fishes.
- Late juveniles/subadults (> 100 cm FL and < 180 cm FL males and < 249 cm FL females): Oceanic and epipelagic waters from the U.S.-Mexico EEZ border north to 46° 30' N latitude from the 100 fm isobath out to the EEZ boundary north to San Francisco (38° N latitude), and from 1000 fm out to the

EEZ boundary north to San Francisco (38° N latitude) and from 1000 fm out to the EEZ boundary north of San Francisco. Shortfin make off the West Coast reportedly feed on mackerel, sardine, bonito, anchovy, tuna, other sharks, swordfish and squid. Since the large majority of makes within the EEZ are juveniles, presumably this diet refers to primarily to juveniles and subadults.

• Adults (> 179 cm FL males and > 248 cm FL females--Most adults within the U.S. West Coast EEZ are males.): Epipelagic oceanic waters from the U.S.-Mexico EEZ border north to 46° 30' N latitude extending from the 400 fm isobath out to the EEZ boundary south of Point Conception, from 1000 fm isobath out to the EEZ boundary and beyond north of Point Conception, and from the 1000 fm isobath out to the EEZ boundary and beyond, North of Point Conception, CA. Little is known of diet of large adults. Two adult shortfin make over 250 cm TL were found to contain remains of a harbor seal, common dolphin, small sharks, and marlin (D. Holts, NMFS, SWFSC La Jolla, pers. comm. 10/16/2000). As with juveniles, presumably mackerel, sardine, bonito, anchovy, tunas, squid and swordfish may also be taken by adults, but existing published information on diet in our region is not broken down by make size.

7.2.5 Blue Shark

[4.6.5 Essential Fish Habitat for Blue Shark]

Based on California drift gill net logbook (1981-1991); drift net observer data (1990-1999); Nakano and Nagasawa (1996); and Nakano (1994). Diet information based on Tricas (1979); Harvey (1989); and Brodeur et al. (1987).

- Neonate/early juveniles (< 83 cm FL): Epipelagic, oceanic waters from the U.S.-Mexico border north to the U.S.-Canada border from the 1000 fm isobath seaward to the outer boundary of the EEZ and beyond; extending inshore to the 100 fm isobath south of 34° N latitude. Size-specific information on diet of neonates is not available for our region.
- Late juveniles/subadults (> 82 cm FL and < 167 cm FL males and < 153 cm FL females): Epipelagic, oceanic waters from the U.S.-Mexico border north to 37° N latitude (off Santa Cruz, CA) from the 100 fm isobath seaward to the outer boundary of the EEZ and beyond; and north to the U.S.-Canada border from the 1000 fm isobath seaward to the EEZ outer boundary. Within the U.S. West Coast EEZ known to feed on northern anchovy, Pacific hake, squid, spiny dogfish, Pacific herring, flatfishes, and opportunistically on surface-swarms of the euphausiid, *Thysanoessa spinifera*, and inshore spawning aggregations of market squid, *Loligo opalescens*.
- Adults (> 166 cm FL males and > 152 cm FL females): Epipelagic, oceanic waters from the U.S.-Mexico border north to the U.S.-Canada border from the 1000 fm isobath seaward to the outer boundary of the EEZ and beyond; extending inshore to the 200 fm isobath south of 37° N latitude off Santa Cruz, CA. Although diet information is lacking for fish of this specific size group, blue sharks in coastal waters off the U.S. West Coast reportedly feed on northern anchovy, Pacific hake, squid, spiny dogfish, herring, flatfishes, and opportunistically on surface-swarms of the euphausiid, *Thysanoessa spinifera*, and inshore spawning aggregations of market squid, *Loligo opalescens*.

7.2.6 Albacore Tuna

[4.6.6 Essential Fish Habitat for Albacore Tuna]

Based on drift net observer data (1990-1999); California Commercial Passenger Fishing Vessel data; and Saito (1973); Laurs et al. (1974); Laurs and Lynn (1991); Bartoo and Forman (1994); and Hanan et al. (1993).

HMS FMP Amendment 1 87 December 2006

Diet information from Iverson (1962) and Pinkas et al. (1971).

- Eggs and Larvae No habitat within the U.S. West Coast EEZ.
- Juvenile < 85 cm FL. Oceanic, epipelagic waters generally beyond the 100 fm isobath from the U.S.-Mexico EEZ border north to U.S.-Canada border, and westward to the outer edge of the EEZ boundary. Habitat concentrations off southern and central California and the area of the Columbia River Plume area. Reported to feed opportunistically, predominantly on fishes (e.g., Pacific saury) and squids. Associated with SSTs between 10°C and 20°C in waters of the North Pacific Transition Zone in dissolved oxygen saturation levels greater than 60%. Smaller (younger) fish are known to have a higher proportion of squid in their diet. In our region, may aggregate in the vicinity of upwelling fronts to feed on small fishes (northern anchovy, saury, rockfish spp., Myctophids, barracudina), squids (e.g., Loligo, Gonatus and Onychoteuthis sp.) and crustaceans (Sergestid shrimp, pelagic red crab, *Phronima* amphipods, euphausiids).
- Adult > 84 cm FL. Oceanic, epipelagic waters generally beyond the 100 fm isobath from the U.S.-Mexico EEZ border north to U.S.-Canada border, and westward to the outer edge of the EEZ boundary. Associated with SSTs between 14°C and 25°C in waters of the North Pacific Transition Zone in dissolved oxygen saturation levels greater than 60%. Reported to feed opportunistically, predominantly on fish (e.g., Pacific saury) and squid. Large fish tend to prey increasing more on fish and less on squid.

7.2.7 Bigeye Tuna

[4.6.7 Essential Fish Habitat for Bigeye Tuna]

Based on California drift gill net observer data (1990-1999); California Commercial Passenger Fishing Vessel data; Kikawa (1957; 1961); and Alverson and Peterson (1963).

- Eggs and Larvae No habitat within the U.S. West Coast EEZ.
- Juvenile < 100 cm FL. Oceanic, epipelagic and mesopelagic waters beyond the 200 fm isobath out to the EEZ boundary from the U.S.-Mexico EEZ border north to Point Conception, CA, some years extending northward to Monterey Bay (37° N latitude). Associated with SSTs between 13°C and 29°C with optimum between 17°C and 22°C. Habitat concentrated in the Southern California Bight primarily south of 34° N latitude from the 100 fm isobath out to the 1000 fm isobath. Nothing is known of the diet of juvenile bigeye in the U.S. West Coast EEZ.
- Adult -> 100 cm FL. Oceanic, epipelagic and mesopelagic waters beyond the 200 fm isobath out to the EEZ boundary from the U.S.-Mexico EEZ border north to Point Conception, CA, some years extending northward to Monterey Bay (37° N latitude). Associated with SSTs between 13°C and 29°C with optimum between 17°C and 22°C. Habitat concentrated in the Southern California Bight primarily south of 34° N latitude from the 100 fm isobath out to the 1000 fm isobath. Nothing is known of diet of adult bigeye in the U.S. West Coast EEZ.

7.2.8 Northern Bluefin Tuna

[4.6.8 Essential Fish Habitat for Northern Bluefin Tuna]

Based on California drift gill net observer data (1990-1999); Oregon driftnet logbook data, 1992-2001; Uosaki and Bayliff (1999); Bayliff (1994); Harada (1980). Food habits based on Pinkas et al. (1971) and

HMS FMP Amendment 1 88 December 2006

Bayliff (1994).

- Eggs and Larvae No habitat within the U.S. West Coast EEZ.
- Juvenile < 150 cm FL and 60 kg, Bayliff (1994); Harada (1980). Oceanic, epipelagic waters beyond the 100 fm isobath from the U.S.-Mexico EEZ border north to U.S.-Canada border, and westward to the outer edge of the EEZ boundary. Associated with SST between 14°C and 23°C. Northerly migratory extension appears dependent on position of the North Pacific Subarctic Boundary. A major prey item of juvenile bluefin in our region is the northern anchovy; other food items reported from off southern California include saury, market squid, (up to 80% of stomach contents by volume), saury, squid, and hake. May feed on pelagic red crab when this species occurs in the EEZ, since it is a significant component of the diet off Mexico.
- Adult (≥ 150 cm FL and 60 kg, Bayliff (1994); Harada (1980). No regular habitat within the U.S.
 West Coast EEZ, although large fish are occasionally caught in the vicinity of the Channel Islands off
 Southern California and rarely off the central California coast. Adult prey items are squids and a
 variety of fishes including anchovies, herring, pompanos, mackerel, and other tunas.

7.2.9 Skipjack Tuna

[4.6.9 Essential Fish Habitat for Skipjack Tuna]

Based on California drift gill drift net observer data (1990-1999); California Commercial Passenger Fishing Vessel data; Matsumoto et al. (1984) and IATTC (2001). Diet information based largely on Alverson (1963).

- Eggs and Larvae No habitat within the U.S. West Coast EEZ.
- Juvenile No habitat within the U.S. West Coast EEZ.
- Adult Oceanic, epipelagic waters beyond the 400 fm isobath out to the EEZ boundary from the U.S.-Mexico EEZ border northward to Point Conception, CA, and northward beyond the 1000 fm isobath north to about 40° N latitude. Associated with SSTs between 18°C and 20°C and dissolved oxygen level ≥ 3.5 ppm. Habitat concentrated, esp. in warm years, in the Southern California Bight primarily south of 33° N latitude. Off Baja California, Mexico and southern California, pelagic red crab and northern anchovy are important constituents of the diet. Euphausiids, Pacific saury and squid are also taken.

7.2.10 Yellowfin Tuna

[4.6.10 Essential Fish Habitat for Yellowfin Tuna]

Based on California Commercial Passenger Fishing Vessel data; drift gill net observer data (1990-1999); Uosaki and Bayliff (1999); Block et al. (1997); IATTC (1990; 2000); Schaefer (1998); N. Bartoo (SWFSC, NMFS, La Jolla, CA pers. comm.). Diet information based largely on Alverson (1963).

- Eggs and Larvae No habitat within the U.S. West Coast EEZ.
- Juvenile females: < 92 cm FL; males: < 69 cm FL. Oceanic, epipelagic waters from the U.S.-Mexico EEZ border north to Point Conception, CA, some years extending northward to Monterey Bay (37° N latitude). South of Pt Conception from the 100 fm isobath out to the EEZ boundary; north of Point Conception from 300 fm isobath out to the EEZ boundary. Associated with SSTs

between 18° to 31°C. Pelagic red crab is an important constituent of the diet off the west coast of Baja California, Mexico, and southern California (warm water years), and, secondarily, northern anchovy. Cephalopods also occur in the diet less frequently.

• Adult - females: ≥ 92cm FL; males: ≥ 69 cm FL. Adult yellowfin tuna do not regularly occupy habitat within the U.S. West Coast EEZ.

7.2.11 Striped Marlin

[Essential Fish Habitat for Striped Marlin]

Based on Uosaki and Bayliff (1999); California drift net observer data (1990-1999 and angler tag-release data (D. Holts and D. Prescott, pers. comm. NMFS, SWFSC, La Jolla, CA), and diet information from Hubbs and Wisner (1953), Nakamura (1985), Ueyanagi and Wares (1975), and Holts (2001).

- Eggs and Larvae No habitat within the U.S. West Coast EEZ.
- Juvenile No regular habitat within the U.S. West Coast EEZ.
- Adult > 150 cm EFL or 171 JFL. Oceanic, epipelagic waters of the Southern California Bight, above the thermocline, from the 200 fm isobath from the U.S.-Mexico EEZ border to about 34° 09' N latitude (Pt. Hueneme, CA), east of the Santa Rosa-Cortes Ridge (a line from South Point, Santa Rosa Island, southeast to the EEZ boundary at approx. 31° 36' N latitude and 118° 45' W longitude). Preferred water temperature bounded by 68° to 78°F (20-25°C). Food species off California include Pacific saury, northern anchovy, Pacific sardine, jack mackerel, squid and pelagic red crab.

7.2.12 Swordfish

[4.6.12 Essential Fish Habitat for Swordfish]

Based on California drift gill net observer data (1990-1999); Oregon driftnet logbook data, 1991-2001; and DeMartini et al. (2000); diet information from Fitch and Lavenberg (Fitch and Lavenberg 1971) Mearns et al. (Mearns, *et al.* 1981) and Markaida and Sosa-Nishizaki (Markaida and Sosa-Nishizaki 1998).

- Eggs and Larvae No habitat within the U.S. West Coast EEZ.
- Juvenile (Males < 102 EFL or 118 cm JFL; females < 144 cm EFL or < 163 JFL). Oceanic, epipelagic and mesopelagic waters from the U.S.-Mexico EEZ border north to 41° N latitude. In the Southern California Bight primarily south of the Santa Barbara Channel Islands from the 400 fm isobath out to the EEZ boundary. North of Point Conception from the 1000 fathom isobath westward to the EEZ outer boundary and northward to 41° N latitude. Food species within the U.S. West Coast EEZ have not been documented for this size category. Diet is thought to be largely opportunistic on suitable-sized prey. Off southern California, swordfish of unspecified size are reported to feed on Pacific hake, northern anchovy, squid, Pacific hake, jack mackerel, and shortbelly rockfish; squids are also important prey off western Baja California, Mexico
- (Males > 102 cm EFL or 117 JFL; females > 144 cm EFL or 162 JFL): Oceanic, epipelagic and mesopelagic waters out to the EEZ boundary inshore to the 400 fm isobath in southern and central California from the U.S.-Mexico EEZ border north to 37° N latitude; beyond the 1000 fm isobath northward to 46° 40′ N latitude. Food species within the U.S. West Coast EEZ have not been documented for this size category. Off southern California, swordfish of unspecified size are

reported to feed on Pacific hake, northern anchovy, squid, Pacific hake, jack mackerel, and shortbelly rockfish; squids are also important prey off western Baja California, Mexico. Large swordfish are capable of foraging in deep water and may also feed on mesopelagic fishes.

7.2.13 Dorado or Dolphinfish

[4.6.13 Essential Fish Habitat for Dorado or Dolphinfish]

Based on California Commercial Passenger Fishing Vessel catches; Norton (1999); and Ambrose (1996). Diet information based on Eschmeyer et al. (1983) and Palko at al. (1982).

- Spawning, eggs and larvae (< 13.7 cm FL): Primarily outside of the U.S. West Coast EEZ. Spawning restricted to water ≥ 24°C; off southern Baja California, Mexico, with peak larval production in August and September (Ambrose 1996).
- Juveniles and subadults (> 13.6 cm FL and < 35 cm FL): Epipelagic (≤ 30 m deep) and predominantly oceanic waters offshore the 6 fm isobath along coastal California from the U.S.-Mexico border generally as far north as Point Conception, CA (34° 34' N latitude) and within the U.S. West Coast EEZ primarily east of the Santa Rosa-Cortes Ridge. (Line extends from Point Conception south-southeast to a point on the EEZ boundary at 31° 36' N latitude and 118° 45' W longitude). Prefers sea surface temperatures 20°C and higher during warm water incursions. Nothing documented on the diet of juvenile dolphin within the EEZ; presumably feeds on other epipelagic fishes (e.g, small flying fish), crustaceans and squids.</p>
- Adults (> 34 cm FL): Epipelagic (≤ 30 m deep) and predominantly oceanic waters offshore the 6 fm isobath along coastal California from the U.S.-Mexico border generally as far north as Point Conception, CA (34° 34' N latitude) and within the U.S. West Coast EEZ primarily east of the Santa Rosa-Cortes Ridge. (Line extends from Point Conception south-southeast to a point on the EEZ boundary at 31° 36' N latitude and 118° 45' W longitude). Prefers sea surface temperatures 20°C and higher during warm water incursions. Nothing is known of the diet of adult dolphin within the U.S. EEZ, but in the Pacific, adult common dolphin are reportedly mainly piscivorous, with flying fish being the most important in volume and occurrence.

7.3 Habitat Areas Of Particular Concern (HAPCs)

[4.4 Habitat Areas Of Particular Concern (HAPCs)]

There are no HAPCs designated at this time, but through this FMP, a framework is authorized to ensure review and updating of EFH based on new scientific evidence or other information as well as incorporation of new information on HMS HAPCs as it becomes available in the future.

Reviewing and identifying HAPCs would entail additional management costs and an increase in data needs to survey and determine HAPC (such as shark pupping grounds), and for periodically reviewing and updating EFH designations. But incorporating a framework should save costs in the long run by avoiding the necessity of having to go through the amendment process every time new data necessitated revision. There may be some inconsistency with the Western Pacific FMP, which has a different type of framework relating to EFH, but the WPFMC management area also has regional differences in habitat utilization and a different plan development design and history.

HMS FMP Amendment 1 91 December 2006

Research is needed to identify HAPCs, such as shark pupping grounds, key migratory routes, feeding areas, and areas of concentration of large adult females. The Council recommends adoption of EFH designations as presented without identification of HAPCs at this time, because of lack of information on specific habitat dependencies for species that may occupy critical habitat in the EEZ, such as the more coastal-occupying sharks. Some of the more transitory MUS that invade the region only at the far fringes of their distributions (e.g., the tropical tunas and dorado), probably do not occupy habitat within the EEZ essential to the health and survival of their populations. If HAPCs of these species, and those of others that have more regional distributions, become identified in the future (such as pupping areas of thresher and mako sharks), it is recommended that the Council make every effort to protect them, especially if found to be concentrated in localized definable areas.

7.4 Effects of Fishing Activities on Fish Habitat

[4.5.6 Effects of Fishing Activities on Fish Habitat]

Section 600.815(a)(2) of the final rule lists the mandatory contents of FMPs regarding fishing activities that may adversely affect EFH. The adverse effects from fishing activities may include physical, chemical, or biological alterations of the substrate, and loss of, or injury to, benthic organisms, prey species and their habitat, and other components of the ecosystem. FMPs must include management measures which minimize adverse effects on EFH from fishing, to the extent practicable, and identify conservation and enhancement measures. FMPs must also contain an assessment of the potential adverse effects of all fishing activities in waters described as EFH. In completing this assessment, councils should use the best scientific information available, as well as other appropriate information sources, as available. This assessment should consider the relative impacts of all fishing gears and practices used in EFH on different types of habitat found within EFH. The assessment should also consider the establishment of research closure areas and other measures to evaluate the impact of any fishing activity that alters EFH.

Councils must act to minimize, prevent, or mitigate any adverse effects from fishing activities, to the extent practicable, if there is evidence that a fishing activity is having an identifiable adverse effect on EFH. In determining whether it is practicable to minimize an adverse effect from fishing, councils should consider whether, and to what extent, the fishing activity is adversely impacting EFH, including the fishery; the nature and extent of the adverse effect on EFH; and whether the management measures are practicable, taking into consideration the long- and short-term costs and benefits to the fishery and EFH, along with other appropriate factors, consistent with national standard 7 (conservation and management measures shall, where practicable, minimize costs and avoid unnecessary duplication).

In general, fishing gear is not known to directly alter HMS water column habitat, but habitat can be affected by inadvertent loss of gear that is left to "ghost fish," or to create marine debris that can cause harm to other species in the pelagic environment (e.g., light sticks from swordfish longlining are known to be mistaken for food by abatrosses). Also, fishing activities also affect the water column through discharge of offal from fish processed at sea. These discards may redistribute prey food or attract bycatch and protected species, which then become susceptible to capture or entanglement by the gear.

Fishing activity can also cause harm when it takes place in areas where HMS congregate and are thus highly susceptible to capture during a critical life history period, e.g., when they form spawning/pupping aggregations, when adults are concentrated inshore during seasonal migration, or when young are concentrated in core nursery areas.

HMS FMP Amendment 1 92 December 2006

7.4.1 Physical Impacts of Fishing Gears on HMS EFH

[4.5.6.1 Physical Impacts of Fishing Gears on HMS EFH]

HMS fisheries are associated with hydrographic structures of the water column (e.g., the marine pelagic and mesopelagic zone and convergence boundary areas between currents and major features such as the thermocline). Thus the approved gears that are used in the HMS fisheries do not contact the bottom substrate: therefore, the only opportunity for damage to benthos or EFH for any species in fishing for HMS is from lost gear. If gear is lost, diligent efforts should be made to recover the lost gear to avoid further disturbance of the underwater habitat through "ghost fishing." Under federal law, it is illegal for any vessel to discharge plastics or garbage containing plastics into any waters, but plastic buoys, light sticks, monofilament line and netting, and other plastic items have been known to enter the system from fishing operations, mostly as a result of damage to gear. The full extent of this problem in our HMS fisheries is not known, but is not thought to have a significant impact on HMS EFH because of the agility of these large pelagic species in avoiding debris in the open ocean, and the tendency of at least some of this material to sink to the bottom, and the relatively inert nature of plastic. These materials may have a far greater impact on benthic and intertidal environments, or on seabirds and turtles which may ingest floating plastics mistaking them for food. Intact sections of gillnets have the potential to continue fishing in the pelagic environment for some time. When high seas squid nets were operating in the Pacific, NMFS estimated in 1991 that 0.06% of driftnets were lost each time they were set (Davis 1991). It has been reported that lost and discarded sections of driftnet ball up fairly quickly and cease to ghostfish in a short period of time (Mio, et al. 1990), but these loose balls may trail streaming sections of net that may continue to fish for extended periods (Ignell, et al. 1986; Von Brandt 1984). It is most likely, however, that HMS, particularly tunas and billfish are less vulnerable to the ghost fishing effects of streaming sections of netting than are less mobile or scavenging species which may blunder into the net (e.g. Mola mola) or become entangled in attempts to feed on remains of the catch (e.g. seabirds and pinnipeds). Nonetheless, sharks may be more vulnerable, and blue shark and pelagic hammerhead shark have been reported as caught in four sections of derelict squid driftnet retrieved by U.S. observers in 1985 (Ignell, et al. 1986).

There are other fishery operations off the Pacific coast which may alter species complexity in the water column. There is a large mid-water trawl fishery for Pacific whiting, primarily occurring north of 39° N latitude. Discharge of offal and processing slurry may affect EFH for HMS. Prolonged offal discards from some large-scale fisheries have redistributed prey food away from mid-water and bottom-feeding organisms to surface-feeding organisms, such as tuna, usually resulting in scavenger and seabird population increases. Offal discards in low-current environments can collect and decompose on the ocean floor, creating anoxic bottom conditions which may affect HMS. Pacific coast marine habitat is generally characterized by strong current and tide conditions, but there may be either undersea canyons affected by at-sea discard, or bays and estuaries affected by discard from shoreside processing plants. As with bottom trawling off the Pacific coast, little is known about the environmental effects of mid-water trawling and processing discards on habitat conditions.

7.4.2 Mitigation Considerations for Fishing Effects

[4.5.6.2 Mitigation Considerations for Fishing Effects]

Fishery management options to prevent, mitigate, or minimize adverse effects from fishing activities may include, but are not limited to:

Fishing gear restrictions: Seasonal and areal restrictions on the use of specified gear; gear modifications to allow escapement of particular species or particular life stages (e.g., juveniles); prohibitions on the use of explosives and chemicals; prohibitions on anchoring or setting gear in sensitive areas; and prohibitions on

fishing activities that cause significant physical damage in EFH.

Time/area closures: Closing areas to all fishing or specific gear types during spawning, migration, foraging, and nursery activities; and designating zones for use as marine protected areas to limit adverse effects of fishing practices on certain vulnerable or rare areas/species/life history stages.

Harvest limits: Limits on the take of species that provide structural habitat for other species assemblages or communities, and limits on the take of prey species.

Compliance and Enforcement of Marine Pollution Laws: Fishers are required to save light sticks for disposal on land as required by the International Convention of the Prevention of Pollution from Ships, or MARPOL established in 1973. Annex V of the Protocol deals with plastics and garbage disposal from ships and prohibits dumping of all ship-generated plastics. The Coast Guard is in charge of enforcing MARPOL Annex V within the U.S. EEZ. All vessels, regardless of nationality, are bound by these MARPOL restrictions within the territorial waters of the treaty nations.

Compliance and Enforcement of Seabird Mitigation Measures Related to Strategic Offal Discards. This includes, but is not limited to, strategic release of offal from vessels to distract seabirds and other protected species away from longline hooks during setting and retrieval.

There is an increasing amount of research to measure the effects of fishing activities on marine habitat, and some general conclusions about the effects of some gear types on marine habitat may be drawn from this research. However, as noted above, there has been little research on Pacific coast fisheries EFH and into the fishing effects on such habitat, especially HMS EFH, which is generally less associated with the sea bottom topography and inshore waters, as the habitats of most other species managed by the Council. Implementing measures to mitigate gear impacts on habitat may require research that specifically describes the effects of the fishing gear used in Pacific coast fisheries on marine habitat utilized by HMS. The Council may weigh the magnitude of this potential impact and develop appropriate recommendations for addressing them.

In addition to suggesting measures to restrict fishing gears and/or methods, NMFS' regulatory guidance on EFH also suggests time/area closures as possible habitat protection measures. These measures might include, but would not be limited to: closing areas to all fishing or specific gear types during spawning, migration, foraging, and nursery activities; and designating zones for use as marine protected areas to limit adverse effects of fishing practices on certain vulnerable or rare areas/species/life history stages (e.g., to protect early life stages of sharks). Some of these closures may already exist, such as the exclusion of trawling within three miles of the California coastline and areas closed to commercial fishing (e.g., Santa Monica Bay). The Council may examine whether such opportunities exist for HMS and make appropriate recommendations for addressing them. The proposed action to require West Coast -based high seas longliners to abide by the same regulations restricting the targeting of swordfish north of the equator west of 150° W longitude will undoubtedly reduce significantly the number of lightsticks that may be inadvertently lost during fishing operations, since this gear is primarily used in swordfish longlining.

Beyond protecting natural reserves and areal closures for particular species, the Council may consider creating marine reserves closed to all fishing, should certain critical habitat areas be identified in the future, although it is recognized that most HMS move widely throughout and beyond the EEZ and reserves tend to be more practical for more sedentary species. Several no-fishing zones have been created in the North Pacific Fishery Management Council for the waters off Alaska, generally for the purposes of protecting either crab or marine mammal rookeries.

Additional research is recommended to identify adverse impacts and to quantify impacts currently occurring. Any inshore areas that are closed to fishing in order to conserve pupping and juvenile habitats would be ideal

locations to study the effects of fishing gear impacts on EFH. Research in these areas is strongly advocated, and further evaluations of fishing impacts on HMS habitat will be undertaken as more research is conducted and information becomes available. Information will be reviewed annually to assess the state of knowledge in this field; the annual Stock Assessment and Fishery Evaluation (SAFE) report (see section 3.4) will include any new information on the impacts of fishing activities on HMS EFH.

7.4.3 Findings

[4.5.6.3 Findings]

As of this writing (January 16, 2003), there is no evidence that HMS fishing practices or gear are causing identifiable adverse impacts on HMS EFH, or that other FMP fishing practices are causing identifiable adverse effects on HMS EFH. Therefore, the West Coast HMS FMP meets the Magnuson-Stevens Act requirement to minimize to the extent practicable, the adverse effects of fishing on EFH, and no further action is recommended at this time.

7.5 Effects of Non-fishing Activities on Fish Habitat

[4.5.7 Effects of Non-Fishing Activities on Fish Habitat]

Section 600.815(a)(4) of the EFH regulations pertains to identifying non-fishing related activities that may adversely affect EFH. The section states that FMPs must identify activities that have the potential to adversely affect, directly or cumulatively, EFH quantity or quality, or both. Broad categories of activities which can adversely affect EFH include, but are not limited to: dredging, filling, excavation, mining, impoundment, discharge, water diversions, thermal additions, actions that contribute to non-point source pollution and sedimentation, introduction of potentially hazardous materials, introduction of exotic species, and the conversion of aquatic habitat that may eliminate, diminish, or disrupt the functions of EFH. For example, Sheehan and Tasto (2001) provide a good summary of various sources of impairment of water quality and habitats in California waters. FMPs should describe known and potential adverse impacts to EFH. These descriptions should explain the mechanisms or processes that may cause adverse effects and how these may affect habitat function. A GIS or mapping system should be used to support analyses of data and to present these data in an FMP in order to geographically depict impacts identified in this paragraph.

The Magnuson-Stevens Act requires federal agencies undertaking, permitting, or funding activities that may adversely affect EFH to consult with NMFS. Under section 305(b)(4) of the Magnuson-Stevens Act, NMFS is required to provide EFH conservation and enhancement recommendations to federal and state agencies for actions that adversely affect EFH; however, state agencies and private parties are not required to consult with NMFS. EFH consultations will be combined with existing interagency consultations and environmental review procedures that may be required under other statutes, such as the Endangered Species Act, Clean Water Act, the National Environmental Policy Act, the Fish and Wildlife Coordination Act, the Federal Power Act, or the Rivers and Harbors Act.

EFH consultation may be at either a broad programmatic level or project-specific level. Programmatic is defined as "broad" in terms of process, geography, or policy (e.g., "national level" policy, a "batch" of similar activities at a "landscape level", etc.). Where appropriate, NMFS will use a programmatic approach designed to reduce redundant paperwork and to focus on the appropriate level of analysis whenever possible. The approach would permit project activities to proceed at broad levels of resolution so long as they conform to the programmatic consultation. The wide variety of development activities over the extensive range of EFH, and the Magnuson-Stevens Act requirement for a cumulative effects analysis warrants this programmatic approach.

The following are general descriptions of non-fishing activities which may directly or cumulatively, temporarily or permanently, threaten the physical, chemical, and biological properties of the habitat utilized by HMS and/or their prey. The direct result of these threats is that EFH may be eliminated, diminished, or disrupted. The list includes common activities with known or potential impacts to EFH; it is not prioritized nor is it to be considered all-inclusive. The potential adverse effects described below, however, do not necessarily apply to the described activities in all cases, as the specific circumstances of the proposed activity or project must be carefully considered on a case-by-case basis. Furthermore, some of the activities described below may also have beneficial effects on habitat, which need to be considered in any analysis.

Non-fishing related effects on EFH for HMS may not be as adverse relative to other EFH types, because adults and juveniles are highly mobile, and all life stages are pelagic (in the water column near the surface and not associated with substrate) and dispersed in a wide band along the West Coast. Table 4-1 summarizes the potential adverse impacts of these non-fishing activities and conservation/enhancement measures to minimize those effects.

7.5.1 Description of Non-fishing Activities

Dredging

Dredging navigable waters has a periodic impact on benthic and adjacent habitats during construction and operation of marinas, harbors and ports. Periodic or constant dredging is required to maintain or create ship (e.g., ports) and boat (e.g., marinas) access to docking facilities. Dredging is also used to create navigable channels or to maintain existing channels which periodically fill with sediments from rivers, or transported by wind, wave, and tidal processes. In the process of dredging, large quantities of the seafloor are removed, disturbed, and resuspended and the biological characteristics of the seafloor are changed, and turbidity plumes may arise.

Dredging events using certain types of dredging equipment can result in increased levels of fine-grained mineral particles, usually smaller than silt, and organic particles in the water column habitat utilized by HMS. These turbidity plumes of suspended particles may reduce light penetration and decrease the rate of photosynthesis, and lower the primary productivity of an aquatic area if suspended for variable periods of time. HMS may suffer reduced feeding ability if suspended particles persist. The contents of the suspended material may react with the dissolved oxygen in the water and result in short-term oxygen depletion to aquatic resources. Toxic metals and organics, pathogens, and viruses absorbed or adsorbed to fine-grained particles in the material may become biologically available to organisms either in the water column or through food chain processes.

Dredging, as well as the equipment used in the process (e.g., pipelines), may damage or destroy spawning, nursery habitat and other sensitive areas important to HMS, particularly sharks, or the habitat of coastal pelagic forage fish and invertebrates that are important prey of HMS. Within bays and harbors, dredging may also modify current patterns and water circulation of the habitat by changing the direction or velocity of water flow, or otherwise changing the dimensions of the water body potentially utilized by HMS.

Dredged Material Disposal/Fills

The disposal of dredged materials resulting from dredging operations or the use of fill material in the development of harbors results in sediments (e.g., dirt, sand, mud) covering or smothering existing substrates. Usually these covered sediments are of a soft-bottom nature as opposed to rock or hard-bottom substrates.

The disposal of dredged or fill material can result in varying degrees of change in the physical, chemical, and biological characteristics of the substrate. Subsequent erosion or lateral displacement of such deposits can

HMS FMP Amendment 1 96 December 2006

also adversely affect the substrate outside the perimeter of the disposal site by changing or destroying benthic habitat. The amount and composition of the discharged material and the location, method, and timing of discharges may all influence the degree of impact on potential HMS EFH or that of HMS prey species. The discharged material can also alter the chemistry of the receiving water at the disposal site by introducing chemical constituents in suspended or dissolved form.

The discharge of dredged or fill material can result in greatly elevated levels of fine-grained mineral particles, usually smaller than silt, and organic particles in the water column thereby affecting HMS. These suspended particles may reduce light penetration and decrease the rate of photosynthesis and lower the primary productivity of an aquatic area if suspended for lengthy intervals. HMS or their prey may suffer reduced feeding ability leading to limited growth and reduced resistance to disease if high levels of suspended particles persist. The contents of the suspended material may react with the dissolved oxygen in the water and result in oxygen depletion. Toxic metals and organics, pathogens, and viruses absorbed or adsorbed to fine-grained particles in the material may become biologically available to organisms either in the water column or through food chain processes.

Fossil Fuel Production and Exploration

Oil exploration/production occurs at a wide range of water depths and usually over soft-bottom substrates, although hard-bottom habitats may also be present in the general area. Oil exploration/production areas are vulnerable to an assortment of physical, chemical, and biological disturbances as oil and gas deposits are located using high energy seismic surveys. EFH may be disrupted by the use and/or installation of anchors,

chains, drilling templates, dredging, pipes, and platform legs. During actual operations, chemical contaminants may also be released into the aquatic environment.

The impacts of oil exploration-related seismic energy release may interrupt and cause HMS to disperse which may disrupt feeding. Exploratory activities may also result in resuspension of fine-grained mineral particles, usually smaller than silt, in the water column. These suspended particles may reduce light penetration and decrease the rate of photosynthesis and lower the primary productivity of the aquatic area especially if suspended for lengthy intervals. The contents of the suspended material may react with the dissolved oxygen in the water and result in oxygen depletion.

The discharge of oil drilling muds can change the chemistry and physical characteristics of the receiving water at the disposal site by introducing toxic chemical constituents thereby potentially affecting HMS EFH. Changes in the clarity and the addition of contaminants can reduce or eliminate the suitability of water bodies for habituation by fish species and their prey.

Water Intake Structures

Withdrawing ocean water through the use of offshore water intake structures is a common occurrence coastwide. Water may be withdrawn to provide cooling water for coastal power generating stations or as a source of potential drinking water as in the case of desalinization plants. If not properly designed, these structures may create unnatural and vulnerable conditions to various fish life stages and their prey. Various life stages of HMS can be affected by water intake operations by entrapment through water withdrawal, impingement on intake screens, and entrainment through the heat-exchange systems or discharge plumes of both heated and cooled effluent.

Aquaculture

The culture of marine and freshwater species in coastal areas can reduce or degrade the habitats used by

native stocks. The location and operation of these facilities will determine the level of impact on the marine environment.

A major concern of aquaculture operations is the discharge of organic waste from the farms. Wastes are composed primarily of feces and excess feed, and the buildup of waste products into the receiving waters depends on water depths and circulation patterns. The release of these waters may introduce nutrients or organic materials into the surrounding water body and lead to a high biochemical oxygen demand which may reduce dissolved oxygen, thereby potentially affecting the survival of many aquatic organisms in the area. Net effects to HMS may be either positive or negative.

Aquaculture operations also have the potential to release high levels of antibiotics and disease, as well as allowing cultured organisms to escape into the environment. These events have unknown but potential adverse impacts on fish habitat.

Wastewater Discharge

The discharge of point and non-point source wastewater from activities including municipal wastewater treatment plants, power generating stations, industrial plants (e.g., pulp mills, desalination plants) and storm drains into open ocean waters, bays or estuaries can introduce pollutants detrimental to estuarine and marine habitats. These pollutants include pathogens, nutrients, sediments, heavy metals, oxygen-demanding substances, hydrocarbons and other toxins. Historically, wastewater discharges have been one of the largest sources of contaminants into coastal waters. However, wastewater discharges have been regulated under increasingly more stringent requirements over the last 25 years, while non-point source/stormwater runoff has not, and continues to be a significant remaining source of pollution to the coastal areas and ocean. Outfall-related changes in community structure and function, health and abundance may result; many of these changes can be long-lasting.

Wastewater effluent and non-point source/stormwater discharges may affect the growth and condition of fish associated with wastewater outfalls when high contaminant levels (e.g., chlorinated hydrocarbons; pesticides; herbicides) are discharged. In addition, the high nutrient levels downcurrent of these outfalls may also be a concern. If contaminants are present, they may be absorbed across the gills or accumulate as a result of consuming contaminated prey. This is especially true for benthic-feeding fish frequenting wastewater discharge outfalls. Due to turbation, diffusion, and other upward transport mechanisms, buried contaminants may migrate to surface layers and become available.

Localized sources of pollution which may affect HMS in bays and harbors along the coast may not affect HMS stocks as a whole because HMS are distributed over large areas of the open coast and respond quickly to adverse changes in their environment by moving away.

The use of biocides (e.g., chlorine; heat treatments) or the discharge of brine as a byproduct of desalinization may reduce the suitability of water bodies for populations of fish species and their prey within the general vicinity of the discharge pipe. The impacts of chlorination and heat treatments, if any, are minimized as a result of their intermittent use and regulation pursuant to state and/or federal national pollutant discharge elimination system (NPDES) permit requirements. These compounds may change the chemistry and the physical characteristics of the receiving water at the disposal site by introducing chemical constituents in suspended or dissolved form. In addition to chemical and thermal effects, discharge sites may adversely impact sensitive areas such as emergent marshes, seagrasses, and kelp beds if located improperly.

High discharge velocities may cause scouring at the discharge point as well as entrainment of particles with resulting turbidity plumes. Turbidity plumes may reduce light penetration and decrease the rate of photosynthesis and lower the primary production in an area if suspension persists. Fish may suffer reduced

HMS FMP Amendment 1 98 December 2006

feeding ability, especially if suspended particles persist. The contents of the suspended material may react with the dissolved oxygen in the water and result in oxygen depletion.

A significant portion of impacts to coastal waters may also be caused by non-point source pollution from agriculture and urban runoff. Other significant sources include faulty septic systems, forestry, marinas and recreational boating, physical changes to stream channels, and habitat degradation, especially the destruction of wetlands and vegetated areas near streams. Runoff can include heavy metals, pesticides, fertilizers, synthetic and petroleum hydrocarbons, and pet droppings. Unless proper management measures are incorporated, these contaminants can find their way into the food web through benthic infaunal communities and subsequently accumulate in numerous fish species.

Discharge of Oil or Release of Other Hazardous Substances

The discharge of oil or release of hazardous substances into estuarine and marine habitats, or exposure to a product of reactions resulting from such discharge can have both acute and chronic effects on fish resources and their prey.

Exposure to petroleum products and hazardous substances from spills or other unauthorized releases can also potentially reduce the marketability of target species. Direct contact with discharged oil or released hazardous substances (e.g., toxins; oil dispersants; mercury) or indirect exposure through from food chain processes can produce a number of biological responses in fish resources and their prey; these responses can occur in a variety of habitats including the water column, seafloor, bays, and estuaries. Chronic and large oil spills have a significant impact on fishery populations.

Mercury contamination of EFH is a potential concern because higher level predators such as HMS contaminated with this neurotoxin tend to accumulate mercury in their tissues either directly or through the food chain. Mercury is a natural occurring element, but an estimated two-thirds of environmental mercury is the result of human activities. It is a by-product of gold and zinc mining and the fossil fuel, solid waste management, and smelting industries. Other sources include cement plants and gasoline combustion. Primary sources of mercury in the U.S. are the combustion of fossil fuels (notably coal) and municipal waste incinerators. Like water, mercury can evaporate and become airborne, and because it is an element, does not break down into other substances. Once mercury escapes from the environment, it circulates in and out of the atmosphere into lakes and oceans. Harbor dredging can mix mercury contaminated sediments into the water column. Bacteria and chemical reactions in wetlands change mercury into a much more toxic form known as methylmercury. In this form it undergoes biomagnification toward the upper ends of the aquatic food chain, with HMS species such as swordfish and tunas at times known to exceed the 1 ppm action level of acceptability state and federal agencies now regulate industrial discharges of mercury, and mercury use in agriculture, to provide an increased margin of safety (R.J. Price, 1995, Mercury in Seafood, California Sea Grant College Program U.C.). Preventative measures include compliance with emission-related legislation to lower or eliminate incineration of mercury-bearing materials and industrial processes that promote removal of mercury from the waste stream. Little work has been done on the direct effect of mercury contamination on HMS except there is recent evidence that this toxin can effect the nervous system of fish by circumventing the blood-brain barrier that usually prevents toxins from entering the brain. Fish depend on their nervous systems to find food, communicate, migrate, orient themselves and to recognize predators. In addition to uptake through the food chain, dissolved mercury is taken in by fish through their gills and dispersed by blood as it circulates through the body. (Environmental News Service 9/8/99 citing C. Rouleau, Environment Canada).

Other related issues include efforts to cleanup spills or releases that in themselves can create serious harm to the habitat. For example, the use of potentially toxic dispersants to break up an oil spill may adversely affect various life stages of HMS.

Coastal Development Impacts

Coastal development involves changes in land use by the construction of urban, suburban, commercial, and industrial centers and the corresponding infrastructure. Vegetated and open forested areas are removed to enhance the development potential of the land. Portions of the natural landscape are converted to impervious surfaces resulting in increased runoff volumes. Runoff from these developments include heavy metals, sediments, nutrients and organics, including synthetic and petroleum hydrocarbons, yard trimmings, litter, debris, and pet droppings. As residential, commercial, and industrial growth continues, the demand for water escalates. As ground water resources become depleted or contaminated, greater demands are placed on surface water through dam and reservoir construction or other methods of freshwater diversion. The consumptive use of redistribution of significant volumes of surface freshwater causes reduced river flows that can affect salinity regimes as saline waters intrude further upstream.

Development activities within watersheds and in coastal marine areas may impact fish habitat on both long-term and short-term scales. Runoff of toxins reduces the quality and quantity of water column and benthic EFH for HMS by the introduction of pesticides, fertilizers, petrochemicals, and construction chemicals (e.g., concrete byproducts, seals, and paints).

7.5.2 Mitigation Considerations for Non-Fishing Effects

Section 600.815(a)(6) of the EFH regulations states that FMPs must describe options to avoid, minimize, or compensate for the adverse effects and promote the conservation and enhancement of EFH. Generally, non-water-dependent actions should not be located in EFH if such actions may have adverse impacts on EFH. Activities which may result in significant adverse effects on EFH should be avoided where less environmentally harmful alternatives are available. If there are no alternatives, the impacts of these actions should be minimized. Environmentally sound engineering and management practices should be employed for all actions which may adversely affect EFH. Disposal or spillage of any material (dredge material, sludge, industrial waste, or other potentially harmful materials) which may destroy or degrade EFH should be avoided. If avoidance or minimization is not possible, or will not adequately protect EFH, compensatory mitigation to conserve and enhance EFH should be recommended. FMPs may recommend proactive measures to conserve or enhance EFH. When developing proactive measures, the Council may develop a priority ranking of the recommendations to assist federal and state agencies undertaking such measures.

Established policies and procedures of the Council and NMFS provide the framework for conserving and enhancing essential fish habitat. This framework includes components to avoid and minimize adverse impacts; provide compensatory mitigation whenever the impact is significant and unavoidable; and incorporate enhancement. New and expanded responsibilities contained in the Magnuson-Stevens Act will be met through appropriate application of these policies and principles. In assessing the potential impacts of proposed projects, the Council and NMFS are guided by the following general considerations:

- The extent to which the activity would directly and indirectly affect the occurrence, abundance, health, and continued existence of fishery resources.
- The extent to which the potential for cumulative impacts exists.
- The extent to which adverse impacts can be avoided through project modification, alternative site selection or other safeguards.
- The extent to which the activity is water dependent if loss or degradation of EFH is involved.
- The extent to which mitigation may be used to offset unavoidable loss of habitat functions and

values.

The following activities have been identified as potentially, directly or indirectly, affecting the habitat utilized by all or some HMS: dredging, fills/dredge material disposal, oil/gas exploration/production, water intake structures, aquaculture, wastewater discharge, discharge of oil or release of hazardous substances, and coastal development. While we recognize that HMS, because of their more pelagic, oceanic and migratory habits, may be less vulnerable to coastal development and degradation than more coastal and benthic fishes, they are not immune. They may be indirectly affected by the disruption or tainting of key organisms within the food web upon which they depend; and being upper level predators, are also especially efficient at accumulating various toxins within their tissues. The following measures are suggested in an advisory, not mandatory, capacity as proactive conservation measures which would aid in minimization or avoidance of the adverse effects of these non-fishing activities on essential fish habitat.

Dredging

- 1. To the maximum extent practicable, new, as opposed to maintenance dredging, should be avoided. Activities which require dredging (such as placement of piers, docks, marinas, etc.) should be sited in deep water areas or designed in such a way as to alleviate the need for maintenance dredging. Projects should be permitted only for water dependent purposes, when no feasible alternatives are available. Open coast dredging and beach replenishment should be conducted in a manner that minimizes disruption of existing surf grass beds, which provide habitat for certain HMS prey species.
- 2. Where the dredge equipment employed could cause significant long-term impacts due to entrainment of prey species, dredging in estuarine waters shallower than 20 feet in depth should be performed during the time frame when prey species are least likely to be entrained.
- 3. All dredging permits should reference latitude-longitude coordinates of the site so information can be incorporated into GIS for tracking cumulative impacts. Inclusion of aerial photos may also be required to help geo-reference the site and evaluate impacts over time.
- 4. Sediments should be tested for contaminants as per the Environmental Protection Agency and U.S. Army Corps of Engineers requirements to determine proper removal and disposal procedures.
- 5. The cumulative impacts of past and current dredging operations on EFH should be considered and described by federal, state, and local resource management and permitting agencies and considered in the permitting process.
- 6. Where a dredging equipment type is used that is expected to create significant turbidity (e.g., clamshell), dredging should be conducted using adequate control measures to minimize turbidity.

Fills/Dredge Material Disposal

- 1. Upland dredge disposal sites should be considered as an alternative to offshore disposal sites. Fills should not be allowed in areas with subaquatic vegetation or other areas of high productivity. Surveys should be undertaken to identify least productive areas prior to disposal. Use of clean dredge material meeting Army Corps of Engineers and state water quality requirements for beach replenishment and other beneficial uses (e.g., creation of eelgrass beds/surf grass beds) is encouraged, but dredging itself must be carried out along the coast so as to have minimum impact on open coast surf grass beds, which provide habitat for certain prey species.
- 2. The cumulative impacts of past and current fill operations on EFH should be addressed by federal,

state, and local resource management and permitting agencies and considered in the permitting process.

- 3. Any disposal of dredge material in EFH should meet applicable state and/or federal quality standards for such disposal.
- 4. When reviewing open water disposal permits for dredged material, state and federal agencies should identify the direct and indirect impacts such projects may have on EFH. Benthic productivity should be determined by sampling prior to any discharge of fill material. Sampling design should be developed with input from state and federal resource agencies.
- 5. The areal extent of the disposal site should be minimized. However, in some cases, thin layer disposal may be less deleterious. All non-avoidable, adverse impacts (other an insignificant impacts) should be fully mitigated.
- 6. All spoil disposal permits should reference latitude-longitude coordinates of the site so information can be incorporated into GIS systems. Inclusion of aerial photos may also be required to help georeference the site and evaluate impacts over time.

Oil/Gas Exploration/Production

- 1. Benthic productivity should be determined by sampling prior to any exploratory operations. Areas of high productivity should be avoided to the maximum extent possible. Sampling design should be developed with input from state and federal resource agencies.
- 2. Mitigation should be fully addressed for impacts.
- 3. Containment equipment and sufficient supplies to combat spills should be on site at all facilities that handle oil or hazardous substances.
- 4. Each facility should have a "Spill Contingency Plan" and all employees should be trained in how to respond to a spill.
- 5. To the maximum extent practicable, storage of oil and hazardous substances should be located in an area that would prevent spills from reaching the aquatic environment.

Water Intake Structures

- 1. New facilities which rely on surface waters for cooling should be located in areas of low productivity or areas not prone to congregating HMS and their prey. New discharge points should be located in areas which have low concentrations of living marine resources, or they should incorporate cooling towers that employ sufficient safeguards to ensure against release of blow-down pollutants into the aquatic environment in concentrations that exceed state and/or federal limits established pursuant to state and/or federal NPDES regulations.
- 2. All intake structures should be designed to minimize entrainment or impingement of prey species. Power plant intake structures should be designed to meet the "best technology available" requirements as developed pursuant to section 316b of the Clean Water Act.
- 3. Discharge temperatures (both heated and cooled effluent) should comply with applicable temperature limits established pursuant to state and/or federal NPDES regulations.

HMS FMP Amendment 1 102 December 2006

Aquaculture Facilities

- Facilities should be located in upland areas as often as possible. Tidally influenced wetlands should
 not be enclosed or impounded for mariculture purposes. This includes hatchery and grow-out
 operations. Siting of facilities should also take into account the size of the facility, the presence or
 absence or submerged aquatic vegetation, proximity of wild fish stocks, migratory patterns, and
 competing uses. Areas of high productivity should be avoided to the maximum extent possible.
- Water intakes should be designed to avoid entrainment and impingement of fish species.
- 3. Water discharge should be treated to avoid contamination of the receiving water, and should be located only in areas having good mixing characteristics.
- 4. Where cage mariculture operations are undertaken, water depths and circulation patterns should be investigated and should be adequate to preclude the buildup of waste products, excess feed, and chemical agents.
- 5. Any net pen structure should have small enough webbing to prevent entanglement by prey species.
- 6. Measures should be taken to avoid escapement of farmed animals.
- 7. Mitigation should fully address all impacts.

Wastewater Discharge

- New outfall structures should be placed offshore sufficiently far enough to prevent discharge water from impacting productive areas. Discharges should be managed to comply with applicable state and/or federal NPDES permit requirements, including compliance with applicable technology-based and water quality-based effluent limits.
- 2. The establishment of management programs to address non-point source/stormwater pollution water quality issues on a watershed basis is supported and encouraged.

Discharge of Oil or Release of Hazardous Substances

- 1. Containment equipment and sufficient supplies to combat spills should be on-site at all facilities that handle oil or hazardous substances.
- 2. Facilities should have a "Spill Contingency Plan" where required by applicable local, state, federal requirements, and employees identified in the plan as having responsibility for responding to a spill should receive appropriate training.
- 3. To the maximum extent practicable, storage of oil and hazardous substances should be located in an area which would prevent spills from reaching the aquatic environment.

Coastal Development Impacts

1. Prior to installation of any piers or docks, benthic productivity should be determined and areas with high productivity avoided. Sampling design should be developed with input from state and federal resource agencies.

HMS FMP Amendment 1 103 December 2006

- 2. Fueling facilities should be equipped with all necessary safeguards to prevent spills. A spill response plan should be developed and gear necessary for combating spills should be located on site.
- 3. Filling of any aquatic areas should be curtailed as much as reasonably possible.

Table 7-1. Adverse non-fishing activities, impacts and conservation/enhancement measures for HMS EFH.

ACTIVITY	IMPACTS (Potential)	CONSERVATION MEASURES (Advisory)
1. Dredging	 Bottom-dwelling organisms Turbidity plumes Toxins becoming biologically available Damage to sensitive habitats 	 Curtail/minimize new dredging activities as practicable Take actions to prevent impacts to flora/fauna Geo-reference all dredge sites Containment assays Address cumulative impacts Minimize turbidity
2. Dredge Material Disposal/Fills	 Bottom-dwelling organisms Turbidity plumes Toxins becoming biologically available Damage to sensitive habitats Loss of habitat function 	 Place dredge spoils upland if possible; avoid fills in productive areas Address cumulative impacts Meet applicable quality requirements for disposal of dredge material in EFH Identify direct and indirect impacts on EFH Minimize areal extent of the disposal site Geo-reference the site
3. Oil/Gas Exploration Production	Seismic energy release Discharge of exploratory drill muds and cuttings Resuspension of fine-grained mineral particles Composition of the substrate altered	 Avoid areas of high productivity Provide mitigation On-site containment equipment Maintain "spill contingency plan" Keep oil and hazardous substances from reaching the aquatic environment
4. Water Intake Structures	 Entrapment, impingement, and entrainment Loss of prey species 	 Locate new facilities away from productive areas Minimize entrainment or impingement of prey species per CWA 316(b) Discharge temperature to meet applicable discharge limits
5. Aquaculture	Discharge of pollutants from the facility Escapement	 Minimize water/habitat quality impacts Avoid entrainment and impingement losses Treat and mix water discharges Preclude waste product buildup Prevent entanglement of prey species Prevent escapement Mitigate impacts
6. Wastewater Discharge	 Wastewater effluent with high contaminant values High nutrient levels downcurrent of outfall Biocides to prevent biofouling Thermal effects Turbidity plumes Stormwater runoff 	 Avoid areas of high productivity with new discharge points Watershed management programs

ACTIVITY	IMPACTS (Potential)	CONSERVATION MEASURES (Advisory)
7. Oil Discharge/ Hazardous Substances Release	 Direct physical contact Indirect exposure resulting Cleanup Mercury Contamination 	 Maintain on-site containment equipment and supplies On-site "spill contingency plan" Prevent spills from reaching the aquatic environment Compliance with industrial mercury discharge standards
8. Coastal Development Impacts	Contaminant runoffSediment runoffFilling of aquatic areas	 Shoreline construction should avoid productive areas Prevent fuel spillage Curtail fills in estuaries, wetlands, and bays

7.5.3 Findings

[4.5.7.2 Findings]

Federal action agencies must consult with NOAA Fisheries regarding any of their actions authorized, funded or undertaken, or proposed to be authorized, funded or undertaken, that may adversely affect EFH. For actions that were completed prior to the approval of these EFH designations for HMS, consultation is not required.

7.6 Summary

[4.7 Summary]

- The proposed action is to adopt species- and stage-specific EFH designations for the thirteen individual management unit species as described in above and Appendix F. This FMP identifies and describes EFH for all MUS managed under this FMP based on available Level 1 and Level 2 data from the fisheries and from the literature on distribution and habitat preference. Some of these important habitat areas are already protected to some extent by regulatory season and area closures now in effect.
- No specific EFH problem areas were identified at this time that could be addressed by management
 actions to protect and enhance EFH. After conducting a review and analysis of new and existing data
 on MUS' habitat and possible sources of disturbance in these habitats, the Council found no clear
 evidence of significant adverse impacts on HMS EFH. Thus no new EFH management measures,
 and therefore no regulations, are proposed.
- At this time, there is no evidence that HMS fishing practices or non-fishing activities are causing
 adverse impacts on HMS EFH, although EFH Conservation Recommendations are included to
 mitigate the possible effects of these practices.
- Current management measures to protect fishery habitat appear to be adequate, but should future research demonstrate a need, the Council will act accordingly to protect habitat necessary to maintain a sustainable and productive fishery in the eastern Pacific region.
- No HAPCs have been designated at this time, but the FMP provides a framework which will ensure
 review and updating of EFH based on new scientific evidence or other information as well as
 incorporation of new information on HMS HAPCs as it becomes available in the future. The Council
 is authorized to proceed with establishing such a framework procedure for reviewing EFH and

identifying HAPCs, particularly critical areas such as shark pupping and core nursery areas.

7.7 Recommendations for EFH Research

[4.8 Recommendations for EFH Research]

Very little specific information is known about the migratory corridors and habitat dependency of these large mobile fishes, how they are distributed by season and age throughout the Pacific and within the West Coast EEZ, and how oceanographic changes in habitat affect production, recruitment and migration. More research is needed in these areas to better define EFH and HAPCs. Also, research is needed to identify specific shark habitat areas of particular concern, such as pupping grounds, key migratory routes, feeding areas, and areas of concentration of large adult female sharks. Pupping grounds and core nursery areas have not yet been identified and need further study. These areas may not only concentrate pups, but also the highly valuable pregnant females at certain times of the year. Reproductive female sharks, having run and survived the gauntlet of many years of natural and fishing mortality, are extremely valuable to the continued growth of their populations, and if concentrated in certain areas at pupping times, would be highly vulnerable to habitat perturbations. Of special relevance are thresher and mako shark pupping areas, the locations of which are currently unknown but must occur somewhere within the southern portion of the U.S. West Coast EEZ, judging from the presence of post-partum pups in the area (NMFS Driftnet Observer data; Bedford and Haugen 1992).

8.0 RESEARCH AND DATA NEEDED FOR MANAGEMENT

[8.6 Research and Data Needed for Management]

There is substantial uncertainty on the status of stocks and estimates of MSY for many HMS species. Basic biological and life history data are unknown for some species, and understanding of distribution, abundance, and reproductive behaviors of most is poor. There is insufficient understanding of stock structures relative to the extent of fisheries, on the interchange between stocks, and on survival and fecundity schedules for investigating exploitation effects and species' resiliency to exploitation. Total catch data may be inaccurate for some species, because of unreported catch by international fisheries, or unreported bycatch. There is lack of fishery independent indexes of abundance.

More complete catch information and data on interactions with protected and prohibited species are needed for most fisheries. Data collection and reporting requirements are inconsistent between state and federal regulations. There is inadequate understanding of the fisheries on some HMS stocks that are shared with Mexico (e.g., species composition of shark catches in Mexican fisheries), and inadequate data exchange with Mexico.

Little is known of the long-term survivorship of hooked fishes after release, to assess the effectiveness of recreational tag-and-release methods on big game fishes (pelagic sharks, tunas and billfishes) and of methods to reduce bycatch mortality in longline fishing. Controlled studies of the survivability of hooked and released pelagic sharks and billfishes are needed to determine the physiological responses to different fishing gears, and the effects of time on the line, handling, methods of release, and other factors. More work is also needed to investigate the hooking survivorship of protected species, such as turtles and seabirds, that are caught incidentally in HMS fisheries.

There is very little specific information on the migratory corridors and habitat dependencies of these large mobile fishes, how they are distributed by season and age throughout the Pacific and within the West Coast EEZ, and how oceanographic changes in habitat affect production, recruitment and migration. Research is needed to better define EFHs and to identify specific habitat areas of particular concern (HAPC), such as pupping grounds, key migratory routes, feeding areas, and where adults aggregate for reproduction. A special need is to determine the pupping areas of thresher and mako sharks, which are presumed to be within the southern portion of the U.S. West Coast EEZ, judging from the occurrence of post-partum and young pups in the area (e.g., NMFS Driftnet Observer data).

For sharks, the size/age groups contributing most to population growth and maintenance need to be determined by demographic studies to better determine how best to apply management measures, such as season and area closures, and 'slot' size limits. Additionally, the U.S. Congress identified the following data needs for sharks in the Shark Finning Prohibition Act (PL 106-557) (see also the U.S. National Plan of Action for Sharks):

- The collection of data to support stock assessment of shark populations subject to incidental or directed harvesting by commercial vessels, giving priority to species according to vulnerability of the species to fishing gear and fishing mortality, and its population status.
- Research to identify fishing gear and practices that prevent or minimize incidental catch of sharks in commercial and recreational fishing.
- Research on fishing methods that will ensure maximum likelihood of survival of captured sharks after release.
- Research on methods for releasing sharks from fishing gear that minimize risk of injury to fishing vessel operators and crews.

- Research on methods to maximize the utilization of, and funding to develop the market for, sharks not taken in violation of a fishing management plan approved under the Magnuson-Stevens Act.
- Research on the nature and extent of the harvest of sharks and shark fins by foreign fleets and the international trade in shark fins and other shark products.

8.1 Information Needs by Species

[8.6.1 Information Needs by Species]

The following information needs have been identified. They are to obtain better fundamental information, like on reproductive and feeding habits, and distribution and abundance. There is a need to determine:

Albacore Tuna

- a. Whether there are multiple sub-stocks with differently-migrating juveniles or juveniles from different spawning localities with different migration routes and timetables.
- b. How deep-dwelling adults migrate and are distributed in the north Pacific by season and age, including in the West Coast EEZ.
- c. How ENSO and decadal oceanographic changes affect stock production and the east-west migrations of juveniles.

Whether certain prey species are key for survival and reproductive success.

Bigeye Tuna

- a. How deep-dwelling adults migrate and are distributed by season and age in the Pacific.
- b. Significance of floating object and other-species associations in bigeye life history.
- c. How ENSO/decadal oceanographic changes affect stock production and recruitment success.
- d. Whether certain prey species are key for survival and reproductive success.

Skipjack Tuna

- a. The significance of floating object and other-species associations in skipjack life history.
- b. How ENSO/decadal oceanographic changes affect production and recruitment.
- c. How the very large skipjack catch in the western Pacific is affecting the pelagic community.
- d. Whether certain prey species are key for survival and reproductive success.

Bluefin Tuna

- a. How adult bluefin migrate and are distributed by season and age in the North Pacific, including in the West Coast EEZ.
- b. How stock abundance can most reliably be measured.
- c. How ENSO/decadal oceanographic changes affect production, recruitment, and east-west migrations.

d. Whether certain prey species are key for survival and reproductive success.

Yellowfin Tuna

- a. How yellowfin migrate and are distributed by season and age in the Pacific.
- b. How ENSO/decadal oceanographic changes affect yellowfin production and recruitment.
- c. The significance of floating object and other-species associations in yellowfin life history.
- d. Whether certain prey species are key for survival and reproductive success.

Common Thresher Shark

- a. The stock structure and boundaries of this species; the relationship to populations to the south and west.
- b. The extent of pupping and nursery grounds off northern Mexico, and their relationship to those of southern California.
- c. The pattern of seasonal migrations for feeding and reproduction, and where and when life stages may be vulnerable.
- d. Aging and growth rate, including validation.

Pelagic Thresher Shark

- a. How this species is distributed by season and age in the eastern Pacific, especially off Mexico.
- b. Reproductive biology and cycle off Mexico and California.
- c. How growth rates in the eastern Pacific compare with rates estimated in the western Pacific.
- d. How this species' ecology compares with that of the other thresher species.

Bigeye Thresher Shark

- a. Ways to reduce the take of this species, especially by longline fishing in deep water.
- b. Importance of EEZ habitat to adult males and juvenile females and proportion of the stock utilizing this habitat (using archival tags).
- Maturity and reproductive schedule in the eastern Pacific, including validation of extremely slow growth.
- d. The ecology of this species compared with the other, more surface-dwelling, threshers.

Shortfin Mako Shark

- a. Distribution, abundance, size, and catch distribution of shortfin make to the south and west of the U.S. EEZ; relative importance of the nursery areas off southern California.
- b. Pupping areas off southern California and northern Mexico, and whether any are critical for stock health.

HMS FMP Amendment 1 109 December 2006

- c. Importance of the high-seas habitat and the dispersal and migratory patterns of adults.
- d. Age and growth of this species (current growth estimates differ widely).

Blue Shark

- a. Survival rate of discarded longline-caught blue sharks.
- b. Total regional catches by sex and size (unknown because of high discard rate).
- c. Movements of maturing fish from the EEZ to the high seas, comparing size composition of catches inside the EEZ and beyond.

Swordfish

- a. How swordfish can be caught with greatly reduced take of protected species.
- b. How swordfish are distributed by season and age in the outer EEZ and beyond, and whether there could be better fishing strategies.
- c. Age and growth of west-coast-caught swordfish.

Striped Marlin

- a. Nature and degree of exchange or isolation of the U.S./Mexico population with populations to the south and west (stock structure).
- b. How the seasonal migration into southern California waters differs by size, age, and sex (archival tagging).
- c. Age and growth of fish sampled from the eastern Pacific.

Dorado

- a. Stock structure of eastern Pacific population.
- b. The catches in the eastern Pacific, including from artisanal fisheries.
- c. The importance of floating objects to this species according to age, sex, and reproductive state, comparing associated and non-associated fish (archival tagging).
- 8.2 Information Needs by Fishery

[8.6.2 Information Needs by Fishery]

There is a need to determine, in priority order of need (not of fisheries):

Drift Gillnet

- a. Size composition of bycatch species.
- b. Adequacy of catch sampling by observers-are enough samples being collected given variability?
- c. Dressed weights of individually landed fish (weight of entire catch is presently entered on fish

tickets)

Surface Hook and Line (troll)

- a. Total catch information (including incidental and bycatch) by vessel.
- b. The extent of protected species interactions in this fishery (thought to be low).
- c. Mortality of fish released in this fishery.

Pelagic Longline

- a. The size and species composition of the primary catch.
- b. Extent and composition of bycatch and of protected species interactions and resulting impacts on populations; distribution, abundance and movements of protected species.
- c. How protected species takes can be reduced and survivability increased with new techniques and gear modifications. Effectiveness of the conservation measures adopted from the Hawaii-based longline fishery in the area fished by the West Coast longline fleet.
- d. Economic factors (for RIR and RFA analysis).

Harpoon

- Accurate catch composition taken exclusively by harpoon (California landings data, drift gillnet catches, are sometimes mixed with the Harpoon/Spear category when fishers hold multiple gear permits).
- b. Length and weight data for individual swordfish (including estimates for fish struck but escaped).
- c. Economic factors (for RIR and RFA analysis).

Coastal Purse Seine

- a. Extent and composition of bycatch and protected species interactions, and the mortality rates.
- b. Size, sex, and maturity composition of bluefin in catch.
- c. Economic factors (for RIR and RFA analysis).

Recreational - Party/Charter Vessels

- a. Complete catch composition and logbook information on a coast-wide basis (CA/OR/WA).
- b. Protected species interactions, including depredation by sea lions and survival of hooked birds, and evaluation of the adequacy/accuracy of logbook entries.
- c. Bycatch on a coast-wide basis and evaluation of adequacy/accuracy of information from logbooks and the MRFSS.
- d. Economic factors (for RIR and RFA analysis).

Recreational - Shore and Private Vessels

- a. Ways to adequately sample private vessels utilizing marinas.
- b. Ways to determine the bycatch and protected species interactions by such private vessels.
- c. Ways to sample the recreational catch for length and weight of fish caught to be able to convert catches reported in numbers to catches by weight.
- d. Economic factors (for RIR and RFA analysis).

8.3 General Information Needs

[8.6.3 General Information Needs]

EFH

- a. Very little is known about the habitat of different life stages of most highly migratory species that are not targeted.
- b. Little is known about the environmental effects of mid-water trawling and of the processing of discards
- c. Need to identify pupping grounds of common thresher sharks and shortfin make sharks. Areas where pregnant females congregate may be sensitive to perturbation, and the aggregated females and pups there may be vulnerable to fishing.

PacFIN Data Issues

There are significant errors in gear codes of existing PacFIN data, and there is a need for finer resolution of California, Oregon, and Washington gear codes associated with HMS landings. Specific recommendations are:

Problem: Landings reported under incorrect gear codes.

<u>Solution</u>: Minimize inaccurate reporting on HMS fish tickets by eliminating defunct gear codes and by discouraging the use of dealers' knowledge of vessels to designate gear type. These concerns should be addressed through the states' fish ticket systems, and may require newly designed, or redesigned, fish tickets that more precisely identify HMS gears. California tickets to which this might apply include: (1) northern, central and southern hook and line; (2) central and southern gillnet and harpoon; and, (3) pelagic species.

Problem: Drift gillnet landings reported under both specific and lumped gear categories.

Solution: Recommend CDFG provide "corrected" drift gillnet fishery landings (using a filtering process) to PacFIN that include drift gillnet catches previously lumped under the general "entangling net" (60) and "other gear" (0) categories. Currently, PacFIN data for the drift gillnet fishery reflect only those landings that were assigned to gear code 65 (drift gillnet), and do not consider drift gillnet landings that were assigned to gear code 0 (unknown gear) or, more importantly, to gear code 60 (the general gillnet category, "entangling net").

<u>Problem</u>: Historical drift gillnet landings data contain errors stemming from inconsistent reporting of data processing practices.

Solution: To the extent possible, generate a "correct" record of historical drift gillnet landings.

Problem: Longline landings are lumped so impossible to separate out pelagic longline data.

Solution: Request that California delineate a drift/pelagic longline gear on HMS fish tickets, using a PacFIN gear code (GRID) created for drift/pelagic longline gear. Lately there has been increased interest in West Coast HMS species by pelagic longline vessels. A distinct pelagic longline gear code would accommodate landings by these vessels.

To the extent possible, generate a "correct" record of historical, pelagic longline landings.

<u>Problem</u>: Inability to differentiate CA coastal purse seine landings from distant water purse seine landings.

Solution: Request that the states and PacFIN distinguish between HMS purse seine landings by distant water tuna vessels (U.S. tropical tuna purse seine fleet) and HMS purse seine landings by California coastal vessels. The distinction is important for socioeconomic impact analyses, Regulatory Flexibility Analysis and potential quota allocations between fleets. To the extent possible, generate a "correct" record of historical purse seine landings of tropical tunas, bluefin and albacore, by purse seine gear type.

Problem: Inability to separate salmon from albacore effort/landings for OR and WA.

Solution: Develop distinct salmon and albacore troll gear codes for Oregon and Washington fish tickets.

To the extent possible, generate a "correct" record of historical albacore and salmon landings, by species troll type.

LITERATURE CITED

- *NB*: This section is unnumbered and will remain at the end of the document throughout any future changes.
- Alverson, F. G. 1963. The food of yellowfin and skipjack tunas in the eastern tropical Pacific Ocean. *Inter-Amer. Trop. Tuna Comm. Bull.* 7:293-396.
- Alverson, F. G. and C. L. Peterson. 1963. Synopsis of the biological data on bigeye tuna Parathunnus sibi (Temminck and Schlegel) 1844. *FAO Fish. Rep.* 6(2):482-514.
- Ambrose, D. A. Coryphaenidae: Dorados. 1996.
- Bartoo, N. W. and T. J. Foreman. 1994. A review of the biology and fisheries for North Pacific albacore (*Thunnus alalunga*). FAO Fish. Tech. Pap. 336(2):179-187.
- Bayliff, W. H. 1994. A review of the biology and fisheries for northern bluefin tuna (*Thunnus thynnus*) in the Pacific Ocean. *FAO Fish. Tech. Pap.* 336(2):244-295.
- Bedford, D. and C. W. Haugen. 1992. Thresher shark. In *California's Living Marine Resources: A Status Report*, edited by Leet, W. S., R. C.M.Dewees, Klingbeil, and E.J.Larson. California Sea Grant.
- Block, B. A., J. E. Keen, B. Castillo, H. Dewar, E. V. Freund, D. J. Marcinek, R. W. Brill, and C. Farwell. 1997. Environmental preferences of yellowfin tuna (*Thunnus albacares*) at the northern extent of its range. *Mar. Biol.* 130:119-132.
- Brodeur, R.D., Lorz, H. V., and Pearcy, W. G. 1987. Food habits and dietary variability of pelagic nekton of Oregon and Washington, 1979-1984.: NMFS. NOAA Tech. Rep.
- Casey, J. G. and N. E. Kohler. 1992. Tagging studies on the shortfin make shark (Isurus oxyrinchus) in the western North Atlantic. *Aust. J. Mar. Freshwater Res.* 43:45-60.
- Davis, L. A. 1991. Note, North Pacific pelagic driftnetting; untangling the high seas controversy. *S. Cal. Law Rev.* 64:1057.
- DeMartini, E. E., J. H. Uchiyama, and H. A. Williams. 2000. Sexual maturity, sex ratio, and size composition of swordfish, *Xiphias gladius*, caught by the Hawaii-based pelagic longline fishery. *Fish. Bull.*, *U. S.* 98:489-506.
- Eschmeyer, W. N., E. S. Herald, and H. Hammann. 1983. *A Field Guide to Pacific Coast Fishes of North America From the Gulf of Alaska to Baja California*. Boston: Houghton Mifflin.
- Fitch, J. E. and W. L. Craig. 1964. First records for the bigeye thresher (*Alopias superciliosus*) and slender tuna (*Allothunnus fallai*) from California, with notes on eastern Pacific scombrid otoliths. *Calif. Fish. Game* 50:195-206.
- Fitch, J. E. and R. J. Lavenberg. 1971. California marine food and game fishes. *Calif. Nat. Hist. Guide* 28:-179.
- Hanan, D. A., D. B. Holts, and A. L. Coan Jr. 1993. The California drift gill net fishery for sharks and swordfish 1981-82 through 1990-91. *California Dept. Fish and Game Fish Bull.* 175:-95.

- Harada, T. 1980. Maguro-rui yosei kenkyu no shinten to tenbo (Progress and future prospects in tuna culturing studies). Pages 50-58 in Japan Tuna Res. Conf. Proc., Far Seas Fish. Res. Lab.
- Harvey, J. T. 1989. Food habits, seasonal abundance, size and sex of the blue shark, Prionace glauca in Monterey Bay, California. Calif. *Fish Game* 75(1):33-44.
- Holts, D. B. 2001. Striped Marlin. In *California Living Marine Resources and Their Utilization*, edited by W.S.Leet and R.Klingbiel. California Department of Fish and Game.
- Holts, D. B. and D. W. Bedford. 1993. Horizontal and vertical movements of the shortfin make shark, Isurus oxyrinchus, in the Southern California Bight. *Aust. J. Mar. Freshwater Res.* 44:901-909.
- Hubbs, C. L. and R. L. Wisner. 1953. Food of marlin in 1951 off San Diego, California. *Calif. Fish Game* 39(1):127-131.
- IATTC (Inter-American Tropical Tuna Commission). 1990. Quarterly report of the Inter-American Tropical Tuna Commission. La Jolla, CA: IATTC.
- IATTC (Inter-American Tropical Tuna Commission). 2000. Annual Report 1998.
- IATTC (Inter-American Tropical Tuna Commission). 2001. Annual Report 1999.
- Ignell, S., Bailey, J., and Joyce, J. 1986. Observations on high-seas squid gill-net fisheries, North Pacific ocean, 1985. U.S. Dept. of Commerce, NOAA, Tech. Memo. NMFS-F/NWC105.
- Iverson, R. T. B. 1962. Food of the albacore, Thunnus germo (Lacepede), in the central and northeastern Pacific. *Fish. Bull.*, *U. S.* 62(214):459-481.
- Kikawa, S. 1957. The concentrated spawning areas of bigeye tuna in the western Pacific. *Rep. Nankai Reg. Fish. Res. Lab.* 5:145-157.
- Kikawa, S. 1961. The group maturity of bigeye tuna Parathunnus mebachi in the spawning area of Pacific. *Rep. Nankai Reg. Fish. Res. Lab.* 13:35-46.
- Laurs, M. R. and R. J. Lynn. 1991. North Pacific albacore ecology and oceanography. In *Biology, Oceanography and Fisheries of the North Pacific Transition Zone and Subarctic Frontal Zone*, edited by Wetherall, J. A. Pages 69-87. Washington, D.C.: NMFS.
- Laurs, R. M., C. Hooker, L. Hreha, and R. Lincoln. 1974. A uniform U.S. west coats logbook for albacore, *Thunnus alalunga* (Bonnaterre), and a coastwide albacore fishery data system. *Mar. Fish. Rev.* 37(11):14-21.
- Markaida, U. and Sosa-Nishizaki, O. 1998.
- Matsumoto, W. M., Skillman, R. A., and Dizon, A. E. 1984. Synopsis of biological data on skipjack tuna, *Katsuwonus pelamis*. NOAA Tech. Rep. Circular 451.
- Mearns, A. J., D. R. Young, R. J. Olson, and H. A. Schafer. 1981. Trophic structure and cesium-potassium ratio in pelagic ecosystems. *Calif. Coop. Oceanic Fish. Invest. (CalCOFI) Rep.* 22:99-

December 2006

- 110.
- Mio, S., T. Domon, K. Yoshida, and S. Matsumura. 1990. Preliminary study on change in shape of drifting nets experimentally placed in the sea. In *Proceedings of the Second International Conference on Marine Debris*, 27 April 1989, edited by R.S.Shomura and M.L.Godfrey. Pages 615-619. U.S. Dept. Commerce, NOAA Tech. Memo. NMFS, NOAA-TM-NMFS-SWFSC154.
- Nakamura, I. 1985. Billfishes of the world, an annotated and illustrated catalogue of marlins, sailfishes, spearfishes and swordfishes known to date. Rome: Food and Agriculture Organization.
- Nakano, H. 1994. Age, reproduction and migration of the blue shark in the North Pacific Ocean. *Bull. Nat. Res. Inst. Far Seas Fisheries* 31:141-256.
- Nakano, H. and H. Matsunaga. 1997. Acoustic tracking of bigeye thresher shark, Alopias superciliosus, in the eastern Pacific Ocean. *Indo-Pacific Fish Conference, Noumea, New Caledonia*, Shimizu, Japan: National Research Institute of Far Seas Fisheries.
- Nakano, H. and K. Nagasawa. 1996. Distribution of pelagic elasmobranchs caught by salmon research gillnets in the North Pacific. *Fish. Sci* 62(6):860-865.
- Norton, J. G. 1999. Apparent habitat extensions of dorado (*Coryphaena hippurus*) in response to climate transients in the California Current. *Scientia Marina* 63(3-4):239-260.
- Palko, B. J., Beardsley, G. L., and Richards, W. J. 1982. Synopsis of the biological data on dolphinfishes, *Coryphaena hippurus* Linnaeus and *Coryphaena equiselis* Linnaeus. FAO Fisheries Synopsis No. 130, NOAA Tech. Rep. NMFS Circular 443.
- PFMC (Pacific Fishery Management Council). 1981. Draft fishery management plan for billfish and oceanic sharks. Portland, OR: Pacific Fishery Management Council.
- PFMC (Pacific Fishery Management Council). 2003. Final management plan and environmental impact statement for U.S. west coast fisheries for highly migratory species. Portland, OR: PFMC. Aug. 2003.
- Pinkas, L. M. S. and I. L. K. Iverson. 1971. Food habits of albacore, bluefin tuna and bonito in California waters. *Calif. Dep. Fish Game, Fish Bull.*(152):1-105.
- Preti, A., S. E. Smith, and D. A. Ramon. 2001. Feeding habits of the common thresher shark (Alopias vulpinus) sampled from the California-based drift gill net fishery, 1998-99. *CalCOFI Reports* 42:145-152.
- PSMFC. 1990. Interjurisdictional Fishery Management Plan for Thresher Shark Off the Coasts of California, Oregon, and Washington. Portland, OR: Pacific States Marine Fisheries Commission.
- Restrepo, V. R., Thompson, G. G., and Mace, P. M. 1998. Technical Guidance on the use of precautionary approaches to implementing National Standard 1 of the Magnuson-Stevens Fishery Conservation and Management Act. Washington, D.C.: U.S. Dept. Commerce, NOAA, NMFS. NOAA Tech. Mem. NMFS-F/SPO-31.
- Saito, S. 1973. Studies on fishing of albacore (Thunnus alalunga Bonnaterre) by experimental deep-sea

- tuna longline. Hokkaido Univ. Mem. Fac. Fish. 21(2):107-184.
- Schaefer, K. M. 1998. Reproductive biology of yellowfin tuna (Thunnus albacares) in the eastern Pacific Ocean. *Inter-American Tropical Tuna Commission Bull.* 21(5):205-268.
- Sheehan, L. and R. Tasto. 2001. The Status of Habitats and Water Quality in California(s Coastal and Marine Environment. In *California's Living Marine Resources: A Status Report.*, edited by Leet, W. S., C.M.Dewees, R.Klingbeil, and E.J.Larson. Pages 29-45. Univ. California.
- Stick, K. C. and Hreha, L. 1989. Summary of the 1988 Washington/Oregon experimental thresher shark gill net fishery.: State of Washington Dept. Fisheries. Progress Rep. 275.
- Tricas, T. C. 1979. Relationships of the blue shark, Prionace glauca, and its prey species near Santa Catalina Island, California. *Fish. Bull.*, U. S.
- Ueyanagi, S. and Wares, P. G. 1975. Synopsis of biological data on striped marlin, *Tetrapturus audax* (Philippi), 1887. NOAA Technical Report NMFS SSRF-675.
- Uosaki, K. and W. H. Bayliff. 1999. A review of the Japanese longline fishery for tunas and billfishes in the eastern Pacific Ocean, 1988-1992. *Inter-American Tropical Tuna Commission Bull*. 21(6):273-488.
- Von Brandt, A. 1984. Fish Catching Methods of the World Fish: News Books.
- WPRFMC (Western Pacific Region Fishery Management Council). 1994. Management of U.S. Pacific pelagic fisheries: Single council designation.

Attachment 1: List of Figures and Tables from the August 2003 HMS FMP/FEIS

LIST OF FIGURES

Major HMS ports by average annual share of total HMS landings, 1981-98	Ch 2 Pg 35
Proportion of vessels whose principle species is a HMS and whose principle port is	
Westport, WA of all vessels making HMS landings, and the proportion of these	
vessels of the total number of vessels making landings in Westport, 1981-99	Ch 2 Pg 40
Proportion of HMS landings and exvessel revenues of total landings and exvessel revenues	
in Westport, WA, 1981-99	
Number of processors/buyers in Westport, WA 1981-99	Ch 2 Pg 41
Total income multipliers for landings of HMS of species in the port of Westport, WA, based	
on 1996 landings and exvessel revenues	Ch 2 Pg 41
Proportion of vessels whose principle species is a HMS and whose principle port is Ilwaco,	_
WA of all vessels making HMS landings, and the proportion of these	
vessels of the total number of vessels making landings in Ilwaco, 1981-99	Ch 2 Pg 44
Proportion of HMS landings and exvessel revenues of total landings and exvessel	J
revenues in Ilwaco, WA, 1981-99	Ch 2 Pg 44
Number of processors/buyers in Ilwaco, WA 1981-99	
Total income multipliers for landings of HMS of species in the port of Ilwaco, WA, based	Ü
on 1996 landings and exvessel revenues	Ch 2 Pg 45
Proportion of vessels whose principle species is a HMS and whose principle port is Astoria,	Ü
OR of all vessels making HMS landings, and the proportion of these	
vessels of the total number of vessels making landings in Astoria, 1981-99	Ch 2 Pg 52
Proportion of HMS landings and exvessel revenues of total landings and exvessel revenues	ŭ
in Astoria, OR, 1981-99	Ch 2 Pg 52
Number of processors/buyers in Astoria, OR 1981-99	
Total income multipliers for landings of HMS of species in the port of Astoria, OR, based	Ü
on 1996 landings and exvessel revenues	Ch 2 Pg 53
Proportion of vessels whose principle species is a HMS and whose principle port is Newport,	J
OR of all vessels making HMS landings, and the proportion of these	
vessels of the total number of vessels making landings in Newport, 1981-99	Ch 2 Pg 56
Proportion of HMS landings and exvessel revenues of total landings and exvessel revenues	J
in Newport, OR, 1981-99	Ch 2 Pg 56
Number of processors/buyers in Newport, OR 1981-99	
Total income multipliers for landings of HMS of species in the port of Newport, OR, based	J
on 1996 landings and exvessel revenues	Ch 2 Pg 57
Proportion of vessels whose principle species is a HMS and whose principle port is Coos	J
Bay, OR of all vessels making HMS landings, and the proportion of these	
vessels of the total number of vessels making landings in Coos Bay, 1981-99	Ch 2 Pg 61
Proportion of HMS landings and exvessel revenues of total landings and exvessel revenues	J
in Coos Bay, OR, 1981-99	Ch 2 Pg 61
Number of processors/buvers in Coos Bay, OR 1981-99	
Total income multipliers for landings of HMS of species in the port of Coos Bay, OR, based	J
on 1996 landings and exvessel revenues	Ch 2 Pg 62
Proportion of vessels whose principle species is a HMS and whose principle port is	Ü
Crescent City, CA of all vessels making HMS landings, and the proportion of	
these vessels of the total number of vessels making landings in Crescent City,	
1981-99	Ch 2 Pg 69
Proportion of HMS landings and exvessel revenues of total landings and exvessel revenues	Ũ

in Crescent City, CA, 1981-99	
Number of processors/buyers in Crescent City, CA 1981-99	Cli 2 Pg 70
Total income multipliers for landings of HMS of species in the port of Crescent City, CA,	Ch 2 Da 70
based on 1996 landings and exvessel revenues	Cli 2 Pg 70
Proportion of vessels whose principle species is a HMS and whose principle port is Eureka,	
CA of all vessels making HMS landings, and the proportion of these vessels	Ch 2 D~ 72
of the total number of vessels making landings in Eureka, 1981-99	Cn 2 Pg 73
Proportion of HMS landings and exvessel revenues of total landings and exvessel revenues	Ch 2 D~ 72
in Eureka, CA, 1981-99	
Number of processors/buyers in Eureka, CA 1981-99	Cn 2 Pg 74
Total income multipliers for landings of HMS of species in the port of Eureka, CA, based on	Ob 0 D= 74
1996 landings and exvessel revenues	Cn 2 Pg 74
Proportion of vessels whose principle species is a HMS and whose principle port is Fort	
Bragg, CA of all vessels making HMS landings, and the proportion of these	OL 0 D. 77
vessels of the total number of vessels making landings in Fort Bragg, 1981-99	Cn 2 Pg //
Proportion of HMS landings and exvessel revenues of total landings and exvessel revenues	O. O.D
in Fort Bragg, CA, 1981-99	
Number of processors/buyers in Fort Bragg, CA 1981-99	Ch 2 Pg 78
Total income multipliers for landings of HMS of species in the port of Fort Bragg, CA, based	
on 1996 landings and exvessel revenues	Ch 2 Pg 78
Proportion of vessels whose principle species is a HMS and whose principle port is Bodega	
Bay, CA of all vessels making HMS landings, and the proportion of these	
vessels of the total number of vessels making landings in Bodega Bay,	
1981-99	Ch 2 Pg 85
Proportion of HMS landings and exvessel revenues of total landings and exvessel revenues	
in Bodega Bay, CA, 1981-99	
Number of processors/buyers in Bodega Bay, CA 1981-99	Ch 2 Pg 86
Total income multipliers for landings of HMS of species in the port of Bodega Bay, CA,	
based on 1996 landings and exvessel revenues	Ch 2 Pg 86
Proportion of vessels whose principle species is a HMS and whose principle port is San	
Francisco Area, CA of all vessels making HMS landings, and the proportion of	
these vessels of the total number of vessels making landings in the San	
Francisco Area, 1981-99	Ch 2 Pg 93
Proportion of HMS landings and exvessel revenues of total landings and exvessel revenues	
in San Francisco Bay Area, CA, 1981-99	Ch 2 Pg 93
Number of processors/buyers in the San Francisco Bay Area, CA 1981-99	
Total income multipliers for landings of HMS of species in the San Francisco Bay Area	
Proportion of vessels whose principle species is a HMS and whose principle port is Moss	Ŭ
Landing, CA of all vessels making HMS landings, and the proportion of these	
vessels of the total number of vessels making landings in Moss Landing,	
1981-99	Ch 2 Pg 102
Proportion of HMS landings and exvessel revenues of total landings and exvessel revenues	3
in Moss Landing, CA, 1981-99	Ch 2 Pa 102
Number of processors/buyers in Moss Landing, CA 1981-99	Ch 2 Pg 102
Total income multipliers for landings of HMS of species in the port of Moss Landing, CA,	g
based on 1996 landings and exvessel revenues	Ch 2 Pa 103
Proportion of vessels whose principle species is a HMS and whose principle port is	J., g . c c
Monterey, CA of all vessels making HMS landings, and the proportion of these	
vessels of the total number of vessels making landings in Monterey, 1981-99	Ch 2 Pa 107
Proportion of HMS landings and exvessel revenues of total landings and exvessel revenues	311 Z 1 g 107
in Monterey, CA, 1981-99	Ch 2 Pa 107
Number of processors/buyers in Monterey, CA 1981-99	Ch 2 Pa 109
Total income multipliers for landings of HMS of species in the port of Monterey, CA, based	511 Z 1 g 100
on 1996 landings and exvessel revenues	Ch 2 Pa 108
on 1000 landings and oxyosoci toyondos	5.1 2 1 g 100

Proportion of vessels whose principle species is a HMS and whose principle port is Morro

Bay, CA of all vessels making HMS landings, and the proportion of these vessels of the total number of vessels making landings in Morro Bay,		
1981-99	Ch 2 Pa	115
Proportion of HMS landings and exvessel revenues of total landings and exvessel revenues in Morro Bay, CA, 1981-99	_	
Number of processors/buyers in Morro Bay, CA 1981-99	Chapa	110
Total income multipliers for landings of HMS of species in the port of Morro Bay, CA, based	Cli 2 Pg	110
on 1996 landings and exvessel revenues	Ch 2 Pg	116
Proportion of vessels whose principle species is a HMS and whose principle port is Santa		
Barbara area, CA of all vessels making HMS landings, and the proportion of		
these vessels of the total number of vessels making landings in the Santa		
Barbara area, 1981-99	Ch 2 Pg	124
Proportion of HMS landings and exvessel revenues of total landings and exvessel revenues	· ·	
in Santa Barbara area, CA, 1981-99	Ch 2 Pg	124
Number of processors/buyers in the Santa Barbara area 1981-99	Ch 2 Pg	125
Total income multipliers for landings of HMS of species in the Santa Barbara area, CA,	•	
based on 1996 landings and exvessel revenues	Ch 2 Pg	125
Proportion of vessels whose principle species is a HMS and whose principle port is San	· ·	
Pedro, CA of all vessels making HMS landings, and the proportion of these		
vessels of the total number of vessels making landings in San Pedro,		
1981-99	Ch 2 Pg	132
Proportion of HMS landings and exvessel revenues of total landings and exvessel revenues	· ·	
in San Pedro, CA, 1981-99	Ch 2 Pg	132
Number of processors/buyers in San Pedro, CA 1981-99	Ch 2 Pg	133
Total income multipliers for landings of HMS of species in the port of San Pedro, CA, based	_	
on 1996 landings and exvessel revenues	Ch 2 Pg	133
Proportion of vessels whose principle species is a HMS and whose principle port is Terminal	•	
Island, CA of all vessels making HMS landings, and the proportion of these vessels		
of the total number of vessels making landings in Terminal Island, 1981-99	Ch 2 Pg	136
Proportion of HMS landings and exvessel revenues of total landings and exvessel revenues		
in Terminal Island, CA, 1981-99		
Number of processors/buyers in Terminal Island, CA 1981-99	Ch 2 Pg	137
Total income multipliers for landings of HMS of species in the port of Terminal Island, based		
on 1996 landings and exvessel revenues	Ch 2 Pg	137
Proportion of vessels whose principle species is a HMS and whose principle port is San		
Diego, CA of all vessels making HMS landings, and the proportion of these vessels		
of the total number of vessels making landings in San Diego, 1981-99	Ch 2 Pg	145
Proportion of HMS landings and exvessel revenues of total landings and exvessel revenues		
in San Diego, CA, 1981-99	Ch 2 Pg	145
Number of processors/buyers in San Diego, CA 1981-99	Ch 2 Pg	146
Total income multipliers for landings of HMS of species in the port of San Diego, based on		
1996 landings and exvessel revenues	Ch 2 Pg	146
Figure 2-1. Average Samoa 4 to 7.5 pound Tuna and Diesel Fuel Prices, 1989-2000	Ch 2 Pa	164
Figure 2-2. Total CPFV Fishing Effort, 1980-1998		
Figure 2-3. California CPFV Tuna Catch, 1980-1998		
Figure 2-4. California CPFV catch for 1998, by CDFG block number for albacore		
Figure 2-5. California CPFV catch for 1998, by CDFG block number for yellowfin tuna		
Figure 2-6. California CPFV catch for 1998, by CDFG block number for bluefin tuna		
Figure 2-7. California CPFV catch for 1998, by CDFG block number for bigeye tuna		
Figure 2-8. California CPFV catch for 1998, by CDFG block number for skipjack tuna		
Figure 2-9. California CPFV catch for 1998, by CDFG block number for dorado.		
Figure 2-10. California CPFV catch-per-angler-hour for 1998, by block number for albacore		
Figure 2-11. California CPFV catch-per-angler-hour for 1998, by block number for	. 3	,
yellowfin tuna	Ch 2 Pg	174
Figure 2-12. California CPFV catch-per-angler-hour for 1998, by block number for	3	

bluefin tuna	Ch 2 Pg	g 175
Figure 2-13. California CPFV catch-per-angler-hour for 1998, by block number for		_
bigeye tuna	.Ch 2 Po	g 176
Figure 2-14. California CPFV catch-per-angler-hour for 1998, by block number for	01 0 0	4
skipjack tuna	Ch 2 PC	g 1//
Figure 2-15. California CPFV catch-per-angler-hour for 1998, by block number for dorado Figure 2-16. Reported albacore recreational CPUE, 1980-1998		
Figure 2-16. Reported abacore recreational CPOE, 1960-1996	CII Z PÇ	y 179
and the San Diego Marlin Club, 1906-1996. (Data unavailable for some years)	Ch 2 Pc	າ 180
Figure 2-18. Southern California Marlin Catch, for selected angling clubs, 1900-2000.	Onzig	9 100
(Data unavailable for some years)	Ch 2 Po	a 181
Figure 2-19. Average weight of striped marlin weighed in at selected southern California		9
angling clubs,1903-1998	Ch 2 Pg	g 182
Figure 2-20. Catch rates for striped marlin in southern California, Baja California, and		-
Hawaii, 1968-1999	Ch 2 Po	g 183
Figure 2-21. Striped marlin movements from tag recaptures in the north eastern Pacific (A)		
and detail of returns for southern California and Baja California, Mexico (B).		
Arrowheads indicate point of recapture and shaft point of release	.Ch 2 Pç	g 184
Figure 2-22. Broadbill swordfish movements from tag recaptures in the eastern North	a	
Pacific (A) and detail of southern California (B).		
Figure 2-23. Number of vessels with HMS landings 1981-99		
Figure 2-24. Number of HMS landings, 1981-99.		
Figure 2-25. HMS landings 1981-99		
Figure 2-26. Vessel length distribution for vessels whose principle fishery was albacore	CII Z PÇ	y ros
surface hook-and-line by length category (ft) and selected years	Ch 2 Pc	າ 100
Figure 2-28. Vessel length distribution for vessels whose principle fishery was coastal	Onzig	y 100
purse seine by length category (ft) and selected years	Ch 2 Pc	n 191
Figure 2-29. Vessel length distribution for vessels whose principle fishery was swordfish		9
and shark drift gillnet by length category (ft) and selected years	Ch 2 Pg	g 192
Figure 2-30. Vessel length distribution for vessels whose principle fishery was swordfish		-
harpoon by length category (ft) and selected years	Ch 2 Po	g 193
Figure 2-31. Vessel length distribution for vessels whose principle fishery was large purse		
seine by length category (ft) and selected years	Ch 2 Po	g 194
Figure 2-32. Vessel length distribution for vessels whose principle fishery was HMS longline	a	
by length category (ft) and selected years	Ch 2 Po	g 195
Figure 2-33. Vessel length distribution for vessels whose principle fishery was albacore		
surface hook-and-line and whose principle port was in Southern California by	Ch a D	~ 100
length category (ft) and selected years	Ch Z PÇ	y 196
surface hook-and-line and whose principle port was in Central California by		
length category (ft) and selected years	Ch 2 Po	า 197
Figure 2-35. Vessel length distribution for vessels whose principle fishery was albacore	01121	9 101
surface hook-and-line and whose principle port was in Northern California by		
length category (ft) and selected years	Ch 2 Pc	g 198
Figure 2-36. Vessel length distribution for vessels whose principle fishery was albacore		•
surface hook-and-line and whose principle port was in Oregon by length		
category (ft) and selected years	Ch 2 Po	g 199
Figure 2-37. Vessel length distribution for vessels whose principle fishery was albacore		
surface hook-and-line and whose principle port was in Washington by length	a	
category (ft) and selected years	Ch 2 Po	g 200
Figure 2-38. Vessel length distribution for vessels whose principle fishery was swordfish		
and shark drift gillnet and whose principle port was in Southern California by	Ch 2 D	~ 204
length category (ft) and selected years	OH Z P(y 201
and shark drift gillnet and whose principle port was in Central California by		
and the second s		

length category (ft) and selected years	Ch 2 Pg 202
and shark drift gillnet and whose principle port was in Northern California by length category (ft) and selected years	Ch 2 Pa 203
Figure 2-41. U.S. per capita seafood consumption, 1960-99	Ch 2 Pg 204
Figure 3-1. General model of maximum sustainable yield and optimum yield control rules, according to Restrepo, et al	Ch 3 Pa 11
Figure 3-2. MSY control rules for tunas and billfishes	Ch 3 Pg 15
Figure 3-3. General MSY control rules for sharks, with an OY example	. Ch 3 Pg 22
Figure 4-1. Major current and water mass systems that influence essential fish habitat of	
highly migratory management unit species in the U.S. west coast EEZ	Ch 4 Pg 15
thus the distribution of highly migratory management unit species	Ch 4 Pg 16
Figure 9-1. Pacific Leatherback conservation area drift gillnet closed area August 15	Ob 0 D = 404
through November 15Figure 9-2. Industry-proposed longline fishing area (EEZ longline Alt.#4)	
Figure 9-3. Distribution of California-based high seas longline effort (above) and Hawaii -based high seas longline effort (below), 1994-2000.	011 9 1 g 122
(A. Coan, SWFSC/NMFS, La Jolla)	Ch 9 Pg 123

LIST OF TABLES

Number of vessels with HMS landings, for which Westport, WA is their principle port, by their principle species, 1981-99	. Ch 2 Pg 38
Number of vessels making HMS landings, and HMS landings (mt) and exvessel revenues	. CH 2 F g 30
(1999 \$) by species group, 1981-99	. Ch 2 Pg 39
Number of vessels with HMS landings, for which Ilwaco, WA is their principle port, by their principle species, 1981-99	. Ch 2 Pg 42
Number of vessels making HMS landings, and HMS landings (mt) and exvessel revenues (1999 \$) by species group, 1981-99	
Washington State HMS Communities Demographic and Economic Activity Summary	. Ch 2 Pg 46
Number of vessels with HMS landings, for which Astoria, OR is their principle port, by their principle species, 1981-99	
Number of vessels making HMS landings, and HMS landings (mt) and exvessel revenues (1999 \$) by species group, OR, 1981-99.	
Number of vessels with HMS landings, for which Newport, OR is their principle port, by their	
principle species, 1981-99	. Ch 2 Pg 54
Number of vessels making HMS landings, and HMS landings (mt) and exvessel revenues (1999 \$) by species group, 1981-99	. Ch 2 Pg 55
Number of vessels with HMS landings, for which Coos Bay, OR is their principle port, by their	
principle species, 1981-99	. Ch 2 Pg 59
Number of vessels making HMS landings, and HMS landings (mt) and exvessel revenues	
(1999 \$) by species group, OR, 1981-99	
Oregon State HMS Communities Demographic and Economic Activity Summary	. Ch 2 Pg 63
Number of vessels with HMS landings, for which Crescent City, CA is their principle port, by their principle species, 1981-99	. Ch 2 Pg 67
Number of vessels making HMS landings, and HMS landings (mt) and exvessel revenues	
(1999 \$) by species group, 1981-99	. Ch 2 Pg 68
Number of vessels with HMS landings, for which Eureka, CA is their principle port, by their principle species, 1981-99	. Ch 2 Pg 71
Number of vessels making HMS landings, and HMS landings (mt) and exvessel revenues	
(1999 \$) by species group, 1981-99	. Ch 2 Pg 72
Number of vessels with HMS landings, for which Fort Bragg, CA is their principle port, by	
their principle species, 1981-99	. Ch 2 Pg 75
Number of vessels making HMS landings, and HMS landings (mt) and exvessel revenues	. o g . o
(1999 \$) by species group, 1981-99	. Ch 2 Pg 76
Northern California HMS Communities Demographic Profiles	
Number of vessels with HMS landings, for which Bodega Bay, CA is their principle port, by	. 01121970
their principle species, 1981-99	. Ch 2 Pg 83
Number of vessels making HMS landings, and HMS landings (mt) and exvessel revenues	. 01121900
(1999 \$) by species group, 1981-99	. Ch 2 Pg 84
Sonoma County HMS Communities Demographic Profiles.	. Cli 2 Fy 04
	. Clizry or
Number of vessels with HMS landings, for which San Francisco Bay Area is their principle	. Ch 2 Pg 91
port, by their principle species, 1981-99	. Ch z Pg 91
Number of vessels making HMS landings, and HMS landings (mt) and exvessel revenues	Ol- 0 D- 00
(1999 \$) by species group, 1981-99	
San Francisco Bay Area HMS Communities Demographic Profiles.	. Ch 2 Pg 95
Number of vessels with HMS landings, for which Moss Landing, CA is their principle port, by	OL 0 D. 400
their principle species, 1981-99	Ch 2 Pg 100
Number of vessels making HMS landings, and HMS landings (mt) and exvessel revenues	0.05.
(1999 \$) by species group, CA, 1981-99	Ch 2 Pg 101
Number of vessels with HMS landings, for which Monterey, CA is their principle port, by their	.
principle species, 1981-99	Ch 2 Pg 105
Number of vessels making HMS landings, and HMS landings (mt) and exvessel revenues	

(1999 \$) by species group, 1981-99	Ch 2 Pg 106
Monterey County California HMS Communities Demographic Profiles.	Ch 2 Pg 109
Number of vessels with HMS landings, for which Morro Bay, CA is their principle port, by	
their principle species, 1981-99	Ch 2 Pg 113
Number of vessels making HMS landings, and HMS landings (mt) and exvessel revenues	a
(1999 \$) by species group, 1981-99	Ch 2 Pg 114
San Louis Obispo County California HMS Communities Demographic Profiles	Ch 2 Pg 117
Number of vessels with HMS landings, for which Santa Barbara area is their principle port,	Ch 0 D~ 400
by their principle species, 1981-99.	Ch 2 Pg 122
Number of vessels making HMS landings, and HMS landings (mt) and exvessel revenues (1999 \$) by species group, 1981-99	Ch 2 Pg 123
Santa Barbara Area California HMS Communities Demographic Profiles	Ch 2 Pg 126
Number of vessels with HMS landings, for which San Pedro, CA is their principle port, by	On 2 1 g 120
their principle species, 1981-99	Ch 2 Pg 130
Number of vessels making HMS landings, and HMS landings (mt) and exvessel revenues	5 <u>-</u> . g . c c
(1999 \$) by species group, 1981-99	Ch 2 Pg 131
Number of vessels with HMS landings, for which Terminal Island, CA is their principle port,	3
by their principle species, 1981-99	Ch 2 Pg 134
Number of vessels making HMS landings, and HMS landings (mt) and exvessel revenues	_
(1999 \$) by species group, 1981-99	Ch 2 Pg 135
Los Angeles County California HMS Communities Demographic Profiles	Ch 2 Pg 138
Number of vessels with HMS landings, for which San Diego, CA is their principle port, by	
their principle species, 1981-99	Ch 2 Pg 143
Number of vessels making HMS landings, and HMS landings (mt) and exvessel revenues	01 0 5 444
(1999 \$) by species group, 1981-99	Ch 2 Pg 144
San Diego County California HMS Communities Demographic Profiles	Ch 2 Pg 147
Statewide total income multipliers (\$ per pound landed) for landings of HMS in Washington,	Ch 2 Da 152
Oregon and California based on 1996 landings and exvessel revenues	Ch 2 Pg 152
Oregon and California based on 1996 landings and exvessel revenues	Ch 2 Pg 152
Percentage of statewide total income impacts for HMS landings in Washington, Oregon and	O11 2 1 g 132
California based on 1996 landings and exvessel revenues.	Ch 2 Pg 153
Gamerina accession records and orrecord records and orrecords	5 · g . · · ·
Table 2-1. Pacific coast commercial landings of highly migratory species, 1981-99	Ch 2 Pg 205
Table 2-2. Pacific coast real commercial exvessel revenues (1999 \$) ¹ from highly	J
migratory species landings by all gears, 1981-99	Ch 2 Pg 206
Table 2-4. World catches of the principal market species of tunas, in thousands of metric	
tons (from FAO yearbooks of fisheries statistics through the IATTC)	Ch 2 Pg 207
Table 2-4. Catches of bluefin, in metric tons, in the Pacific Ocean	Ch 2 Pg 208
Table 2-5. Pacific Ocean and World Catches of Swordfish (mt), 1971-97	Ch 2 Pg 209
Table 2-6. Commercial landings of highly migratory species in Washington, 1981-99	Ch 2 Pg 210
Table 2-7. Real commercial exvessel revenues (1999 \$) ¹ from highly migratory species	Ob 0 D= 044
landings in Washington, 1981-99 Table 2-8. Commercial landings of highly migratory species in Oregon, 1981-99	Ch 2 Pg 211
Table 2-8. Commercial landings of highly migratory species in Oregon, 1981-99	Ch 2 Pg 212
Oregon, 1981-99	Ch 2 Pg 213
Table 2-10. Commercial landings of highly migratory species in California, 1981-99	Ch 2 Pg 214
Table 2-11. Real exvessel revenues (1999 \$) ¹ from landings of highly migratory species	011219214
in California, 1981-99	Ch 2 Pg 215
Table 2-12. Landings (round mt) in the Pacific coast albacore surface hook-and-line	011219210
fishery, 1981-99	Ch 2 Pg 216
Table 2-13. Real exvessel revenues (1999 \$) ¹ for the Pacific coast albacore surface	
hook-and-line fishery, 1981-99	Ch 2 Pg 217
Table 2-14. Fishery Statistics for the U.S. South Pacific Albacore Troll Fishery	Ch 2 Pg 218
Table 2-15. Canadian Commercial Troll Fishery Landing at U.S. Pacific Coast Ports	Ch 2 Pg 219
Table 2-16. Percentages of Catch and Effort by Fishing Areas (U.S. EEZ, Canada EEZ and	-

High Seas) for U.S. Albacore Troll Vessels	Ch 2 Pg 219
Table 2-17. Percentages of Catch and Effort by Fishing Areas (U.S. EEZ, Canada EEZ and	
High Seas) for Canadian Albacore Troll Vessels	Ch 2 Pg 219
Table 2-18. Landings (round mt) of the albacore surface hook-and-line fishery in	Ob 0 D = 000
Washington, 1981-99	Ch 2 Pg 220
Table 2-19. Real exvessel revenues (1999 \$) ¹ from albacore surface hook-and-line fishery	Ch 2 Da 221
landings in Washington, 1981-99 Table 2-20. Landings (round mt) of the albacore surface hook-and-line fishery in Oregon,	Ch 2 Pg 221
	Ch 2 Pg 222
1981-99	CII 2 FY 222
landings in Oregon, 1981-99	Ch 2 Pg 223
Table 2-22. Landings (round mt) of the albacore surface hook-and-line fishery in	On 2 1 g 223
California, 1981-99	Ch 2 Pg 224
Table 2-23. Real exvessel revenues (1999 \$) ¹ from albacore surface hook-and-line fishery	O11 2 1 g 22-1
landings in California, 1981-99	Ch 2 Pg 225
Table 2-24. Numbers and carrying capacities, in metric tons, of vessels of the eastern	011 Z 1 g ZZ0
Pacific Ocean (EPO) tuna fleet. Information for 1950-1960 is given in Table 4	
of the IATTC Annual Report for 1988. The data for 1999 are preliminary	Ch 2 Pg 226
Table 2-25. Estimates of the numbers and carrying capacities, in metric tons, of vessels	o g
(exclusive of longliners and miscellaneous small vessels) of the EPO tuna	
fleet in 1998 by flag, gear, and size class. Each vessel is included in the	
totals for each flag under which it fished during the year, but is included only	
once in "Grand total." Therefore the grand totals may not equal the sums of	
the individual flag entries. PS = purse seiner; BB = baitboat	Ch 2 Pg 227
Table 2-26. Preliminary estimates of the numbers and carrying capacities, in metric tons,	J
of vessels (exclusive of longliners and miscellaneous small vessels) of the	
EPO tuna fleet in 1999 by flag, gear, and size class. Each vessel is included	
in the totals for each flag under which it fished during the year, but is included	
only once in "Grand total." Therefore the "Grand totals" may not equal the	
sums of the individual flag entries. PS = purse seiner; BB = baitboat	Ch 2 Pg 228
Table 2-27. Estimated catches by surface gear, in metric tons, of the EPO tuna fleet.	
YFT = yellowfin; SKJ = skipjack; BET = bigeye; PBF = bluefin; BEP = bonito;	
ALB = albacore; BKJ = black skipjack; Misc. = other species, including sharks,	
other tunas, and miscellaneous fishes; CYRA = Commission's Yellowfin	
Regulatory Area; Outside = area between the CYRA and 150W. The 1999	OL 0 D. 000
data are preliminary	Ch 2 Pg 229
Table 2-28. Estimates of the catches and landings, in metric tons, of tunas caught by	
surface gear in the EPO in 1998, by species and vessel flag (upper panel)	Ch 2 Da 221
and location where processed (lower panel)	CI1 2 Fg 231
Tuna Fleet	
Table 2-30. Preliminary Estimates of the Catches (mt) of Tunas in the EPO 2000 by	On 2 1 g 232
Species and Vessel Flag	Ch 2 Pg 233
Table 2-31. West Coast landings (round mt) in the Pacific purse seine fishery, 1981-99	Ch 2 Pg 234
Table 2-32. West Coast real exvessel revenues (1999 \$) ¹ for the Pacific purse seine	On 2 1 g 20 1
fishery, 1981-99	Ch 2 Pg 235
Table 2-33. Catch (t) by Purse Seine Vessels for the Central-Western Pacific Ocean,	o g
1975-1999	Ch 2 Pg 236
Table 2-34. Number of Purse Seine Vessels in Central-Western Pacific Tuna Fishery	Ch 2 Pg 241
Table 2-35. Fleet Performance Statistics for U.S. Tuna Purse Seiners Fishing in the	- 3
Central-Western Pacific	Ch 2 Pg 244
Table 2-36. Catches (mt) and Catch-Per-Unit Effort (mt/day fished) for the U.S. Tuna	J
Purse Seine Fishery in the Central- Western Pacific Ocean	Ch 2 Pg 245
Table 2-37. Imports of Canned Tuna for the U.S. (1000 mt)	Ch 2 Pg 246
Table 2-38. Average Exvessel Prices for Tuna Delivered to U.S. Canneries by U.S.	-
Vessels, 1950-1997	Ch 2 Pg 247

Table 2-39. U.S. Catches (mt) of Bluefin Tuna in the North Pacific	Ch 2 Pg 249
Table 2-40. Landings (round mt) by the west coast drift gillnet fishery in Oregon, 1981-99 Table 2-41. Real exvessel revenues (1999 \$) ¹ from drift gillnet fishery landings in Oregon,	Ch 2 Pg 250
1981-99	Ch 2 Pg 251
Table 2-42. Landings (round mt) of the drift gillnet fishery in California, 1981-99	Ch 2 Pg 252
California, 1981-99	Ch 2 Pg 253
Table 2-44. Landings (round mt) in the Pacific coast drift gillnet fishery, 1981-99	Ch 2 Pg 254
1981-99	Ch 2 Pg 255
Table 2-46. Landings (round mt) in the Pacific coast harpoon fishery, 1981-99	Ch 2 Pg 256
Table 2-47. Real exvessel revenues (1999 \$) ¹ for the Pacific coast harpoon fishery,	
1981-99	Ch 2 Pg 257
Table 2-48. Landings (mt) by California-Based Longline Vessels Fishing Beyond the U.S. EEZ	Ch 2 Pg 258
Table 2-49. Percentage Species Composition (by Weight) of Landings by California-	
Based Longline Vessels Fishing Beyond the U.S. EEZ	Ch 2 Pg 259
Table 2-50. Landings (round mt) in the Pacific coast pelagic longline fishery, 1981-99	Ch 2 Pg 260
Table 2-51. Landings (round mt) of the pelagic longline fishery in Oregon, 1981-99	Ch 2 Pg 261
Table 2-52. Landings (round mt) of the pelagic longline fishery in California, 1981-99	Ch 2 Pg 262
Table 2-53. Real exvessel revenues (1999 \$) ¹ for the Pacific coast pelagic longline fishery, 1981-99	Ch 2 Pg 263
Table 2-54. Real exvessel revenues (1999 \$) ¹ from pelagic longline fishery landings in Oregon, 1981-99	Ch 2 Pg 264
Table 2-55. Real exvessel revenues (1999 \$) ¹ from pelagic longline fishery landings in California, 1981-99	Ch 2 Pg 265
Table 2-56. Reported catch in number of fish from California gillnet logbooks (drift only) for 2000 and 2001	Ch 2 Pg 266
Table 2-57. Imports of Swordfish Into The United States, 1975-1966 (kg)	Ch 2 Pg 267
Table 2-58. California CPFV Catch (no. Of Fish) of HMS for the years 1980 to 1998	Ch 2 Pg 268
Table 2-59. Estimated west coast HMS recreational catches (1,000s of fish) and effort	J
(1,000s of angler trips), 1981-98	Ch 2 Pg 270
boats from S. California waters, 1981-98	Ch 2 Pg 271
Table 2-61. West Coast charter and partyboat albacore catch, 1971-1984	Ch 2 Pg 272
Table 2-62. Total Economic Impact of San Diego Bay Sportfish Businesses	Ch 2 Pg 273
Table 2-63. Summary of all fish tagged in 2000 with releases and recoveries for 1963-2000	Ch 2 Pg 274
Table 2-64. Number of vessels with Pacific coast HMS commercial landings by species,	C11 2 1 9 214
1981-99	Ch 2 Pg 275
Table 2-65. Number of vessels with Pacific coast HMS commercial landings by gear type	Ch 0 D~ 070
and species, 1981-99	Ch 2 Pg 276
Table 2-67. Number of vessels with HMS landings by principle species ¹ and principle gear	Ch 2 Pg 279
categories ² , 1981-99	Ch 2 Pg 280
Table 2-68. Number of HMS vessels ¹ with HMS landings by their principle port ² , 1981-99 Table 2-69. Number of vessels with HMS landings-whose principle species ¹ is a non-HMS	Ch 2 Pg 283
species by their principle species group and all gears, 1981-99	Ch 2 Pg 284
Table 2-70. Number of annual landings by HMS vessels ¹ by principle species ² and principle gear ³ categories, 1981-99	Ch 2 Pg 285
Table 2-71. Number of HMS landings by vessels whose principle species ¹ is a non-HMS,	
by principle species group and all gears, 1981-99	Ch 2 Pg 288
gear ⁴ categories, 1981-99	Ch 2 Pg 289
principle species ³ and principle gear ⁴ categories, 1981-99	Ch 2 Pg 293

Table 2.74 Total UMS landings (mt) for vessels with a non-UMS principle energies hy	
Table 2-74. Total HMS landings (mt) for vessels with a non-HMS principle species ¹ by principle species, all gears, 1981-99	Ch 2 Pg 296
Table 2-75. HMS real exvessel revenues (1999 dollars) ¹ for vessels whose principle species	
is a non-HMS, by principle species, all gears, 1981-99	Ch 2 Pg 297
Table 2-76. Number of HMS vessels by principal HMS fishery ¹ that had available length	_
data ² , 1981-99 Table 2-77. Number of HMS vessels by principal HMS fishery ¹ whose principal port ² was	Ch 2 Pg 298
Table 2-77. Number of HMS vessels by principal HMS fishery whose principal port was	
in Southern California, 1981-99 Table 2-78. Number of HMS vessels by principal HMS fishery ¹ whose principal port ² was	Ch 2 Pg 299
Table 2-78. Number of HMS vessels by principal HMS fishery' whose principal port ² was	OL 0 D. 000
in Central California, 1981-99 Table 2-79. Number of HMS vessels by principal HMS fishery ¹ whose principal port ² was	Ch 2 Pg 300
in Northern California, 1981-99	Ch 2 Pg 301
Table 2-80. Number of HMS vessels by principal HMS fishery ¹ whose principal port ² was	C11 2 1 g 301
in Oregon, 1981-99	Ch 2 Pg 302
Table 2-81. Number of HMS vessels by principal HMS fishery ¹ whose principal port ² was	o g
in Washington, 1981-99	Ch 2 Pg 303
Table 2-82. Total catches (ton) of tunas in the Pacific Ocean by species, by gear.	_
Symbols: '' = missing data; '_' = no effort, hence no catch; '0' = effort, but	
no catch; estimates in parentheses have been carried over from previous or	
subsequent years. Data from SPC 1999 yearbook (albacore, bigeye, skipjack,	01 0 5 004
yellowfin) and ISC bluefin working group	Ch 2 Pg 304
Table 2-83. Per Capita U.S. Fish Consumption	Ch 2 Pg 307
Table 2-84. U.S. Annual Per Capita Consumption of Canned Fishery Products, 1995-99 Table 2-85. U.S. Annual Per Capita Consumption of Certain Fishery Items, 1995-99	Ch 2 Pg 308 Ch 2 Pg 309
Table 2-86. Most Popular Seafood Consumption per Capita in USA	Ch 2 Pg 310
rabic 2 oc. Most r opular ocalood consumption per capita in continuition	011219310
Table 3-1. Alternatives for management unit species	Ch 3 Pg 5
Table 3-2. Fish Species Caught in West Coast HMS Fisheries	
Table 2.2. Demographic and productivity comparisons of highly migratory MIC and coloated	
Table 3-3. Demographic and productivity comparisons of highly migratory MUS and selected	_
prohibited species	_
prohibited species	Ch 3 Pg 14
prohibited species	Ch 3 Pg 14
prohibited species	Ch 3 Pg 14
prohibited species	Ch 3 Pg 14 . Ch 3 Pg 30
prohibited species Table 3-4. Summary of population status of management unit species (see text under species descriptions for details) Table 3-5. Stockwide and regional (Calif., Ore., Wash.) catches (in K mt) for management unit species, with respect to MSY and sustainability and regional harvest guidelines	Ch 3 Pg 14 Ch 3 Pg 30 Ch 3 Pg 32
prohibited species	Ch 3 Pg 14 Ch 3 Pg 30 Ch 3 Pg 32
prohibited species	Ch 3 Pg 14 Ch 3 Pg 30 Ch 3 Pg 32
prohibited species Table 3-4. Summary of population status of management unit species (see text under species descriptions for details) Table 3-5. Stockwide and regional (Calif., Ore., Wash.) catches (in K mt) for management unit species, with respect to MSY and sustainability and regional harvest guidelines	Ch 3 Pg 14 Ch 3 Pg 30 Ch 3 Pg 32 Ch 3 Pg 33
prohibited species Table 3-4. Summary of population status of management unit species (see text under species descriptions for details) Table 3-5. Stockwide and regional (Calif., Ore., Wash.) catches (in K mt) for management unit species, with respect to MSY and sustainability and regional harvest guidelines Table 3-6. Formal HMS stock assessment protocols and status overview Table 4-1. Adverse non-fishing activities, impacts and conservation/enhancement measures for HMS EFH	Ch 3 Pg 14 Ch 3 Pg 30 Ch 3 Pg 32 Ch 3 Pg 33
prohibited species Table 3-4. Summary of population status of management unit species (see text under species descriptions for details) Table 3-5. Stockwide and regional (Calif., Ore., Wash.) catches (in K mt) for management unit species, with respect to MSY and sustainability and regional harvest guidelines Table 3-6. Formal HMS stock assessment protocols and status overview Table 4-1. Adverse non-fishing activities, impacts and conservation/enhancement measures for HMS EFH Table 5-1. NMFS California/Oregon Drift Gillnet Observer Program Observed Catch -	Ch 3 Pg 14 Ch 3 Pg 30 Ch 3 Pg 32 Ch 3 Pg 33 Ch 4 Pg 44
prohibited species Table 3-4. Summary of population status of management unit species (see text under species descriptions for details)	Ch 3 Pg 14 Ch 3 Pg 30 Ch 3 Pg 32 Ch 3 Pg 33 Ch 4 Pg 44
prohibited species Table 3-4. Summary of population status of management unit species (see text under species descriptions for details)	Ch 3 Pg 14 Ch 3 Pg 30 Ch 3 Pg 32 Ch 3 Pg 33 Ch 4 Pg 44 Ch 5 Pg 4
prohibited species	Ch 3 Pg 14 Ch 3 Pg 30 Ch 3 Pg 32 Ch 3 Pg 33 Ch 4 Pg 44 Ch 5 Pg 4
prohibited species Table 3-4. Summary of population status of management unit species (see text under species descriptions for details)	Ch 3 Pg 14 Ch 3 Pg 30 Ch 3 Pg 32 Ch 3 Pg 33 Ch 4 Pg 44 Ch 5 Pg 4 Ch 5 Pg 5
prohibited species Table 3-4. Summary of population status of management unit species (see text under species descriptions for details) Table 3-5. Stockwide and regional (Calif., Ore., Wash.) catches (in K mt) for management unit species, with respect to MSY and sustainability and regional harvest guidelines Table 3-6. Formal HMS stock assessment protocols and status overview Table 4-1. Adverse non-fishing activities, impacts and conservation/enhancement measures for HMS EFH Table 5-1. NMFS California/Oregon Drift Gillnet Observer Program Observed Catch - 1990/1991 Fishing season May 1, 1990, through January 31, 1991 Table 5-2. NMFS California/Oregon Drift Gillnet Observer Program Observed Catch - 1991/1992 Fishing season May 1, 1991, through January 31, 1992 Table 5-3. NMFS California/Oregon Drift Gillnet Observer Program Observed Catch - 1992/1993 Fishing season May 1, 1992, through January 31, 1993	Ch 3 Pg 14 Ch 3 Pg 30 Ch 3 Pg 32 Ch 3 Pg 33 Ch 4 Pg 44 Ch 5 Pg 4 Ch 5 Pg 5
Table 3-4. Summary of population status of management unit species (see text under species descriptions for details)	Ch 3 Pg 14 Ch 3 Pg 30 Ch 3 Pg 32 Ch 3 Pg 33 Ch 4 Pg 44 Ch 5 Pg 4 Ch 5 Pg 5 Ch 5 Pg 6
Table 3-4. Summary of population status of management unit species (see text under species descriptions for details) Table 3-5. Stockwide and regional (Calif., Ore., Wash.) catches (in K mt) for management unit species, with respect to MSY and sustainability and regional harvest guidelines Table 3-6. Formal HMS stock assessment protocols and status overview Table 4-1. Adverse non-fishing activities, impacts and conservation/enhancement measures for HMS EFH Table 5-1. NMFS California/Oregon Drift Gillnet Observer Program Observed Catch - 1990/1991 Fishing season May 1, 1990, through January 31, 1991 Table 5-2. NMFS California/Oregon Drift Gillnet Observer Program Observed Catch - 1991/1992 Fishing season May 1, 1991, through January 31, 1992 Table 5-3. NMFS California/Oregon Drift Gillnet Observer Program Observed Catch - 1992/1993 Fishing season May 1, 1992, through January 31, 1993 Table 5-4. NMFS California/Oregon Drift Gillnet Observer Program Observed Catch - 1993/1994 Fishing season May 1, 1993, through January 31, 1994	Ch 3 Pg 14 Ch 3 Pg 30 Ch 3 Pg 32 Ch 3 Pg 33 Ch 4 Pg 44 Ch 5 Pg 4 Ch 5 Pg 5 Ch 5 Pg 6
Table 3-4. Summary of population status of management unit species (see text under species descriptions for details) Table 3-5. Stockwide and regional (Calif., Ore., Wash.) catches (in K mt) for management unit species, with respect to MSY and sustainability and regional harvest guidelines Table 3-6. Formal HMS stock assessment protocols and status overview Table 4-1. Adverse non-fishing activities, impacts and conservation/enhancement measures for HMS EFH Table 5-1. NMFS California/Oregon Drift Gillnet Observer Program Observed Catch - 1990/1991 Fishing season May 1, 1990, through January 31, 1991 Table 5-2. NMFS California/Oregon Drift Gillnet Observer Program Observed Catch - 1991/1992 Fishing season May 1, 1991, through January 31, 1992 Table 5-3. NMFS California/Oregon Drift Gillnet Observer Program Observed Catch - 1992/1993 Fishing season May 1, 1992, through January 31, 1993 Table 5-4. NMFS California/Oregon Drift Gillnet Observer Program Observed Catch - 1993/1994 Fishing season May 1, 1993, through January 31, 1994 Table 5-5. NMFS California/Oregon Drift Gillnet Observer Program Observed Catch - 1993/1995 Fishing season May 1, 1994, through January 31, 1995	Ch 3 Pg 14 Ch 3 Pg 30 Ch 3 Pg 32 Ch 3 Pg 33 Ch 4 Pg 44 Ch 5 Pg 4 Ch 5 Pg 5 Ch 5 Pg 6 Ch 5 Pg 7
Table 3-4. Summary of population status of management unit species (see text under species descriptions for details) Table 3-5. Stockwide and regional (Calif., Ore., Wash.) catches (in K mt) for management unit species, with respect to MSY and sustainability and regional harvest guidelines Table 3-6. Formal HMS stock assessment protocols and status overview Table 4-1. Adverse non-fishing activities, impacts and conservation/enhancement measures for HMS EFH Table 5-1. NMFS California/Oregon Drift Gillnet Observer Program Observed Catch - 1990/1991 Fishing season May 1, 1990, through January 31, 1991 Table 5-2. NMFS California/Oregon Drift Gillnet Observer Program Observed Catch - 1991/1992 Fishing season May 1, 1991, through January 31, 1992 Table 5-3. NMFS California/Oregon Drift Gillnet Observer Program Observed Catch - 1992/1993 Fishing season May 1, 1992, through January 31, 1993 Table 5-4. NMFS California/Oregon Drift Gillnet Observer Program Observed Catch - 1993/1994 Fishing season May 1, 1993, through January 31, 1994 Table 5-5. NMFS California/Oregon Drift Gillnet Observer Program Observed Catch - 1994/1995 Fishing season May 1, 1994, through January 31, 1995 Table 5-6. NMFS California/Oregon Drift Gillnet Observer Program Observed Catch - 1994/1995 Fishing season May 1, 1994, through January 31, 1995	Ch 3 Pg 14 Ch 3 Pg 30 Ch 3 Pg 32 Ch 3 Pg 33 Ch 4 Pg 44 Ch 5 Pg 4 Ch 5 Pg 5 Ch 5 Pg 6 Ch 5 Pg 7 Ch 5 Pg 8
Table 3-4. Summary of population status of management unit species (see text under species descriptions for details). Table 3-5. Stockwide and regional (Calif., Ore., Wash.) catches (in K mt) for management unit species, with respect to MSY and sustainability and regional harvest guidelines. Table 3-6. Formal HMS stock assessment protocols and status overview	Ch 3 Pg 14 Ch 3 Pg 30 Ch 3 Pg 32 Ch 3 Pg 33 Ch 4 Pg 44 Ch 5 Pg 4 Ch 5 Pg 5 Ch 5 Pg 6 Ch 5 Pg 7 Ch 5 Pg 8
Table 3-4. Summary of population status of management unit species (see text under species descriptions for details). Table 3-5. Stockwide and regional (Calif., Ore., Wash.) catches (in K mt) for management unit species, with respect to MSY and sustainability and regional harvest guidelines. Table 3-6. Formal HMS stock assessment protocols and status overview	Ch 3 Pg 14 Ch 3 Pg 30 Ch 3 Pg 32 Ch 3 Pg 33 Ch 4 Pg 44 Ch 5 Pg 4 Ch 5 Pg 5 Ch 5 Pg 6 Ch 5 Pg 7 Ch 5 Pg 8 Ch 5 Pg 9
Table 3-4. Summary of population status of management unit species (see text under species descriptions for details). Table 3-5. Stockwide and regional (Calif., Ore., Wash.) catches (in K mt) for management unit species, with respect to MSY and sustainability and regional harvest guidelines. Table 3-6. Formal HMS stock assessment protocols and status overview. Table 4-1. Adverse non-fishing activities, impacts and conservation/enhancement measures for HMS EFH. Table 5-1. NMFS California/Oregon Drift Gillnet Observer Program Observed Catch - 1990/1991 Fishing season May 1, 1990, through January 31, 1991. Table 5-2. NMFS California/Oregon Drift Gillnet Observer Program Observed Catch - 1991/1992 Fishing season May 1, 1991, through January 31, 1992. Table 5-3. NMFS California/Oregon Drift Gillnet Observer Program Observed Catch - 1992/1993 Fishing season May 1, 1992, through January 31, 1993. Table 5-4. NMFS California/Oregon Drift Gillnet Observer Program Observed Catch - 1993/1994 Fishing season May 1, 1993, through January 31, 1994. Table 5-5. NMFS California/Oregon Drift Gillnet Observer Program Observed Catch - 1994/1995 Fishing season May 1, 1994, through January 31, 1995. Table 5-6. NMFS California/Oregon Drift Gillnet Observer Program Observed Catch - 1995/1996 Fishing season May 1, 1994, through January 31, 1995. Table 5-7. NMFS California/Oregon Drift Gillnet Observer Program Observed Catch - 1995/1996 Fishing season May 1, 1995, through January 31, 1996. Table 5-7. NMFS California/Oregon Drift Gillnet Observer Program Observed Catch - 1995/1996 Fishing season May 1, 1996, through January 31, 1997	Ch 3 Pg 14 Ch 3 Pg 30 Ch 3 Pg 32 Ch 3 Pg 33 Ch 4 Pg 44 Ch 5 Pg 4 Ch 5 Pg 5 Ch 5 Pg 6 Ch 5 Pg 7 Ch 5 Pg 8 Ch 5 Pg 9
Table 3-4. Summary of population status of management unit species (see text under species descriptions for details). Table 3-5. Stockwide and regional (Calif., Ore., Wash.) catches (in K mt) for management unit species, with respect to MSY and sustainability and regional harvest guidelines. Table 3-6. Formal HMS stock assessment protocols and status overview	Ch 3 Pg 14 Ch 3 Pg 30 Ch 3 Pg 32 Ch 3 Pg 33 Ch 4 Pg 44 Ch 5 Pg 4 Ch 5 Pg 5 Ch 5 Pg 6 Ch 5 Pg 7 Ch 5 Pg 8 Ch 5 Pg 9 Ch 5 Pg 10

Table 5-9. NMFS California/Oregon Drift Gillnet Observer Program Observed Catch -	
	Ch 5 Pg 12
Table 5-10. NMFS California/Oregon Drift Gillnet Observer Program Observed Catch -	
	Ch 5 Pg 13
Table 5-11. NMFS California/Oregon Drift Gillnet Observer Program Observed Catch -	_
	Ch 5 Pg 14
Table 5-12. NMFS California/Oregon Drift Gillnet Observer Program Observed Catch -	
	Ch 5 Pg 15
Table 5-13. Average dead discards per set from the DGN fishery - Pre and Post take reduction	
	Ch 5 Pg 16
Table 5-14. Western Pacific Longline Logbook Summary From January 1995 Through	
December 1999 (3,662 Sets and 2,892,759 Hooks)	Ch 5 Pg18
Table 5-15. Hawaiian Based Longline Logbook Data for Catches East and West of 150° West	
	Ch 5 Pg 19
	Ch 5 Pg 20
Table 5-16b. Observed catch in the U.S. West coast pelagic longline fishery October 2001	
	Ch 5 Pg 21
Table 5-17. Estimated 1997 Discards and Bycatch From Observed Trips (All Nations) in the	
Purse Seine Fishery in the EPO - Tuna discards in short tons, bycatch species by	
individuals landed (Source, IATTC 2000b Annual Report, Tables 11a-11c)	Ch 5 Pg 23
Table 5-18. Estimated 1998 Discards and Bycatch From Observed Trips (All Nations) in the	
Purse Seine Fishery in the EPO - Tuna discards in short tons, bycatch species by	
individuals landed (Source, IATTC 2000b Annual Report, Tables 11a-11c)	Ch 5 Pg 24
Table 5-19. Estimated 1999 Discards and Bycatch From Observed Trips (All Nations) in the	-
Purse Seine Fishery in the EPO - Tuna discards in short tons, bycatch species by	
	Ch 5 Pg 25
Table 5-20. Estimated 2000 Discards and Bycatch From Observed Trips (All Nations) in the	J
Purse Seine Fishery in the EPO - Tuna discards in short tons, bycatch species by	
	Ch 5 Pg 26
Table 5-21. Estimated 2001 Discards and Bycatch From Observed Trips (All Nations) in the	Ü
Purse Seine Fishery in the EPO - Tuna discards in short tons, bycatch species by	
	Ch 5 Pg 27
Table 5-22. Estimated Total Number of Fish Landed and Released (with percent standard erro	
by the West Coast Party/Charter Fleet Using Data From the Marine	,
	Ch 5 Pg 29
Table 5-23. Estimated Total Number of Fish Landed and Released (with percent standard error	
by the private boat Fleet Using Data From the Marine Recreational Fisheries	,
Statistics Survey 1993-2001	Ch 5 Pa 30
Table 5-24. Summary of potential bycatch reduction measures by gear type and whether the	3 - 1
option is practicable at this time	Ch 5 Pa 46
	-
Table 6-1. Estimates of expected entanglement and mortality of listed species in the DGN	
	Ch 6 Pg 10
Table 6-2. Estimated California Gillnet Cetacean and Pinniped Mortality Summary	G
· · · · · · · · · · · · · · · · · · ·	Ch 6 Pg 15
Table 6-3. Estimated California Gillnet Small Cetacean Mortality Summary 1990	G. G. G. G
	Ch 6 Pg 16
Table 6-4. Estimated California Total Drift Gillnet Sea Turtle Mortality Summary 1990	o o . g . o
	Ch 6 Pg 17
Through 2000 based on Mili o observed bala	On orgin
Table 8-1(a-i). Comparison of alternative actions	Ch 8 Pg 37
	Ch 8 Pg 53
Table 6 El 7 Melliatros diffiliated	5.1. 5 1 g 00
Table 9-1. DGN estimated harvest in number of fish resulting from the proposed area	
	Ch 9 Pg 114
Table 9-2. DGN ex-vessel gross revenue and pounds based on fishing area recorded on	o i g i i i
and the second s	

landing receipts ¹ for the time period between August 15 th and November 15 th , 1997-2000, in ocean waters north of the line extending from	
Point Sur (36°18.5'N) to the point 34°27'N latitude, 123°35'W longitude	Ch 9 Pg 114
January 1 through January 31, 1997-2000, in ocean waters south of Point Conception east of 120°W Longitude ¹	Ch 9 Pg 114
Table 9-4. DGN estimated harvest in number of fish resulting from closing the area north of Point Conception to 45° N latitude, as discussed in DGN Alternative 5 analysis	-
Table 9-5. DGN ex-vessel gross revenue based on fishing area recorded on landing receipts for the period between August 15 through October 31, 1997-2000,	-
in ocean waters north of Point Conception ¹	-
east of 120°W longitude¹	Ch 9 Pg 115
for bias	Ch 9 Pg 116
are not treated for bias	Ch 9 Pg 116
Data are not treated for bias	Ch 9 Pg 117
analysis before extrapolation.)	Ch 9 Pg 117
and pers. comm., J. O"Brien, CDFG, 7/30/01	Ch 9 Pg 118
California Bight 1994-2000*	Ch 9 Pg 118
indicates statistical significant W-E difference in rates, with p ≤ 0.05), Fisher exact test	Ch 9 Pg 119
1 separately, when most of fishing occurs. Asterisk* indicates statistical significant W-E difference in rates, with p ≤ 0.05), Fisher exact test	Ch 9 Pg 119